#### **MOBILITY SOLUTIONS, INFRASTRUCTURE & SUSTAINABILITY COMMITTEE**

DALLAS CITY COUNCIL COMMITTEE AGENDA

RECEIVED

2018 APR 19 AM II: 55

CITY SECRETARY DALLAS, TEXAS MONDAY, APRIL 23, 2018
CITY HALL
COUNCIL BRIEFING ROOM, 6ES
1500 MARILLA STREET
DALLAS, TEXAS 75201
2:00 P.M.-4:00 P.M.

Chair, Councilmember Lee M. Kleinman
Vice Chair, Councilmember Rickey D. Callahan
Councilmember Sandy Greyson
Councilmember Adam Medrano
Councilmember Casey Thomas, II
Councilmember Tennell Atkins

#### Call to Order

Approval of April 9, 2018 Minutes

#### **BRIEFINGS**

City of Dallas Corps Projects Updates:
 Dam Safety - Lewisville Dam Safety Modification
 Levee Safety - Modified Dallas Floodway Project

Nathan J. Snorteland, Director United States Army Corps of Engineers (USACE) Risk Management Center

3. Upcoming Code Amendments

David Cossum, Director
Department of Sustainable Development and
Construction

#### **BRIEFING MEMOS AND REPORTS**

- Update on S.M. Wright Project Briefing Memo
- Upcoming Agenda Item No. 31: Amendments to Chapter 5, "Aircraft and Airports" of the Dallas City Code Briefing Memo
- 6. Agenda Item No. 17 Wynnewood Drainage Briefing Memo
- 7. Interagency Transportation Report (Information Only)
- 8. UPCOMING AGENDA ITEMS

#### April 25, 2018

A. Agenda Item #6: Authorize (1) a professional services contract with HNTB Corporation for design, planning, engineering and construction document services for the Runway 13R/31L Reconstruction Project at Dallas Love Field; and (2) an increase in appropriations in an amount not to exceed \$5,096,677 in the Aviation Near Term Passenger

- Facility Charge Fund Not to exceed \$5,096,677 Financing: Aviation Near Term Passenger Facility Charge Funds (AVI)
- B. Agenda Item #7: Authorize (1) Supplemental Agreement No. 6 to the professional services contract with Garver, LLC for design, planning, engineering and construction document services for the Love Field Pavement Rehabilitation and Reconstruction Project, Taxiway Bravo Rehabilitation Project Phases III and IV at Dallas Love Field; and (2) an increase in appropriations in an amount not to exceed \$2,755,500 in the Aviation Near Term Passenger Facility Charge Fund Not to exceed \$2,755,500, from \$5,218,504 to \$7,974,004 Financing: Aviation Near Term Passenger Facility Charge Funds (AVI)
- Agenda Item #8: Authorize a professional engineering services contract with Urban Engineers Group, Inc. to provide design services for the Coombs Creek Trail Extension Project – Not to exceed \$553,160 - Financing: 2006 Bond Funds (PBW)
- D. Agenda Item #9: Authorize a contract for the reconstruction of street paving, storm drainage, water and wastewater main improvements for Bonnie View Road from Overton Road to Springview Avenue and Fordham Road from Bonnie View Road to Illinois Avenue Texas Standard Construction, Ltd., lowest responsible bidder of nine Not to exceed \$3,196,268 Financing: General Obligation Commercial Paper Funds (\$800,000), 2012 Bond Funds (\$1,283,286), 2006 Bond Funds (\$443,716), Water Utilities Capital Improvement Funds (\$668,552) and Water Utilities Capital Construction Funds (\$714) (PBW)
- E. Agenda Item #10: Authorize (1) street paving, drainage, water and wastewater main improvements for Gardenview Drive from Alto Garden Drive to Loma Garden Avenue; provide for partial payment of construction costs by assessment of abutting property owners; an estimate of the cost of the improvements to be prepared as required by law; and (2) a benefit assessment hearing to be held on June 13, 2018, to receive comments Financing: No cost consideration to the City (see Fiscal Information for potential future costs) (PBW)
- F. Agenda Item #11: Authorize an increase to the twenty-four month contract with Ragle Inc. for sidewalk and barrier-free ramp installation paving services contract No. 2 for the sidewalk replacement and barrier-free ramp program to extend the term of the contract for an additional twelve months Not to exceed \$798,850, from \$3,198,230 to \$3,997,080 Financing: 2017-18 Community Development Block Grant Funds (\$547,586) and 2017 Bond Funds (\$251,264) (PBW)
- G. Agenda Item #12: Authorize acquisition from Teachers Insurance and Annuity Association of America, of a wastewater easement of approximately 5,637 square feet of land located near the intersection of Dallas North Tollway and Lyndon B. Johnson Freeway for the installation of a 24-inch wastewater interceptor designed under the Easement east of Inwood Road from south of Harvest Hill Road to Interstate Highway 635 (LBJ Freeway) Project Not to exceed \$50,000 (\$47,915, plus closing costs and title expenses not to exceed \$2,085) Financing: Water Utilities Capital Improvement Funds (SDC)
- H. Agenda Item #13: An ordinance granting renewal of a revocable license to Milan Ventures, Inc., for the use of approximately 820 square feet of land to maintain an existing subsurface grease trap under a portion of Weldon Howell Parkway right-of-way located near its intersection with Preston Road Revenue: \$4,428 annually, plus the \$20 ordinance publication fee (SDC)
- I. Agenda Item #14: Authorize (1) settlement in lieu of proceeding further with condemnation in the condemnation suit styled City of Dallas v. DP Ross 3808 LLC, a Texas Limited Liability Company, et al., pending in County Court at Law No. 1, Cause No. CC-15-03331-A, for acquisition from DP Ross 3808 LLC, et al., of a subsurface easement under approximately 18,412 square feet of land located on Ross Avenue at its intersection with Washington Avenue for the Mill Creek/Peaks Branch/State-Thomas Drainage Relief Tunnel Project, in the amount of \$179,517; and (2) the deposit of the additional amount of \$111,393 (being the difference between the settlement amount of \$179,517 and the previously deposited commissioners award amount of \$68,124) Not to exceed \$114,393 (\$111,393 being the additional amount, plus closing costs and title expenses not to exceed \$3,000) Financing: 2006 Bond Funds (TWM)
- J. Agenda Item #16: Authorize the conveyance of a utility easement and right-of-way containing a total of approximately 16,071 square feet of land to Oncor Electric Delivery Company LLC for the installation, use, and maintenance of electric facilities across City-owned land located on Irving Boulevard near its intersection with Crampton Street Financing: No cost consideration to the City (TWM)
- K. Agenda Item #17: Authorize an agreement with Brixmor Property Group, Inc. for the donation of revised design plans for construction of the Wynnewood Drainage Improvements Project (Project No. TWM17VD032 - Zang-Illinois) on the 2017 Bond Program (the "Project") - Financing: No cost consideration to the City (TWM)
- L. Agenda Item #31: An ordinance amending Chapter 5, "Aircraft and Airports," of the Dallas City Code by adding Sections 5-31.1 and 5-64; (1) adding landing fees at Dallas Love Field for general aviation aircraft; (2) adding definitions; (3) providing for a customer facility charge ("CFC"); (4) providing for the administration and use of the CFC; (5) providing a penalty not to exceed \$500; (6) providing a saving clause; (7) providing a severability clause; and (8) providing effective and expiration dates Financing: No cost consideration to the City (AVI)

Adjourn

Lee M. Kleinman, Chair

Lee M. Kleinman

Mobility Solutions, Infrastructure and Sustainability Committee

#### **EXECUTIVE SESSION NOTICE**

A closed executive session may be held if the discussion of any of the above agenda items concerns one of the following:

- seeking the advice of its attorney about pending or contemplated litigation, settlement offers, or any matter in which the duty of the attorney to the City Council under the Texas Disciplinary Rules of Professional Conduct of the State Bar of Texas clearly conflicts with the Texas Open Meetings Act. [Tex. Govt. Code §551.071]
- deliberating the purchase, exchange, lease, or value of real property if deliberation in an open meeting would have a detrimental effect on the position of the city in negotiations with a third person. [Tex. Govt. Code §551.072]
- deliberating a negotiated contract for a prospective gift or donation to the city if deliberation in an open meeting would have a detrimental effect on the position of the city in negotiations with a third person. [Tex. Govt. Code §551.073]
- 4. deliberating the appointment, employment, evaluation, reassignment, duties, discipline, or dismissal of a public officer or employee; or to hear a complaint or charge against an officer or employee unless the officer or employee who is the subject of the deliberation or hearing requests a public hearing. [Tex. Govt. Code §551.074]
- deliberating the deployment, or specific occasions for implementation, of security personnel or devices. [Tex. Govt. Code §551.076]
- discussing or deliberating commercial or financial information that the city has received from a business prospect
  that the city seeks to have locate, stay or expand in or near the city and with which the city is conducting
  economic development negotiations; or deliberating the offer of a financial or other incentive to a business
  prospect. [Tex Govt. Code §551.087]
- deliberating security assessments or deployments relating to information resources technology, network security information, or the deployment or specific occasions for implementations of security personnel, critical infrastructure, or security devices. [Tex. Govt. Code §551.089]

#### HANDGUN PROHIBITION NOTICE FOR MEETING OF GOVERNMENTAL ENTITIES

"Pursuant to Section 30.06, Penal Code (trespass by license holder with a concealed handgun), a person licensed under Subchapter H, Chapter 411, Government Code (handgun licensing law), may not enter this property with a concealed handgun."

"De acuerdo con la sección 30.06 del código penal (ingreso sin autorización de un titular de una licencia con una pistola oculta), una persona con licencia según el subcapítulo h, capítulo 411, código del gobierno (ley sobre licencias para portar pistolas), no puede ingresar a esta propiedad con una pistola oculta."

"Pursuant to Section 30.07, Penal Code (trespass by license holder with an openly carried handgun), a person licensed under Subchapter H, Chapter 411, Government Code (handgun licensing law), may not enter this property with a handgun that is carried openly."

"De acuerdo con la sección 30.07 del código penal (ingreso sin autorización de un titular de una licencia con una pistola a la vista), una persona con licencia según el subcapítulo h, capítulo 411, código del gobierno (ley sobre licencias para portar pistolas), no puede ingresar a esta propiedad con una pistola a la vista."

# Mobility Solutions, Infrastructure & Sustainability Committee Meeting Record

The Mobility Solutions, Infrastructure & Sustainability Committee meetings are recorded. Agenda materials are available online at <a href="https://www.dallascityhall.com">www.dallascityhall.com</a>. Recordings may be reviewed/copied by contacting the Mobility Solutions, Infrastructure & Sustainability Committee Coordinator at 214-671-9465.

Meeting Date: April 9, 2018 Convened: 2:02 p.m. Adjourned: 3:45 p.m.

<u>Committee Members Present:</u> <u>Committee Members Absent:</u>

Lee M. Kleinman, Chair

Rickey D. Callahan, Vice Chair

Tennell Atkins
Sandy Greyson
Other Council Members Present:

Adam Medrano B. Adam McGough Casey Thomas, II Philip T. Kingston

Presenters:

Majed Al-Ghafry, Assistant City Manager Michael Rogers, Director, Department of Transportation Jared White, Manager, Department of Transportation Gary Thomas, President and Executive Director, DART

City Staff Present:

Chris Turner-Noteware, Public Works

Rick Galceran, Public Works

Mark Duebner, Aviation

Tanya Brooks, Transportation

Richard Wagner, Dallas Water Utilities

David Cossum, Sustainable Development

Terry Lowery, Dallas Water Utilities Auro Majumdar, Transportation

Sarah Standifer, Trinity Watershed Management
Neva Dean, Sustainable Development & Construction

Kanesia Williams, City Attorney's Office
Laura Morrison, City Attorney's Office

Casey Burgess, City Attorney's Office Donna Moorman, Sustainable Development

**AGENDA** 

Call to Order (2:02 p.m.)

1. Approval of the March 26, 2018 Meeting Minutes

Presenter(s): Lee M. Kleinman, Chair

Action Taken/Committee Recommendation(s): A motion was made to approve the minutes for the March 26,

2018 Mobility Solutions, Infrastructure & Sustainability Committee meeting.

Motion made by: Tennell Atkins
Item passed unanimously: X
Item failed unanimously:

Motion seconded by: Sandy Greyson
Item passed on a divided vote:
Item failed on a divided vote:

2. Upcoming Agenda Items

Presenter(s): Lee M. Kleinman, Chair

Action Taken/Committee Recommendation(s): A motion was made to move all agenda items forward to the full City Council for consideration. Councilmember Greyson had concerns about several upcoming agenda items and opposed the motion.

Motion made by: Tennell Atkins Item passed unanimously: Item failed unanimously:

Motion seconded by: Adam Medrano Item passed on a divided vote: X Item failed on a divided vote:

#### 3. Dockless Vehicle Ordinance Discussion

**Presenter(s):** Michael Rogers, Director, Department of Transportation and Jared White, Manager, Department of Transportation

Action Taken/Committee Recommendation(s): Two motions were made during this discussion. The first motion was to bring the Dockless Vehicle Ordinance with proposed regulations to the full City Council for briefing on May 16 and for a vote on May 23.

Motion made by: Tennell Atkins Item passed unanimously: X Item failed unanimously: Motion seconded by: Sandy Greyson Item passed on a divided vote: Item failed on a divided vote:

The second motion was to defer taking action on the ordinance to repeal Section 28-41.1, "Restrictions on the Use of Motor Assisted Scooters, Pocket Bikes, and Minimotorbikes" of the Dallas City Code, which was slated for the April 25 Council Agenda. This item will be briefed to the full City Council on May 16 and action will be taken on May 23. Councilmember Kleinman opposed this motion.

Motion made by: Tennell Atkins Item passed unanimously: Item failed unanimously:

Motion seconded by: Sandy Greyson Item passed on a divided vote: X Item failed on a divided vote:

#### 4. City of Dallas Service Resolution: A DART Update

**Presenter(s):** Gary Thomas, President, Executive Director, Dallas Area Rapid Transit (DART) **Action Taken/Committee Recommendation(s):** Information only.

Adjourn (3:45 p.m.)

APPROVED BY:

ATTESTED BY:

Lee M. Kleinman, Chair Mobility Solutions, Infrastructure, & Sustainability Committee Kate Bower, Coordinator Mobility Solutions, Infrastructure, & Sustainability Committee

#### **Memorandum**



DATE April 20, 2018

The Honorable Members of the Mobility Solutions, Infrastructure and Sustainability Committee

#### SUBJECT City of Dallas Corps Projects Updates

On Monday, April 23, 2018, you will be briefed on the City's ongoing responsibilities and partnership with the United States Army Corps of Engineers (USACE) with respect to the Lewisville Dam and the Dallas Floodway System. Nathan J. Snorteland, Director of the USACE Risk Management Center, will be presenting information and available to address any questions you may have regarding this important infrastructure for Dallas.

Jo M. (Jody) Puckett

Assistant City Manager (Interim)

c: Honorable Mayor and Members of the City Council
T.C. Broadnax, City Manager
Larry Casto, City Attorney
Craig D. Kinton, City Auditor
Bilierae Johnson, City Secretary
Daniel F. Solis, Administrative Judge
Kimberly Bizor Tolbert, Chief of Staff to the City Manager
Majed A. Al-Ghafry, Assistant City Manager

Jon Fortune, Assistant City Manager
Joey Zapata, Assistant City Manager
M. Elizabeth Reich, Chief Financial Officer
Nadia Chandler Hardy, Chief of Community Services
Raquel Favela, Chief of Economic Development & Neighborhood Services
Theresa O'Donnell, Chief of Resilience
Directors and Assistant Directors

# CITY OF DALLAS CORPS PROJECTS UPDATES

**DAM SAFETY - LEWISVILLE DAM SAFETY MODIFICATION** 

LEVEE SAFETY - MODIFIED DALLAS FLOODWAY PROJECT

Prepared by Fort Worth District

For Dallas Council Committee – Mobility Solutions, Infrastructure & Sustainability (MSIS)

23 April 2018

"The views, opinions and findings contained in this report are those of the authors(s) and should not be construed as an official Department of the Army position, policy or decision, unless so designated by other official documentation."





## **PURPOSE**

- Provide an overview City and Corps Partnership
  - Lewisville Dam and Dallas Floodway Levees
- Trinity River Basin System Overview
- Lewisville Dam Safety Modification Work Plan
- Dallas Floodway Levee Work Plan
- Next Steps





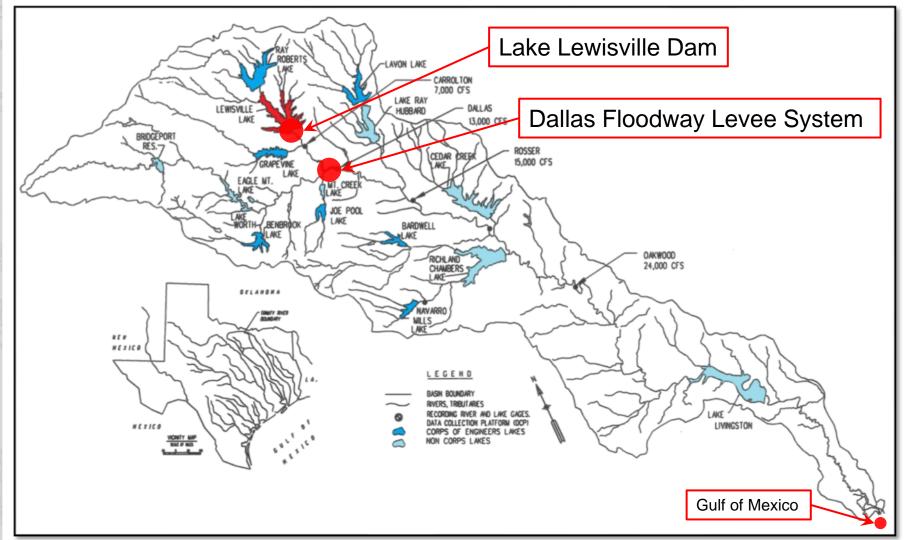
# CITY AND CORPS PARTNERSHIPS

- Lake Lewisville Dam
  - USACE owned and operated
  - City of Dallas contracts w/ Corps for water storage
    - City cost shares in O&M
  - Subject to Corps Dam Safety Program oversight
- Dallas Floodway Levee System -
  - City of Dallas owned and operated
    - Corps cost shares new construction
  - Subject to Levee Safety Program oversight



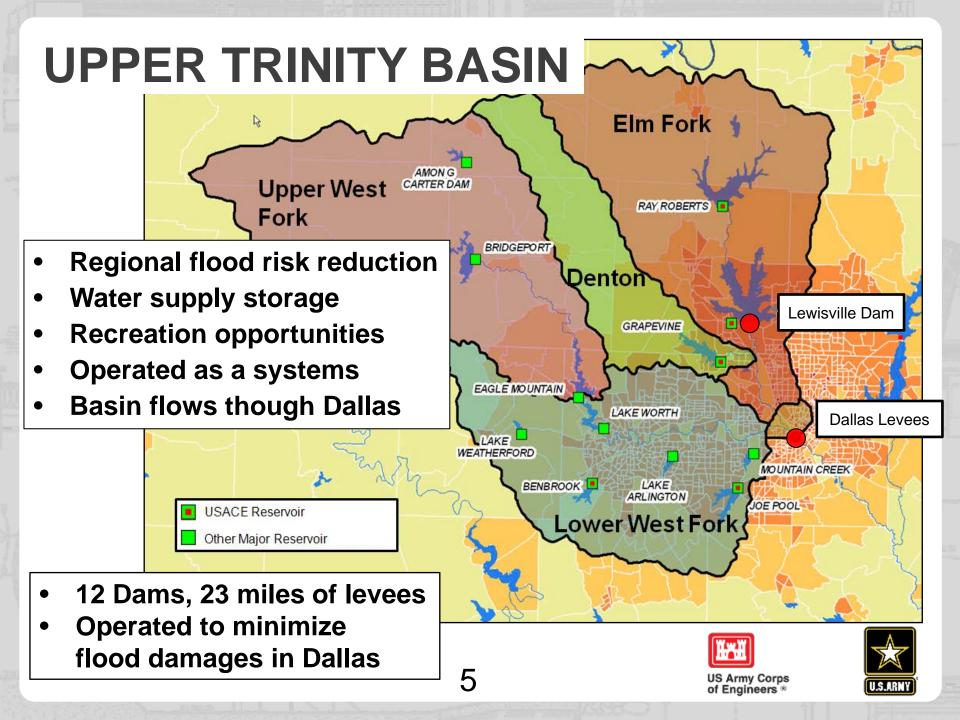


# TRINITY RIVER BASIN DRAINAGE









## **CORPS DAM & LEVEE SAFETY OVERVIEW**

Dam and Levee Safety Program Components



- Inspection
- Risk Assessment
- Risk Communication
- Risk Reduction
- Risk Management





#### WHY THIS IS IMPORTANT TO USACE...

## The Dam and Levee Safety Programs -

- ➤ Informs the prioritization of the USACE dam and levee safety portfolios.
- Results affect the urgency of activities related to flood risk management of the system.
- Builds a foundation for shared responsibility for continued development and implementation of flood risk management solutions for the system.





#### WHY THIS IS IMPORTANT TO THE CITY...

## The Dam and Levee Safety Programs -

- > Helps inform future investment decisions.
- ➤ Highlights critical operation and maintenance, monitoring, emergency management, and training activities needed.
- Can use the information to support subsequent permit applications.
- > Helps communicate flood risk to the community.





# LEWISVILLE DAM – DAM SAFETY

Lewisville Dam Safety Modification





# LEWISVILLE DAM OVERVIEW



# DAM SAFETY WORK PLAN

- Approved Plan June 2017 est. cost \$150M
- Addresses all Potential Failure Modes (PFM)
- 3 construction contracts executed 2019-2026
  - > 2019 contract:
    - Primarily earthwork
    - Addresses seepage and embankment stability
  - > 2021 contract:
    - Primarily concrete work
    - Addresses spillway stability
  - > 2025 contract:
    - Restores prior uses
    - Focus is borrow areas
  - Estimated Construction Completion (Fall/Winter 2026)







# DAM SAFETY WORK PLAN CONT.

- Coordinating with Dallas Water Utilities and City of Denton on annual budget requests and annual expenditures
  - Part of annual water supply bill or can exercise the major rehabilitation option that allows for amortization over 25 years
  - Total expected reimbursement by City of Dallas is estimated to be \$40M with peaks in the 2021 to 2023 period of approximately \$9.0M





# DALLAS FLOODWAY – LEVEE SAFETY

Modified Dallas Floodway Project (MDFP)





# DALLAS FLOODWAY OVERVIEW







### CHARACTERISTICS OF THE DALLAS FLOODWAY

- > Among the best maintained levee systems in the nation.
- ➤ The levee sponsor has been very diligent addressing deficiencies as they are identified.
- ➤ The levee system protects an area with high population and a lot of infrastructure.
- ➤ The Dallas Floodway levee system has a high likelihood of conveying large flood events.
- ➤ It will always have a high degree of attention within USACE.





### DALLAS RISK ASSESSMENT BACKGROUND

Dallas Floodway Initial Risk Assessment completed by Corps and the City of Dallas in 2012.

In 2016 Corps briefed City Council Committee on updating risk assessment based on changed conditions

- East Bank West Bank Interceptor
- Cutoff walls
- Lower east levee floodwall scour protection
- 3 New pump stations and control gates





#### DALLAS RISK ASSESSMENT FINDINGS

## **Updated Findings:**

- East Levee: Risks have <u>decreased</u> since the 2012 Risk Assessment.
  - City actions led to this reduction
    - Interceptor Tunnel and Cut-Off Walls
- West Levee: Risks are the <u>same</u> as 2012.

## **Primary Risk Drivers:**

- East Levee: Embankment Overtopping & Floodwall Overtopping
- West Levee: Embankment Overtopping & Foundation Backward Erosion & Piping





## DALLAS RISK ASSESSMENT RECOMMENDATIONS

- Implement levee raises and slope flattening
- Continue to update Emergency Action Plan yearly
- Develop and implement a plan for instrumentation monitoring
- Continue to update any O&M Manuals and Databases
- ➤ Re-evaluate risk characterization as conditions change.

<u>USACE and City of Dallas will collaborate on all risk assessment actions.</u>

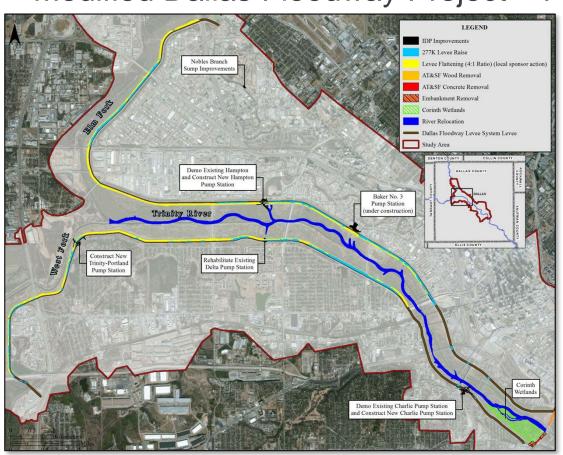




# DALLAS FLOODWAY WORK PLAN

#### Path Forward:

Modified Dallas Floodway Project – FRM Elements (Phase 1)



- 277K cfs levee raise and Bridge modifications - \$12M
- 4:1 Interior side
   slopes \$38M





# DALLAS FLOODWAY WORK PLAN CONT.

### Path Forward:

- Advanced Funds Agreement Non-Federal Funding
  - City funds in advance of Federal appropriations
  - Allows for potential of credit and/or reimbursement of non-Federal share
  - Requires Assistant Secretary of the Army approval and Congressional notification






# DAM AND LEVEE SAFETY NEXT STEPS

- ➤ Continue Corps Partnerships Dam and Levees
- Execute Dam Safety and Levee Safety Work Plans
- Engage in risk communication and education







**QUESTIONS?** 





#### **Memorandum**



DATE April 20, 2018

Honorable Members of the Mobility Solutions, Infrastructure and Sustainability Committee

**SUBJECT Upcoming Code Amendments** 

On Monday, April 23, 2018, you will be briefed on proposed amendments to the Dallas Development Code. The proposed amendments include:

- Ceremonial Street Names
- Article XIII Form District Amendments
- Minor Miscellaneous Amendments for Chapters 51 and 51A.

The City Plan Commission has recommended approval of the proposed amendments. The briefing material is attached for your review.

Please feel free to contact David Cossum or myself if you have any questions or need additional information.

Majed A. Al-Ghafry Assistant City Manager

Honorable Mayor and Members of City Council
T.C. Broadnax, City Manager
Larry Casto, City Attorney
Craig D. Kinton, City Auditor
Bilierae Johnson, City Secretary
Daniel F. Solis, Administrative Judge
Kimberly Bizor Tolbert, Chief of Staff to the City Manager
Jo M. (Jody) Puckett, Assistant City Manager (Interim)

Jon Fortune, Assistant City Manager
Joey Zapata, Assistant City Manager
M. Elizabeth Reich, Chief Financial Officer
Nadia Chandler Hardy, Chief of Community Services
Raquel Favela, Chief of Economic Development & Neighborhood Services
Theresa O'Donnell, Chief of Resilience
Directors and Assistant Directors

# **Upcoming Code Amendments**

Mobility Solutions, Infrastructure & Sustainability Committee
April 23, 2018

David Cossum, Director Sustainable Development and Construction



City of Dallas

## **Presentation Overview**

- Purpose
- Ceremonial Street Naming
- Article XIII Form District
- Cleanup amendments in Chapters 51 and 51A
- Next steps



# **Purpose**

- Brief the Committee on proposed amendments to the Dallas Development Code
  - Ceremonial Street Naming
  - Article XIII Form Districts
  - Cleanup amendments in Chapters 51 and 51A
- Seek Committee approval to forward to City Council for consideration of amendments



# **Ceremonial Street Naming**



# Ceremonial Street Naming – Background

- City Council has requested an alternative process to a full street name change in order to honor an individual.
- Some cities have established an honorary street name process to recognize individuals without a formal street name change that impacts property addresses.

City of Dallas

# Ceremonial Street Naming – Background

- On December 14, 2017, Subdivision Review Committee (SRC) approved a proposal for ceremonial street naming.
- On February 1, 2018, City Plan Commission (CPC) recommended approval of the proposal.



City of Dallas

## Ceremonial Street Naming – Proposal Criteria

- Prospective honorees:
  - 10 years of significant contributions to the City of Dallas,
  - Deceased for at least two years prior to consideration
- City Council, by a three-fourths vote of its members, may waive any of the above requirements.





## Ceremonial Street Naming – Proposal General Provisions

- No street or portion of a street may have more than one ceremonial street name.
- Ceremonial street name cannot contain a product name or be for commercial purpose.
- Ceremonial street names will sunset 10 years after the effective date.
- Ceremonial street name topper shall have "Honorary" at the top.



# Ceremonial Street Naming – Proposal Application

- Ceremonial street name may be initiated by:
  - Application of 51% of abutting property owners.
  - A council member with concurrence by two other council members.
- Application must include:
  - Application fee, if owner initiated.
  - A statement and supporting documents meeting the ceremonial street naming criteria.
  - A map of the street proposed for ceremonial street naming.



## Ceremonial Street Naming – Proposal Process

- Notice 15 days prior to the City Council public hearing:
  - Newspaper notice
  - Notice mailed to the abutting property owners
  - Notification signs
- City Council may approve or deny the application based on the testimony presented
- Favorable vote of three-fourths of all members of the city council is required to approve if:
  - A written protest against the ceremonial street naming has been signed by the owners of 20 percent or more of all lots abutting the street



# Ceremonial Street Naming – Proposal Implementation and Maintenance

- Transportation Department will fabricate and install the sign toppers.
- Transportation Department is not responsible for replacing the ceremonial street name topper due to vandalism, theft, normal wear and tear.
- Transportation Department may remove any ceremonial street naming sign topper that has become unsightly without replacing it.



# Ceremonial Street Naming – Proposal Funding

- Property owner initiated request:
  - Cost (application fee and sign cost) is paid by the property owner.
- City initiated, will require funding.
  - Options:
    - City Council Office budget identified with request; or
    - Provide funding in Transportation Department's annual budget to cover the cost of the signs.



# **Ceremonial Street Naming Example Sign Topper**

#### Note:

- White background
- Blue lettering and graphics



# Mary Kay Ash

24"

13



#### **Article XIII - Form Districts**

#### **Article XIII – Background**

- February 25, 2009: City Council approved the creation of Article XIII "Form Districts"
- August 12, 2015: City Council approved revisions to Article XIII "Form Districts" for non-conforming structures, artificial lots, planting zones, blocks, and pedestrian passage
- September 25, 2017: The MSIS Committee was briefed on the need for minor revisions to Article XIII to account for unique uses and development scenarios. The committee directed staff to develop proposed amendments.



#### **Article XIII – Background (cont.)**

- Proposed amendments were divided into two rounds:
- First round (current)
  - Ensure consistency
  - Provide flexibility to address common issues
  - Provide clarification on certain requirements
- Second round (future)
  - Examination and larger discussion of:
    - Uses
    - Parking requirements
    - Parking setbacks in certain development types
    - Primary Street Designation





#### **Article XIII – Background (cont.)**

- The Zoning Ordinance Advisory Committee (ZOAC) considered this round of proposed amendments at two public meetings on October 19, 2017 and November 9, 2017
- November 9, 2017: ZOAC recommended approval of the first round of proposed amendments
- January 18, 2018: The City Plan Commission (CPC) recommended approval of the first round of proposed amendments



17



### Article XIII – Proposal Summary (First Round)

- Ensure consistency between text and pictures
  - 1. Stoops and Front Porches (slide #28)
- Provide flexibility to address common issues
  - 2. Front Setback Area Administrative Waiver (slide #29)
  - 3. Story Height (slide #30)
  - 4. Relief from Required Street Frontage (slide #31)
- Provide clarification on requirements
  - 5. Parking Reductions Access to Transit (slide #32)
  - 6. Structured Parking (slide #33)
  - 7. Clarification of Single Family Districts (slide #34)
  - 8. Planting Zone (slide #35)
  - 9. Off-Street Loading (slide #36)
  - 10. SUP for Self-Service Storage Use (slide #37)



# Cleanup Amendments to Chapters 51 and 51A

### Cleanup Amendments – Background

- During review of plans and permits, staff has identified several needed amendments to the Dallas Development Code.
- On October 5, 2017; November 30, 2017; December 14, 2017; and February 15, 2018 the Zoning Ordinance Advisory Committee (ZOAC) considered these requests and recommended approval.
- On November 9, 2017 and April 5, 2018, City Plan Commission (CPC) considered these requests and recommended approval.





#### **Cleanup Amendments – Proposal Summary**

- Handicapped parking regulations (slide #39)
   Defer to federal and state standards
- 2) Board of adjustment rule (slide #40) Set 5 years for the time that a new request on the same site has to go to the same panel
- 3) Duplicate applications (slide #41)

  Remove requirements for duplicate applications currently required for special parking and signs
- 4) Amend director of parks and recreation to building official (slide #42)

Certain requirements such as landscape and street amenities currently require the director of parks and recreation to approve

21



#### **Cleanup Amendments – Proposal Summary**

- 5) Light poles in front and side setbacks (slide #43)
  Allow light poles less than 20 ft in height in setbacks
- 6) Air conditioning units (slide #44)

  Remove requirements for separation between units, forward noise requirements to noise regulations
- 7) Generators (slide #45)Treat as accessory structures relative to setbacks
- 8) Setbacks in Planned Development Districts (slide #46) remove redundant references
- 5) Handicapped Ramps (slide #47,48)
  Allow handicap ramps to encroach into required setbacks in single family districts

City of Dallas

22

#### **Cleanup Amendments – Proposal Summary**

- 10) Pedestrian skybridges (slide #49)
  Allow support structures in front yard setbacks and in right-of-way (subject to license procedures and SUP)
- 11) Remote parking for places of worship (slide #50) Relocate remote and shared parking for churches from use regulations to special parking regulations similar to like provisions

### **Next Steps**

 Staff recommends committee approval to advance these amendments for City Council consideration.

### **Upcoming Code Amendments**

Mobility Solutions, Infrastructure & Sustainability Committee
April 23, 2018

David Cossum, Director Sustainable Development and Construction



City of Dallas


### **Addendum**

### **Article XIII – Form Districts**



#### **Article XIII – 1. Stoops and Front Porches**

- Issue: Pictures and text are inconsistent
- Proposal: Amend pictures for consistency with text and allow stoops and front porch building elements on apartment development types for additional design flexibility





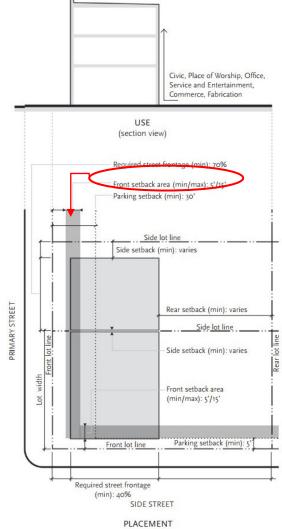
28



croach into the public right-of-way without a license for the use of that right-of-way.

### Article XIII - 2. Administrative Waiver - Front Setback Area

- **Issue:** Need to allow flexibility to deviate from the front setback requirements if development cannot feasibly occur due to utilities or street easements
- **Proposal:** An administrative waiver may be granted by the director if a hardship exists that does not conflict with the stated purpose of Article XIII and will be compatible with surrounding land uses



(plan view)

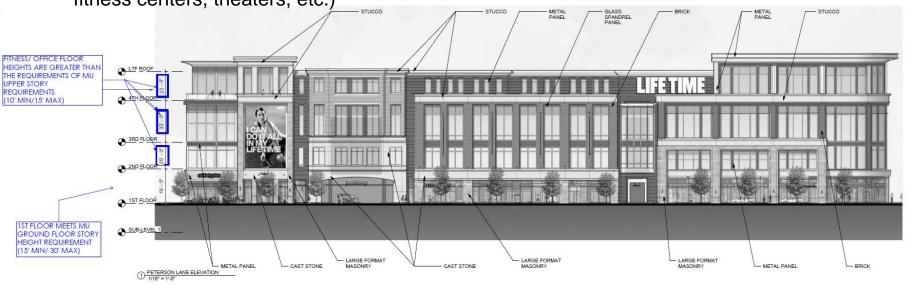
29



#### Article XIII – 3. Story Height

- Current: Interior measurement (finished floor to finished floor)
- **Issue:** Need flexibility to account for unique uses and emphasize form in terms of facade appearance and the pedestrian public realm
- Proposal: Exterior measurement (horizontal facade articulation break)

 Story height to be measured as an exterior measurement to simulate individual stories on the exterior and allow flexibility for uses that do not follow standard floor spacing (multi-level fitness centers, theaters, etc.)

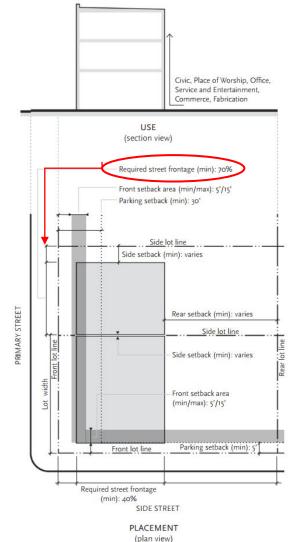




30

## Article XIII – 4. Relief from Required Street Frontage

- Current: STREET FRONTAGE means a portion of a building that must be located within the required setback area, expressed as a percentage of lot width
- Issue: Need flexibility to deviate from the required street frontage regulations
- Proposal: Exceptions and variations to the required street frontage may be approved at a CPC public hearing with public notice procedure







### **Article XIII – 5. Parking Reductions – Access to Transit**

- Issue: Clarify whether a trolley on a fixed rail system is considered a "Rail Transit Station" or a "Bus or Trolley Transit" stop.
- Proposal: A stop on a fixed rail system is considered a rail transit station whether heavy rail, light rail, or fixed rail trolley



#### Article XIII – 6. Structured Parking

- Current: TRANSPARENCY means the total area of window and door opening filled with glass, expressed as a percentage of the total facade area by story
- Issue: Transparency requirement applies to all development types, including "structured parking"
- Proposal: Add language that structured parking transparency is not required to be filled with glass



#### **Article XIII – 7. Clarification of "Single Family** Districts"

- **Issue:** Does not account for D(A), TH(1-3)(A), CH or RTN when referring to a "single family district" in Article XIII
- **Proposal:** A "single family district" means a "residential district other than multifamily" for the purposes of the parking setback, side setback, and rear setback in each applicable development type

PARKING SETB	ACK	
From primary st	reet (min ft) 30	)
From side street	(min ft) 5	
From service str	eet (min ft) 5	
Abutting single (	family district (min ft) 10	)
Abutting multifa alley (min ft)	mily or nonresidential district or 5	
SIDE SETBACK		
Abutting single-	amily district (min ft) 15	
Abuttiry multifa (min/t)	mily or nonresidential district o or	5
Aboutting alley (n		
REAR SETBACK		
	<del>family district</del> (min ft) 15	
Abacting multifa (min ft)	mily or nonresidential district 5	
Abutting alley (n	nin ft) 5	
Abutting service	street (min ft)	)
residential districts other than		
multifamily		34



#### Article XIII – 8. Planting Zone

- Issue: Need clarification for planting location of small trees used to meet street tree requirement when allowed to be planted in the door yard setback due to utility conflicts
- Proposal: Amend the minimum distance from a building facade that small trees may be located when planted within the dooryard setback from 10 feet to five feet



#### **Article XIII – 9. Off-Street Loading**

- Issue: Current regulations do not require off-street loading be provided for any use and do not designate where it can be located, if provided.
- Proposal: Off-street loading, if provided, must be located behind the parking setback.



## Article XIII – 10. SUP for Self-Service Storage Use

- ZOAC and CPC recommend addressing "self-service storage uses" in this round of amendments.
  - Current: Self-service storage use is permitted in the upper stories of the Mixed Use Shopfront district and in all stories of the General Commercial district
    - CH. 51A mini-warehouse use allowed by right in all Commercial/Industrial districts and all Central Area districts
    - CH. 51A mini-warehouse use allowed by SUP only in CR, RR, all Mixed Use districts, and all Multiple Commercial districts
  - Proposal: Self-service storage use is permitted by SUP only in the upper stories of the Mixed Use Shopfront development type and in all stories of the General Commercial development type





### **Cleanup Amendments**



## Cleanup Amendments 1) Handicapped Parking

#### • Current:

 Certain use regulations contain specific regulations governing handicapped parking.

#### Issue:

 Current use regulation language has potential to conflict with state and federal law.

#### • Proposal:

- Remove all references to handicapped parking in specific uses.
- Call-forward references to handicapped parking in Chapter 51.
- Allow existing Section 51A-4.305, which states that "handicapped parking must be provided and maintained in compliance with all federal and state laws and regulations" to regulate handicapped parking.



## Cleanup Amendments 2) Board of Adjustment Rule

#### • Current:

- The board of adjustment has three panels, each with 5 members
- Code states that "only one panel may hear, handle, or render a decision in a particular case."

#### Issue:

 No time limit on this rule, so if a previous owner had a similar case years ago, that case must be assigned to the same panel.

#### • Proposal:

 Provide that after five years, a case may be heard according to the normal rules of case assignment.

40



## Cleanup Amendments 3) Duplicate Applications

- Current: Code requires duplicates of four types of development-related applications.
- **Issue**: These duplicates are unnecessary because current procedures require only one application.
- Proposal: Remove requirement for duplicates for special parking and for sign permits in special provision sign districts.





## Cleanup Amendments 4) Amend *Dir. of Parks* to *Building Official*

- Current: Code designates certain staff members to make recommendations or rulings.
- Issue: In several cases, the code calls out the director of parks and recreation as the arbiter of a process when the building official is better suited to make that decision.
- Proposal: Align code with current department duties.





# Cleanup Amendments 5) Light Poles in front and side setbacks

- Current: Code prohibits light poles in required front or side yards in all districts, and the city requires a license for private pedestrian lighting in the right-ofway.
- Issue: This conflict may become a disincentive to providing adequate lighting near sidewalks.
- **Proposal**: Allow light poles 20 feet or less in height to be installed in the required front and side yards.





# **Cleanup Amendments 6) Air Conditioning Units**

## Current Code and Issue:

- Code allows air conditioning units in side yards while controlling location and noise levels, but the section refers to an outdated method to regulate noise levels and requires minimum separation of 10 feet between units.
- Noise regulation standards provide an exception for air conditioning units because their noise level is controlled in the side yard regulations.

# • Proposal:

- Remove outdated noise level language in the side yard regulations
- Remove exception for air conditioning units in the noise regulations, ensuring that air conditioner noise is still regulated by code.
- Remove unnecessary language requiring 10 feet of separation between units.



44

# Cleanup Amendments 7) Generators

# Current Code and Issue:

- No current regulation regarding location of electrical generators.
- Building Inspection staff treat electrical generators as accessory structures in residential districts.

# • Proposal:

 Codify the practice of treating electrical generators as accessory structures and ensure that the generators, if installed, are placed to the rear of the lot.





# **Cleanup Amendments**8) Setbacks in Planned Developments

## • Current:

 Code includes redundant paragraphs stating that yard regulations in planned development districts are controlled by the planned development district regulations.

# • Proposal:

Remove redundant paragraphs



# **Cleanup Amendments 9) Handicapped Ramps**

## • Current:

- People with mobility issues often need a ramp to provide access to their home. However, ramps are considered structures, and structures are not allowed in required yards.
- Property owners may seek relief from the board of adjustment, but this creates an extra step and delay.

# ZOAC and CPC Action:

- On February 15, 2018 ZOAC recommended approval of language related to handicapped ramps in yards and requested staff to add a limit of 10 days for initial City review.
- On April 5, 2018, CPC recommended approval.

47



# Cleanup Amendments 9) Handicapped Ramps (cont.)

# • Proposal:

- In all districts, allow ramps to be placed in the required front, side, or rear setbacks of existing homes under the applicable accessibility standard as determined by the building official.
- However, staff recommends against adding additional language that differs from state law regarding the timing of building permit reviews.





# Cleanup Amendments 10) Pedestrian Skybridges

## Current

- Allowed by SUP in most base zoning districts but prohibited in required yards.
- Supports are not allowed in the right-of-way (ROW).
- Relief from mandatory design provisions requires a special exception from Board of Adjustment (BDA).

## Issue:

- Setbacks begin at ground level and go to infinity, effectively prohibiting skybridges in districts with required yards.
- Some skybridges need support mid-way between buildings
- BDA process inserts additional delay and expense

## Proposal:

- Allow skybridges to be placed in required yards
- Remove the prohibition of supports in the ROW. Continue to require ROW license, adherence to sidewalk standards, and normal SUP review process
- For relief from design provisions, replace BDA special exception with request for waiver from Council as part of SUP process.



# Cleanup Amendments 11) Remote Parking for places of worship

# • Current:

- Regulations for remote and shared parking for church uses are listed in the use regulations
- Regulations for remote and shared parking for all other uses are located in Section 51A - 4.324(d)

# • Proposal:

• Remove the remote and shared parking regulations from the church use regulations and have Section 51A.4.324(d) control as it does for other uses.





### Memorandum



DATE April 20, 2018

The Honorable Members of the Mobility Solutions, Infrastructure and Sustainability Committee: Lee M. Kleinman (Chair), Rickey D. Callahan (Vice-Chair), Sandy Greyson, Adam Medrano, Casey Thomas, II and Tennell Atkins

## SUBJECT S.M. Wright Project Update

The City of Dallas has been working with the Texas Department of Transportation (TxDOT) towards the completion of the S.M. Wright transportation improvement project since the 1990s. The project includes improvements to the S. M. Wright Freeway (SH 310/US 175), C. F. Hawn Freeway (US 175) and IH 45 as a part of a two-phased project, with goals of improving traffic safety by removing the current connection from C. F. Hawn Freeway ("Dead-Man's Curve"), improving mobility and transportation efficiency, and enhancing community connectivity and aesthetics. In April 2012, The City of Dallas and the North Central Texas Council of Governments entered into an agreement to establish a funding partnership for real estate acquisitions associated with Phase I of the S. M. Wright Project. In addition, the City entered into an agreement with TxDOT in 2014 for the City's right of way obligations associated with Phase I of the S. M. Wright Project.

Due to safety issues and recent accidents at the Dead-Man's Curve, TxDOT expedited implementation not only of Phase I but also of Phase II and Phase IIB of the S. M. Wright Project to convert the existing S. M. Wright Freeway from C. F. Hawn Freeway to IH 45 into a low speed, signalized, pedestrian-friendly boulevard. Phase 1, under construction, includes direct freeway-to-freeway ramps connecting westbound C.F. Hawn Freeway to northbound IH 45, and southbound IH 45 to eastbound C.F. Hawn Freeway. Phase I project carries a construction cost of \$103.9 million and is scheduled to be complete in December 2019. Attached are copies of the project map and recent photos of the current construction.

Through numerous neighborhood and public meetings held during project development, Phases II and IIB of the project are now under design. The project design is anticipated to be complete in March 2019, with construction extending from 2019 to 2022. The construction cost of Phases II and IIB is estimated at \$81.0 million. Construction of Phases I, II, and IIB is provided for by federal and state funds. To ensure local standards and control over the completed S. M. Wright Freeway between C. F. Hawn and IH 45 through the neighborhood, the City desires to assume responsibility for operations and maintenance of the completed roadway.

On May 9, 2018, the City is seeking authorization to request TxDOT to remove the S. M. Wright Freeway between CF Hawn and IH 45 from the state highway system, and for the City to assume operations and maintenance responsibilities of the completed roadway.

#### S.M. Wright Project Update

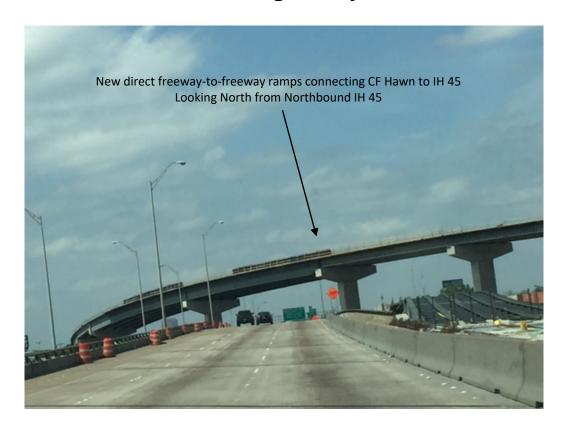
Please contact me if you have any questions or concerns.

Majed Al-Ghafry, P.E. Assistant City Manager

c: Honorable Mayor and Members of the City Council T.C. Broadnax, City Manager Larry Casto, City Attorney Craig D. Kinton, City Auditor Bilierae Johnson, City Secretary Daniel F. Solis, Administrative Judge Kimberly Bizor Tolbert, Chief of Staff to the City Manager Jo M. (Jody) Puckett, Assistant City Manager (Interim)

Jon Fortune, Assistant City Manager
Joey Zapata, Assistant City Manager
M. Elizabeth Reich, Chief Financial Officer
Nadia Chandler Hardy, Chief of Community Services
Raquel Favela, Chief of Economic Development & Neighborhood Services
Theresa O'Donnell, Chief of Resilience
Directors and Assistant Directors

# S. M. Wright Project





**Retaining Wall Aesthetics** 

# S. M. Wright Project



### Memorandum



DATE April 17, 2018

CITY OF DALLAS

The Honorable Members of the Mobility Solutions, Infrastructure and Sustainability

Committee: Lee M. Kleinman (Chair), Rickey D. Callahan (Vice-Chair), Sandy

Greyson, Adam Medrano, Casey Thomas, II and Tennell Atkins

SUBJECT

Upcoming Agenda Item #31: Amendments to Chapter 5, "Aircraft and Airports" of the Dallas City Code

On your April 25, 2018 Council Agenda, there will be items requesting authorization to amend Chapter 5, "Aircraft and Airports", of the Dallas City Code. The amendments pertain to implementing a Customer Facility Charge and a General Aviation Landing Fee at Dallas Love Field.

#### **Ordinance amendments for Customer Facility Charge**

This item was last briefed to the Mobility Solutions, Infrastructure and Sustainability Committee on August 28, 2017. At the committee's direction, the Aviation Department is seeking approval to begin collecting a \$3 per transaction day Customer Facility Charge (CFC). The \$3 per transaction day fee will be collected by rental car companies on behalf of the City from airport customers renting vehicles. The fees collected will be used to complete more analysis to determine the most appropriate locations for a potential Consolidated Rental Car Facility (ConRAC). The potential ConRAC will combine all functional components of rental car operations – vehicle pick up/drop off, car storage, cleaning and fueling - into a single facility. It will aid in reducing roadway traffic through the use of shared shuttle services.

The ordinance amendment expands the definition of rental car companies to capture technologies which includes, but is not limited to, peer to peer and car-sharing businesses that are in direct competition with traditional rental car companies. All rental car companies will be expected to operate from the ConRAC and bear any associated costs. This ordinance is anticipated to go into effect on July 1, 2018. Fees can be used for studies, planning, design and construction costs, traffic impact analysis, site analysis, analysis of the economic viability of the rental car industry, facility management and shuttle operations.

The initial CFC collection rate is set at \$3 per transaction day with a two-year expiration date to complete the analysis of the potential ConRAC sites. Recommendations will be provided to the City Council at the completion of the analysis. At that time, CFC collection may expire with the ordinance or staff may seek Council approval of a new ordinance collecting a CFC at a higher per transaction day rate to aid in funding a ConRAC project.

SUBJECT

Upcoming Agenda Item #31: Amendments to Chapter 5, "Aircraft and Airports" of the Dallas City Code

### Ordinance amendments General Aviation Landing Fee - Dallas Love Field

This item was briefed to the Mobility Solutions, Infrastructure and Sustainability Committee on October 09, 2017. Aviation Department staff completed its review to determine an appropriate General Aviation (GA) Landing Fee at Dallas Love Field.

The General Aviation Fee will be calculated using the rates and charges model on an annual basis in a similar manner that the Signatory Airlines rate is established. Much of the 14 million square feet of pavement at Love Field is over 30 years old with increasing costs to prevent further deterioration and maintain compliance with Federal Aviation Administration regulations. Currently, all airfield costs (operations and maintenance such as rubber removal, pavement painting, sweeping, crack sealing) are disproportionately charged to commercial air carriers through the Landing Fee.

The Landing Fee Rate is calculated by Annual Airfield Requirement (airfield costs less airfield revenues) divided by the Total Landed Weight of all Signatory Airlines. Commercial Air Carriers currently pay a landing fee of \$2.20 per 1,000 lbs. while GA users pay fuel flow fees only. With the increasing air traffic at Dallas Love Field, the operations and maintenance costs are expected to increase. General Aviation users are not paying their fair share for airfield activity.

For the period of July 2016 – September 2017, approximate GA aircraft activity consisted of:

- GA aircraft landings represented 36% of total number of aircraft landings
- GA aircraft landed weight represented 10% of total aircraft landed weight

It has been our experience that most airfield O & M costs are affected by the volume of aircraft operations regardless of aircraft weight. For example, in an emergency, each GA aircraft landing requires the same airport resources (DFR personnel, airport operations staff, etc.) as provided for commercial air carriers. Therefore, an 80/20 formula was selected to place more weight (80%) on the GA aircraft landing ratio and less weight (20%) on the GA aircraft landed weight ratio. 80% of the weighted ratio is based on GA aircraft landings (36% of total aircraft landings) and the remaining 20% based on GA landed weight (10 % of total aircraft landed weight).

- Share of GA aircraft landings (36%) times 80 percent = 28.8 percent
- Share of GA aircraft landed weight (10%) times 20 percent = 2.0 percent

For example, applying the weighted ratio with the 80/20 formula (30.8 percent) to the total FY 2018 budgeted O & M expenses allocated to Airfield costs would result in a GA Landing Fee of \$5.80.

DATE April 17, 2018

SUBJECT

Upcoming Agenda Items: Amendments to Chapter 5, "Aircraft and Airports" of the Dallas City Code

### Weighted Ratio of Airfield O & M Expenses Allocated to General Aviation

	2018 Budget
Total Airfield O & M Expenses	\$20,175,000
Times Percentages allocated to GA	30.8%
O & M Expenses allocated to GA	\$ 6,213,900
Less: Fuel Flowage Fees	(\$ 1,291,000)
Net Requirement	\$ 4,922,900
Required landing fee rate (per 1,000 pound unit)	\$5.80
Note: Analysis completed by Unison Consulting using data provided by Vector Air	rport Systems

Dallas Love Field currently has heavy GA activity compared to most US commercial airports. A landing fee will impact some users at Love Field, however, the city's Dallas Executive Airport does not charge a landing fee and may be an option. This ordinance is anticipated to be effective on July 1, 2018.

Please feel free to contact me if you have any questions or concerns.

Jo M. (Jody) Puckett

Assistant City Manager (Interim)

[Attachment]

c: Honorable Mayor and Members of the City Council
T.C. Broadnax, City Manager
Larry Casto, City Attorney
Craig D. Kinton, City Auditor
Bilierae Johnson, City Secretary
Daniel F. Solis, Administrative Judge
Kimberly Bizor Tolbert, Chief of Staff to the City Manager
Majed A. Al-Ghafry, Assistant City Manager

Jon Fortune, Assistant City Manager
Joey Zapata, Assistant City Manager
M. Elizabeth Reich, Chief Financial Officer
Nadia Chandler Hardy, Chief of Community Services
Raquel Favela, Chief of Economic Development & Neighborhood Services
Theresa O'Donnell, Chief of Resilience
Directors and Assistant Directors

#### **AGENDA ITEM #31**

STRATEGIC Mobility Solutions, Infrastructure, and Sustainability

PRIORITY:

AGENDA DATE: April 25, 2018

COUNCIL DISTRICT(S): 2

**DEPARTMENT:** Department of Aviation

CMO: Jody Puckett, 670-3390

MAPSCO: 34E

#### **SUBJECT**

An ordinance amending Chapter 5, "Aircraft and Airports," of the Dallas City Code by adding Sections 5-31.1 and 5-64; (1) adding landing fees at Dallas Love Field for general aviation aircraft; (2) adding definitions; (3) providing for a customer facility charge ("CFC"); (4) providing for the administration and use of the CFC; (5) providing a penalty not to exceed \$500; (6) providing a saving clause; (7) providing a severability clause; and (8) providing effective and expiration dates — Financing: No cost consideration to the City

### **BACKGROUND**

This item amends Chapter 5, "Aircraft and Airports", by adding a landing fee for general aviation aircraft and imposing a Customer Facility Charge on airport rental car customers at Dallas Love Field.

Much of the 14 million square feet of pavement at Love Field is over 30 years old with increasing costs to prevent further deterioration and maintain compliance with Federal Aviation Administration regulations. Currently, all airfield costs (operations and maintenance such as rubber removal, pavement painting, sweeping, crack sealing) are disproportionately charged to commercial air carriers through the Landing Fee.

The Commercial Landing Fee is calculated by Annual Airfield Requirement (airfield costs less airfield revenues) divided by the Total Landed Weight of all Signatory Airlines. Commercial Air Carriers currently pay a landing fee of \$2.20 per 1,000 lbs. while General Aviation users pay fuel flow fees only. With the increasing air traffic at Dallas Love Field, the operations and maintenance costs are expected to increase.

#### **BACKGROUND** (continued)

The Director of Aviation will determine the General Aviation Landing Fee using an 80/20 formula, with 80% of the fee comprised of Dallas Love Field's operation and maintenance costs attributable to general aviation aircraft landings and 20% of the fee attributable to the general aviation aircraft's landed weight. The fee will vary annually based on the operations and maintenance costs.

Section 5-64 amends the ordinance to begin collecting a (CFC), which is a user fee for those airport customers renting cars at Dallas Love Field.

Since 2014, Dallas Love Field Rental Car operations have been challenged with the lack of operating and vehicle storage space to meet demands; an increase in roadway congestion as a result of rental car companies using individually branded shuttle buses along with the pickup and return of rental cars along Herb Kelleher Way.

A potential solution for these challenges is the construction of a Consolidated Rental Car Facility (ConRAC). A ConRAC facility combines all rental car operations into a single facility. Preliminary data gathered from the on-airport rental car companies indicates that an approximately one million square foot facility and 25 acres of land is needed. Based on this information, five locations in close proximity to the airport have been identified.

Funds collected from the customer facility charge would allow the Department of Aviation to complete the necessary land and traffic studies for these five locations to determine the most appropriate site for a ConRAC, as well as, analyze future needs of the rental car industry at airports. The initial CFC to be collected during the study period is proposed at \$3.00 per transaction day. Once a site has been determined at the end of the study period, the \$3.00 per transaction day fee may be adjusted. This ordinance is set to expire after 24 months at which time a request to extend and/or increase the CFC will be submitted should the completed analysis find doing so warranted.

## PRIOR ACTION/REVIEW (COUNCIL, BOARDS, COMMISSIONS)

The Economic Development Committee was briefed on Rental Car Operations on May 2, 2016.

The Mobility Solutions, Infrastructure and Sustainability Committee was briefed on Customer Facility Charge on August 28, 2017.

The Mobility Solutions, Infrastructure and Sustainability Committee was briefed on General Aviation Landing Fee on October 9, 2017.

The Mobility Solutions, Infrastructure and Sustainability Committee was briefed by memorandum on Chapter 5 Amendments on April 23, 2018.

## **FISCAL INFORMATION**

No cost consideration to the City.

#### ORDINANCE NO.

An ordinance amending Chapter 5, "Aircraft and Airports," of the Dallas City Code by adding Sections 5-31.1 and 5-64; adding landing fees at Dallas Love Field for general aviation aircraft; adding definitions; providing for a customer facility charge ("CFC"); providing for the administration and use of the CFC; providing a penalty not to exceed \$500; providing a saving clause; providing a severability clause; and providing effective and expiration dates.

WHEREAS, Dallas Love Field continues to serve more and more air carrier passengers and as a result, there is increased roadway and terminal congestion at the airport, including from air carrier passengers utilizing rental car services;

WHEREAS, consistent with its statement of policy in Section 5-57 of Chapter 5 of the Dallas City Code, the city seeks to study and implement ideas that will control traffic congestion, protect the public health and safety, preserve the airport infrastructure, and provide beneficial and convenient ground transportation services to air carrier passengers and other users at the airport;

WHEREAS, the customer facility charge will enable the city to study and implement those ideas at the airport; NOW, THEREFORE,

#### BE IT ORDAINED BY THE CITY COUNCIL OF THE CITY OF DALLAS:

SECTION 1. That Article I, "In General," of Chapter 5, "Aircraft and Airports," of the Dallas City Code is amended by adding a new Section 5-31.1, "Landing Fees Charged for General Aviation Aircraft at Dallas Love Field," to read as follows:

# "SEC. 5-31.1 LANDING FEES CHARGED FOR GENERAL AVIATION AIRCRAFT AT DALLAS LOVE FIELD.

- (a) In this chapter, GENERAL AVIATION AIRCRAFT means an aircraft that is not a commercial aircraft, as defined in this chapter, on scheduled or non-scheduled flights.
- (b) Fees in this section must be paid by owners or operators of all general aviation aircraft landing at Dallas Love Field or using Dallas Love Field's facilities for landing aircraft.

- (c) An owner or operator of a general aviation aircraft that has executed an airport use and lease agreement shall pay fees, including landing fees, to the city in accordance with that agreement.
- (d) For each scheduled or non-scheduled landing, an owner or operator of a general aviation aircraft who has not executed an airport use and lease agreement shall pay to the city a fee per 1,000 pounds of certified gross landing weight. The director of aviation shall determine the fee using an 80/20 formula, with 80% of the fee comprised of Dallas Love Field's operation and maintenance costs attributable to general aviation aircraft landings and 20% of the fee attributable to the general aviation aircraft's landed weight. The director of aviation shall, on an annual basis, review the fee and make a recommendation to the city council if the director of aviation determines the fee formula should be amended.
- (e) An owner or operator of a general aviation aircraft shall transmit the fees required by this section to the director of aviation in a timely manner."

SECTION 2. That Article II, "Ground Transportation Services at Love Field Airport," of Chapter 5, "Aircraft and Airports," of the Dallas City Code is amended by adding a new Section 5-64 to read as follows:

#### "SEC. 5-64. CUSTOMER FACILITY CHARGE.

#### (a) Definitions. In this section:

- (1) AIRPORT CUSTOMER means a person who arrives at the airport and who enters into an agreement either (A) directly with an airport rental car company; or (B) with a third party, if that agreement with the third party was facilitated, arranged, or otherwise coordinated by an airport rental car company. A person qualifies as an airport customer regardless of whether the person receives the car at the airport, future ConRAC location, or at an off-airport location.
- (2) AIRPORT RENTAL CAR COMPANY means both an off-airport rental car company and an on-airport rental car company.
- (3) CFC means customer facility charge and is a user fee imposed on a transactional basis. The CFC does not constitute income, revenue, or assets of the airport rental car company, and is, at all times, property of the city.
- (4) COMMON TRANSPORTATION SYSTEM means a shared shuttle system dedicated solely to the transportation of airport customers between the passenger terminals and the ConRAC.
  - (5) ConRAC means a consolidated rental car facility.
  - (6) OFF-AIRPORT RENTAL CAR COMPANY means a person who provides

car rental services, including, but not limited to, peer-to-peer car rental services, and picks up, arranges, coordinates, or is an intermediary for the pick-up of the customer from the airport. An off-airport rental car company does not include an on-airport rental car company.

- (7) ON-AIRPORT RENTAL CAR COMPANY means a person who is a party to a concession contract with city to provide car rental services.
- (8) TRANSACTION DAY means a 24-hour period, or fraction thereof, that is subject to an agreement to which an airport customer is a party.
  - (b) <u>CFC amount</u>. An airport customer shall pay a CFC of \$3.00 per transaction day.
  - (c) Director's power and duties.
- (1) The director is authorized to implement and administer the CFC consistent with the policy of this article.
- (2) The director may deem an airport rental car company that fails to comply with this section in default, and recommend termination to the city council, of any agreement related to car rental services that the airport rental car company has with the city, regardless of whether the agreement incorporates this section.
  - (d) <u>Airport rental car company's duties</u>. The airport rental car company shall:
- (1) charge and collect from each airport customer the total amount of the CFC due under the airport rental car company contract at the time the final number of transaction days are determined and shall list the CFC separately on the invoice, describing it as a "Customer Facility Charge";
- (2) remit the total amount of the CFC along with supporting documentation in a format acceptable to the director by the following deadlines:
- (A) for an off-airport rental car company, the CFC shall be remitted directly to the city monthly, and not later than the 15<sup>th</sup> day of the month following the month in which the CFC was invoiced to the airport customer;
- (B) for an on-airport rental car company, the CFC shall be remitted pursuant to the terms of its concession contract with the city; and
- (3) maintain adequate records that account for the CFC charged to its customers and collected for the city, in accordance with generally accepted accounting principles, and make the records available to the city upon request of the director.
- (e) <u>Use of CFC</u>. The city may use the CFC to pay costs associated with studying, planning, designing, managing projects, and purchasing and improving property related to the development of a ConRAC and other rental car facilities for airport rental car companies. The

CFC may also be used to analyze the operational, physical, and financial feasibility of developing the ConRAC and other rental car facilities for airport rental car companies as well as for leasing property, construction costs, and common use transportation systems.

(f) <u>Expiration</u>. This section expires on July 1, 2020."

SECTION 3. That, unless specifically provided otherwise by this ordinance or by state law, a person violating a provision of this ordinance is, upon conviction, punishable by a fine not to exceed \$500.

SECTION 4. That Chapter 5 of the Dallas City Code shall remain in full force and effect, save and except as amended by this ordinance.

SECTION 5. That the terms and provisions of this ordinance are severable and are governed by Section 1-4 of Chapter 1 of the Dallas City Code, as amended.

SECTION 6. That any act done or right vested or accrued, or any proceeding, suit, or prosecution had or commenced in any action before the amendment or repeal of any ordinance, or part thereof, shall not be affected or impaired by amendment or repeal of any ordinance, or part thereof, and shall be treated as still remaining in full force and effect for all intents and purposes as if the amended or repealed ordinance, or part thereof, had remained in force.

SECTION 7. That this ordinance shall take effect on July 1, 2018, and it is accordingly so ordained.

APPROVED AS TO FORM:
LARRY E. CASTO, City Attorney
By
Assistant City Attorney
Passad

### Memorandum



DATE April 18, 2018

The Honorable Members of the Mobility Solutions, Infrastructure and Sustainability

Committee: Lee M. Kleinman (Chair), Rickey D. Callahan (Vice-Chair), Sandy

Greyson, Adam Medrano, Casey Thomas, II and Tennell Atkins

#### **SUBJECT Agenda Item #17 Wynnewood Drainage**

On Wednesday, April 25, 2018, City Council will be presented with agenda item no.17 which will authorize an agreement with Brixmor Property Group, Inc. for the donation of revised design plans for construction of the Wynnewood Drainage Improvements Project (Project No. TWM17VD032 – Zang-Illinois) on the 2017 Bond Program (the "Project").

The Project was originally on the 2006 Bond Program, and involves upsizing the drainage infrastructure from Wynnewood Drive to the South Branch Cedar Creek Tributary No. 1, just east of Llewelynn Avenue, to convey local neighborhood drainage through the adjacent Wynnewood Village shopping center. The project includes about 2,200 linear feet of 8 feet by 8 feet reinforced concrete box storm drainage pipes, along with the creek outfall structure, and associated appurtenances. The project was designed and ready for bid for construction as a part of the 2006 Bond Program; however, the City was unable to attain the easement(s) necessary to support construction in a way that encourages development in the area. Construction funds were reallocated to address other storm drainage activities and the project was delayed while area development activities by others were in various planning phases.

As area plans became more solidified, the Project was reviewed by various developments to ensure that conflicts could be avoided and funding for the construction was included in the 2017 Capital Bond Program. Following the approval of the 2017 Bond Program vote, staff was approached about the schedule for these construction improvements by Brixmor Property Group, Inc. who owns Wynnewood Village Shopping Center. After review of the City's design plans, along with Brixmor's development plans, it was discovered that the plans conflict with Brixmor's proposed site development plans.

In an effort to provide a solution that is mutually beneficial to the City's implementation of its necessary storm drainage improvements and Brixmor's development, Brixmor, at its sole cost and expense, has requested the City accept donated project design plans to the City, along with necessary easements through its property in return for the City's prioritization of the construction of the Project. The donated plans update the original design to reflect the current site development plans and will provide for more timely and cost-efficient construction of the Project. The plans have been reviewed by all appropriate staff in the Sustainable Development and Trinity Watershed Management Departments and have been found to meet all applicable design and engineering criteria, rules, and regulations necessary to provide and accommodate neighborhood drainage

DATE April 18, 2018

SUBJECT Agenda Item #17 Wynnewood Drainage

Please feel free to contact me or Sarah Standifer, Director of Trinity Watershed Management if you have any questions or concerns.

Jo M. (Jody) Puckett Assistant City Manager (Interim)

Honorable Mayor and Members of the City Council

 T.C. Broadnax, City Manager
 Larry Casto, City Attorney
 Craig D. Kinton, City Auditor
 Bilierae Johnson, City Secretary
 Daniel F. Solis, Administrative Judge
 Kimberly Bizor Tolbert, Chief of Staff to the City Manager
 Majed A. Al-Ghafry, Assistant City Manager

Jon Fortune, Assistant City Manager Joey Zapata, Assistant City Manager M. Elizabeth Reich, Chief Financial Officer Nadia Chandler Hardy, Chief of Community Services Raquel Favela, Chief of Economic Development & Neighborhood Services Theresa O'Donnell, Chief of Resilience Directors and Assistant Directors

#### **AGENDA ITEM #17**

STRATEGIC Economic and Neighborhood Vitality

PRIORITY:

AGENDA DATE: April 25, 2018

COUNCIL DISTRICT(S): 1

**DEPARTMENT:** Department of Trinity Watershed Management

Office of Economic Development

CMO: Jody Puckett, 670-3390

Raquel Favela, 670-3309

MAPSCO: 54 Q

\_\_\_\_\_

#### **SUBJECT**

Authorize an agreement with Brixmor Property Group, Inc. for the donation of revised design plans for construction of the Wynnewood Drainage Improvements Project (Project No. TWM17VD032 - Zang-Illinois) on the 2017 Bond Program (the "Project") - Financing: No cost consideration to the City

#### **BACKGROUND**

The Project was originally on the 2006 Bond Program and involves upsizing the drainage infrastructure from Wynnewood Drive to the South Branch Cedar Creek Tributary No. 1, just east of Llewelynn Avenue, to convey local neighborhood drainage through the adjacent Wynnewood Village Shopping Center. The Project includes about 2,200 lineal feet of 8 feet by 8 feet reinforced concrete box storm drainage pipes, along with the creek outfall structure, and associated appurtenances. The Project was designed and ready for bid for construction as a part of the 2006 Bond Program; however, the City was unable to attain the easement(s) necessary to support construction. In 2015, the Project was cancelled and the funds were re-allocated towards other critical bond program drainage projects.

The construction funding was subsequently included in the 2017 Capital Bond Program, with \$1.727 million dollars within the Storm Drainage Proposition, and the remaining \$2.273 million dollars from the Economic Development Proposition, supporting an estimated project construction cost of \$4.0 million dollars. The construction budget will be finalized and bond funding from the two propositions will be proposed for allocation in a future City Council agenda item, upon completion of the construction procurement for the construction contract.

#### **BACKGROUND** (continued)

Brixmor Property Group, Inc. is the property owner and developer of the Wynnewood Village Shopping Center. After review of the existing design plans for the Project, it was discovered that the plans conflict with Brixmor's proposed site development plans. In an effort to provide a solution that is mutually beneficial to the City's implementation of its 2017 Capital Bond Program and Brixmor's development, Brixmor, at its sole cost and expense, has offered to donate revised Project design plans to the City, along with necessary easements through its property in return for the City's prioritization of the construction of the Project.. The plans update the original design to reflect the current site development plans and will provide for more timely and cost-efficient construction of the Project. The plans have been reviewed by all appropriate staff in the Sustainable Development and Trinity Watershed Management Departments and have been found to meet all applicable design and engineering criteria, rules, and regulations necessary to provide and accommodate neighborhood drainage. This project is necessary to upgrade existing City storm drainage infrastructure that serves an approximate 243 acre neighborhood immediately upstream of the 65 acre Wynnewood property near Zang and Illinois.

#### **ESTIMATED SCHEDULE OF PROJECT**

Began Design April 2017
Completed Design March 2018
Begin Construction May 2018

Complete Construction September 2018

#### PRIOR ACTION/REVIEW (COUNCIL, BOARDS, COMMISSIONS)

On June 24, 2009, City Council authorized a professional services contract with RJN Group, Inc. for engineering design of storm drainage project on Zang Illinois to Illinois Avenue Drainage Relief System by Resolution No. 09-1647.

City Council will be briefed by memorandum regarding this matter on April 23, 2018.

#### FISCAL INFORMATION

No cost consideration to the City.

#### OWNER

#### **Brixmor Property Group, Inc.**

Andrew M. Gracey, Vice President Re/Development, West

## <u>MAP</u>

Attached

**WHEREAS**, on November 7, 2006, Dallas voters approved funding for the Wynnewood Drainage Improvements Project, formerly known as the Zang-Illinois Project (the "Project"), for the purposes of upsizing of drainage infrastructure in the Wynnewood area within the City of Dallas; and

**WHEREAS,** on December 4, 2006, the Dallas City Council authorized the issuance of general obligation bonds to enable the City to fulfill its funding obligations for the Project, as required by Texas law; and

**WHEREAS,** on June 24, 2009, City Council authorized a professional services contract with RKN Group, Inc. for the engineering and design of the Project (the "Existing Design Plans"), in an amount not to exceed \$393, 779.00 by Resolution No. 09-1647; and

**WHEREAS**, on April 27, 2015, the Project was cancelled due to inability to obtain easements necessary to support project construction and the designated bond funds were re-allocated to other critical bond projects; and

**WHEREAS,** in November 7, 2017, funding for the Project was again re-allocated and the Project was programmed as part of the City's 2017 Capital Bond Program; and

**WHEREAS,** the Project is necessary for the improvement of existing City storm drainage infrastructure that services the Wynnewood area within the City of Dallas, including the Wynnewood Village shopping center; and

**WHEREAS,** Brixmor Property Group, Inc. is the owner and developer of the Wynnewood Village shopping center (the "Shopping Center"); and

**WHEREAS**, the Existing Design Plans conflict with the current site configuration of the Shopping Center; and

**WHEREAS,** Brixmor has procured, at its sole cost and expense, revised design, engineering plans and all necessary design and engineering documents for the Project (collectively, the "Revised Design Plans"); and

**WHEREAS,** Brixmor desires to donate the Revised Design Plans to the City in return for the timely and cost-efficient construction of the Project; and

**WHEREAS,** City desires to accept the Design Plans in order to prioritize and expedite procurement and construction of the Project in accordance with the City's 2017 Capital Bond Program.

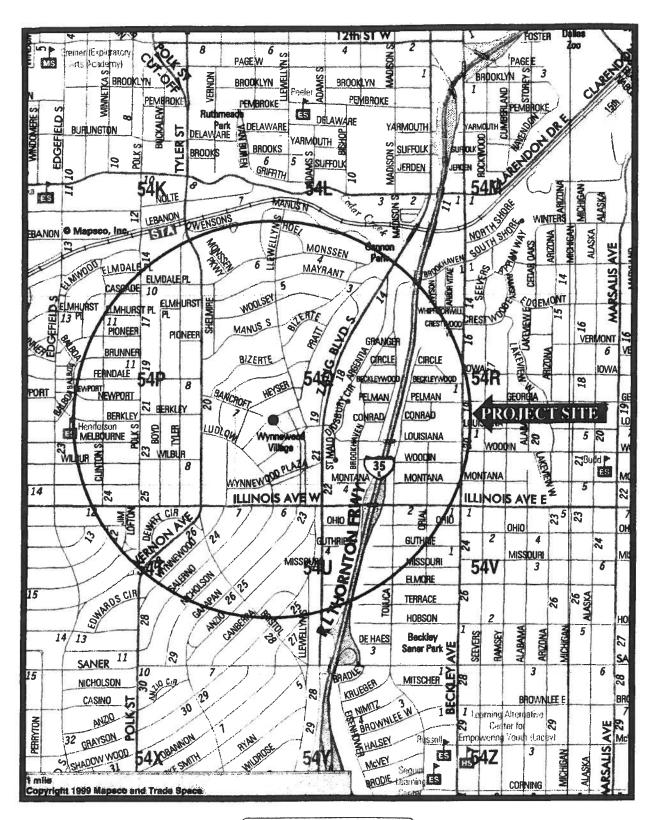
Now, Therefore,

#### BE IT RESOLVED BY THE CITY COUNCIL OF THE CITY OF DALLAS:

**SECTION 1.** The City Manager is hereby authorized to execute an agreement, approved as to form by the City Attorney, with Brixmor Property Group, Inc. for the donation of revised design plans for the construction of the Wynnewood Drainage Improvements Project.

**SECTION 2.** That this resolution shall take effective immediately from and after its passage in accordance with the provisions of the Charter of the City of Dallas, and it is accordingly so resolved.

# ZANG BLVD. -ILLINOIS AVE.DRAINAGE RELIEF SYSTEM



MAPSCO 54 Q

## Interagency Transportation Report RTC / TxDOT / NTTA / DART / DRMC / DFW Airport / HSR April 2018

Regional Transportation Council (RTC)

RTC Legislative and Bylaws Committees. Rob Franke, the RTC Chair, announced the Legislative and Bylaws Committees would begin meeting. Fort Worth Council member Jungus Jordan will Chair the Legislative Committee with Denton County Commissioner Andy Eads as the Vice-Chair. This committee will function as a Committee-of-the Whole – where all RTC members are invited to participate. Collin County Commissioner Duncan Webb will Chair the Bylaws Committee with Mansfield Mayor, David Cook, serving as the Vice Chair. Lee Kleinman will represent Dallas on the Bylaws Committee.

IH 635 LBJ East Update. The RTC devoted most of its April meeting to the LBJ East project and how to best work with the Texas Transportation Commission (TTC) to move the project forward. The TTC has delayed the project by not approving a design-build procurement because of objections by state-level elected officials to the inclusion of toll managed lanes as a component of the project. The project, as proposed with the toll managed lanes, is consistent with RTC planning policies, has received environmental clearance, and enjoys strong community support.

NCTCOG staff presented information on various design options for the project, including funding sources and an assessment of legal, policy and cost risks associated with each option. The RTC members verbally reaffirmed their commitment to the use of toll managed lanes in the project, but delayed action on a resolution of support to the TTC so that the resolution could be fine-tuned based on continued discussions with state officials and TxDOT staff.

RTC Chair Rob Franke called a special meeting of the RTC for Thursday, April 19th, at 1:00 p.m. to consider the updated resolution. The goal is to find sufficient common ground with the TTC so that they will proceed with approval of the design-build procurement for the project.

<u>Traffic Incident Management Executive Level Course</u>. Traffic incidents account for about 2/3rds of the congestion experienced on the region's highway system, so effective incident management is a key strategy for reducing congestion-related delay. The NCTCOG has announced the next executive-level Incident Management Workshop for May 3rd, 10 a.m. to 12 noon in the NCTCOG Transportation Council Room. This course is geared toward policy-makers and managers including Council members, City Managers, and Police/Fire chiefs. Register by calling 817-695-9245 or emailing <a href="mailto:bwalsh@nctcog.org">bwalsh@nctcog.org</a>.

Regional Traffic Signal Retiming and Minor Improvement Projects Approved. The RTC approved funding for signal retiming and minor intersection improvements. The City of Dallas submitted 13 corridors for the Retiming Program and received a NCTCOG recommendation to fund five of the corridors encompassing 91 signals. The City also submitted radar vehicle detection upgrades under the Minor Improvement Program and were recommended for \$860,000 covering 20 intersections.

<u>Funding Approved for Safety, Innovative Construction, and Emergency Projects</u>. This funding relates to projects that address a safety issue, involve an innovative construction element, or address an emergency situation. Funding was approved for two projects/programs that would be of particular interest for Dallas:

- Reconstruction of Wycliff at Turtle Creek and related drainage improvements to eliminate a flooding issue that claimed the life of an SMU officer in 2016 – the street is in Highland Park (\$9.5 million).
- Regional safety program to address safety issues such as wrong way driving, intersections with accident problems will involve 50/50 funding match with local agencies (\$30 million). The City of Dallas will be eligible to apply for these funds.

#### Texas Department of Transportation (TxDOT)

<u>TxDOT Dallas District Priority Projects Udate</u>. Kelly Selman, TxDOT Dallas District Engineer, prepared a briefing for the DRMC on their thirty highest priority projects. He noted that the total construction cost for these projects is approximately \$24 billion dollars, but the Dallas District has only been allocated \$8.0 billion over the next 10-year period. The key projects that are primarily within the City of Dallas include:

- I-635 LBJ East from Central Expressway to I-30 (Cost: \$1.8 billion)
- I-30 Canyon on the southside of downtown (Cost: \$300 million)
- I-30 Corridor from downtown to Lake Ray Hubbard (Cost: \$990 million)
- I-35E Lower Stemmons from SH 183 to Oak Lawn (\$900 million)

#### Dallas Area Rapid Transit (DART)

Schedule for Board Discussion on Cotton Belt Elements. The Board's Committee-of-the-Whole will be discussing various elements of the Cotton Belt project over the next few meetings to work toward final approval of the DART Service Plan amendment for the project. Station issues will be discussed on April 24th, grade separations on May 8th, and alignment deviations on May 22nd. They will review a draft of the amendment resolution on June 5th, with final approval set for June 26th.

<u>DART "Say Something" App Offers Security Enhancement.</u> The DART "Say Something" smart phone app offers transit riders a quick and discreet method to report concerns directly to the DART Police. Users can use the "Report an Incident" button to send photos, six second video, text descriptions, and locations of suspicious people or activities; or they can use the "Call Police" button to be connected directly to the DART police. The system is designed to send text descriptions before photos so that the police can get information as quickly as possible.

<u>Utilization of DART Parking Facilities</u>. The Board was briefed on the capacity and usage of parking lots at light rail and TRE stations, and bus park and ride locations. The average peak usage is about 38 percent with the end-of-line stations in Plano (Parker Road) and Rowlett experiencing the highest demand, although the Lake Highlands station with only 68 spaces is typically full. Many of DART's lots could accommodate transit-oriented development without creating a parking problem.

#### Dallas Regional Mobility Coalition (DRMC)

The DRMC Executive Committee met on April 6th. Angela Paxton, Republican candidate for State Senate, was the guest speaker, and Kelly Selman, TxDOT Dallas District Engineer, provided an expanded report on priority projects in the Dallas District (see TxDOT section).

New DRMC officers were elected: Steve Mitchell, Richardson Council member, will serve as Chair; Duncan Webb, Collin County Commissioner is the Vice Chair; Curtistene McCowan, Mayor of Desoto is the Treasurer; and Dallas Council member Adam McGough will serve as Secretary.

#### DFW International Airport (DFW)

<u>DFW Approves Terminal E Satellite Improvements</u>. The DFW Airport Board approved an agreement with American Airlines to expand and upgrade the Terminal E Satellite Facility. Terminal E Satellite will be expanded from nine to fifteen gates designed for regional jet usage and will feature gate areas with more seating equipped with power for electronic devices and enhanced wayfinding signage. The project will also address needs for new conveyance systems such as elevators and moving sidewalks used by customers to access the satellite from the Main Terminal E Concourse. The work is expected to begin this year and be completed by the summer of 2019. Once complete, the Terminal E Satellite will be home to American Airlines regional flights.

Board Receives Update on State of Airport Infrastructure. As the "Terminal Renewal and Improvement Program" comes to a close, DFW will turn its capital improvement focus to the non-terminal portions of the airport, including airside and landside projects. DFW Airport will begin a 10-year structural rehabilitation program which will include renovating and upgrading more than 133 landside bridges, 1,288 lane-miles of roadways and 2.5 million linear feet of water, sanitary, and stormwater lines. Additionally, the airport will rehabilitate its seven runways and twelve airfield bridges. Beginning in May, the airport will begin work on runway 17C/35C, DFW's most used arrival runway. The year-long project will take a little more than a year to complete. Residents in nearby cities will notice a change in flight frequency, so DFW is proactively reaching out to impacted communities before work begins.

#### High Speed Rail (HSR)

NCTCOG to Take a More Active Leadership Role in HSR Project Development. The RTC has given approval for NCTCOG staff to continue development of the high-speed rail concept that is currently in the regional mobility plan. They specifically asked that NCTCOG be the lead agency on two high-speed rail studies:

- <u>DFW Core Express (Dallas to Fort Worth)</u>: NCTCOG will take over the lead from TxDOT and restart the environmental review process for this segment. The RTC had previously approved \$5 million for this effort.
- Central Texas Passenger Rail (DFW to Austin to San Antonio to Laredo):
   NCTCOG will lead a joint effort with Texas MPOs in the corridor. The RTC approved \$300,000 to be matched with \$200,000 by the other MPOs to conduct a conceptual study that builds on the previous work by TxDOT.

#### **AGENDA ITEM #6**

STRATEGIC Mobility Solutions, Infrastructure, and Sustainability

PRIORITY:

AGENDA DATE: April 25, 2018

COUNCIL DISTRICT(S): 2

**DEPARTMENT:** Department of Aviation

CMO: Jody Puckett, 670-3390

**MAPSCO:** 33D H; 34A E F J K

#### **SUBJECT**

Authorize (1) a professional services contract with HNTB Corporation for design, planning, engineering and construction document services for the Runway 13R/31L Reconstruction Project at Dallas Love Field; and (2) an increase in appropriations in an amount not to exceed \$5,096,677 in the Aviation Near Term Passenger Facility Charge Fund - Not to exceed \$5,096,677 - Financing: Aviation Near Term Passenger Facility Charge Funds

## **BACKGROUND**

On December 1, 2017, 6 firms submitted a qualifications package in response to the City of Dallas' Request for Qualifications for design engineering services for the Dallas Airport System Reconstruct Runway 13R-31L Project. Of those 6 firms, 3 firms were shortlisted. The firms selected to receive a Request for Proposal were HNTB Corporation, Kimley-Horn and Associates, Inc. and CH2M Hill Engineers, Inc. On February 8, 2018 proposals were received from all 3 firms. On February 15, 2018, the selection committee determined the most qualified firm was HNTB Corporation.

This action will authorize a Professional Services Contract with HNTB Corporation for design, planning, engineering, and construction document services for the Runway 13R/31L Reconstruction project at Dallas Love Field.

#### **ESTIMATED SCHEDULE OF PROJECT**

Begin Design April 2018

Complete Design September 2019

Begin Construction June 2020 Complete Construction March 2021

### PRIOR ACTION/REVIEW (COUNCIL, BOARDS, COMMISSIONS)

Information about this item will be provided to the Mobility Solutions, Infrastructure & Sustainability Committee on April 23, 2018.

#### FISCAL INFORMATION

Aviation Near Term Passenger Facility Funds - \$5,096,677.00

Design (this action) Construction Administration Materials Testing Services FAA Other Transaction Agreement (OTA) Construction	\$ 5,096,677.00 \$ 4,008,411.00 (est.) \$ 500,000.00 (est.) \$ 1,100,000.00 (est.) \$76,963,750.00 (est.)
Total Contract Cost	\$87,668,838.00 (est.)

#### PROPOSAL INFORMATION

The following proposals were received from solicitation number CIZ1690. This service contract is being awarded in its entirety to the most advantageous proposer.

<sup>\*</sup>Denotes successful proposer

<u>Proposers</u>	Address	<u>Score</u>
*HNTB Corporation	2001 Bryan Street, Suite, 1500 Dallas, Texas 75201	344
Kimley Horn and Associates, Inc.	13455 Noel Road Two Galleria Tower, Suite 700 Dallas, Texas 75240	311
CH2M Hill Engineers, Inc.	12750 Merit Drive Dallas, Texas, 75251	275

#### **DBE INFORMATION**

In accordance with the City's Business Inclusion and Development Plan adopted on October 22, 2008, by Resolution No. 08-2826, as amended, the M/WBE participation on this contract is as follows:

<b>Contract Amount</b>	<u>Category</u>	<b>DBE Goal</b>	DBE %	DBE \$
\$5,096,677	Architecture &	24.36%	28.14%	\$1,434,114
	Engineering			

• This contract exceeds the DBE goal of 24.36%

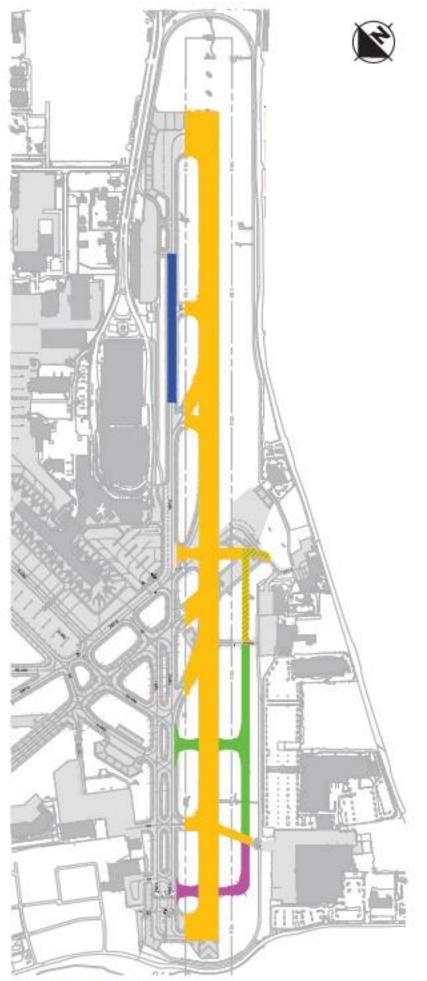
## <u>OWNER</u>

## **HNTB Corporation**

Wayne Feuerborn, Vice President

### <u>MAP</u>

Attached



BASE SCOPE

LEGEND

OPTION 1 OPTION 2 OPTION 3

Figure 5. Scope Options (Repeated)

**WHEREAS**, the Department of Aviation has a need for engineering design services for the Runway 13R/31L Reconstruction Project at Dallas Love Field; and

WHEREAS, the Department of Aviation has identified pavement on the runway is projected to fall below the acceptable level/standard for continuous use by 2021; and

**WHEREAS**, HNTB Corporation was selected as the most value proposer of three as a result of a qualifications based selection process in accordance with City of Dallas procurement guidelines; and

**WHEREAS,** it is now desirable to authorize a professional services contract with HNTB Corporation for design, planning, engineering and construction document services for the Runway 13R/31L Reconstruction Project at Dallas Love Field, in an amount not to exceed \$5,096,677.

Now, Therefore,

### BE IT RESOLVED BY THE CITY COUNCIL OF THE CITY OF DALLAS:

**SECTION 1.** That the City Manager is hereby authorized to sign a professional services contract with HNTB Corporation, approved as to form by the City Attorney, to provide engineering design services for the Runway 13R/31L Reconstruction Project at Dallas Love Field, in an amount not to exceed \$5,096,677.

**SECTION 2.** That the City Manager is hereby authorized to increase appropriations in an amount not to exceed \$5,096,677 in the Aviation Near Term Passenger Facility Charge Fund, Fund A477, Department AVI, Unit D019, Object 4111.

**SECTION 3.** That the Chief Financial Officer is hereby authorized to disburse funds in an amount not to exceed \$5,096,677 to HNTB Corporation, in accordance with the terms and conditions of the contract from the Aviation Near Term Passenger Facility Charge Fund, Fund A477, Department AVI, Unit D019, Object 4111, Activity AAIP, Program AVID019, Encumbrance/Contract No. CX-AVI-2018-00005887, Commodity 92500, Vendor 352433.

### April 25, 2018

**SECTION 4.** That the City will apply for Passenger Facility Charge (PFC) funding for the eligible Runway 13R/31L Reconstruction project at Dallas Love Field, in an amount not to exceed \$5,096,677. Upon the approval of the PFC by the Federal Aviation Administration for this Project, the City Manager is hereby authorized to increase appropriations in an amount not to exceed \$5,096,677 in the PFC Fund, Fund 0477, Department AVI, 0781, Object 3099; and the Chief Financial Officer is hereby authorized to transfer funds from the Aviation Passenger Facility Charge Fund, Fund 0477, Department AVI, Unit 0781, Object 3099, in an amount not to exceed \$5,096,677 from the PFC Fund to the Aviation Near Term Passenger Facility Charge Fund, Fund A477, Department AVI, Unit D019, Activity AAIP, Object 5011, Program AVID019, Encumbrance/Contract No. CX-AVI-2018-00005887, Commodity 92500, Vendor 352433.

**SECTION 5.** That this resolution shall take effect immediately from and after its passage in accordance with the provisions of the Charter of the City of Dallas, and it is accordingly so resolved.

### **AGENDA ITEM #7**

STRATEGIC Mobility Solutions, Infrastructure, and Sustainability

PRIORITY:

AGENDA DATE: April 25, 2018

COUNCIL DISTRICT(S): 2

**DEPARTMENT:** Department of Aviation

CMO: Jody Puckett, 670-3390

**MAPSCO:** 33D H; 34A E F J K

### **SUBJECT**

Authorize (1) Supplemental Agreement No. 6 to the professional services contract with Garver, LLC for design, planning, engineering and construction document services for the Love Field Pavement Rehabilitation and Reconstruction Project, Taxiway Bravo Rehabilitation Project Phases III and IV at Dallas Love Field; and (2) an increase in appropriations in an amount not to exceed \$2,755,500 in the Aviation Near Term Passenger Facility Charge Fund – Not to exceed \$2,755,500, from \$5,218,504 to \$7,974,004 - Financing: Aviation Near Term Passenger Facility Charge Funds

## **BACKGROUND**

This action will authorize Supplemental Agreement No. 6 to the professional services contract with Garver, LLC for design, planning, engineering, and construction document services for the Love Field Pavement Rehabilitation and Reconstruction Project, Taxiway Bravo Rehabilitation Phase III and IV at Dallas Love Field. The project includes, reconstruction of Taxiway Bravo from the Runway 31R end to Taxiway B1, reconfigure taxiway connectors, rehabilitation of holding bay on Taxiway Bravo at Runway 31R hold-line, reconstruct Taxiway Bravo from Taxiway P to Taxiway B4 and construct a new portion of Taxiway Mike from existing Taxiway D to the existing Taxiway B4, along with new connecting taxiways.

### **ESTIMATED SCHEDULE OF PROJECT**

Begin Design May 2018

Complete Design December 2018

Begin Construction May 2019 Complete Construction May 2020

## PRIOR ACTION/REVIEW (COUNCIL, BOARDS, COMMISSIONS)

On March 25, 2015, City Council authorized a professional services contract with Garver, LLC for engineering services for design and construction documents for the Pavement Rehabilitation and Reconstruction Project at Dallas Love Field by Resolution No. 15-0491.

On September 14, 2016, City Council authorized Supplemental Agreement No. 2 to the professional services contract with Garver, LLC to provide full time on-site construction administration and management services for the Airfield Pavement Repairs Project at Dallas Love Field by Resolution No. 16-1512.

On September 28, 2016, City Council authorized Supplemental Agreement No. 3 to the professional services contract with Garver, LLC to provide on-site construction administration and construction observation services for the Taxiway Echo Intersections Improvements and the Taxiway Bravo Projects at Dallas Love Field by Resolution No. 16-1581.

On March 22, 2017, City Council authorized Supplemental Agreement No. 4 to the professional services contract with Garver, LLC for design, planning, engineering and construction document services for the Love Field Pavement Rehabilitation and Reconstruction Project, Taxiway Bravo Phase II and Taxiway Mike Phase II at Dallas Love Field by Resolution No. 17-0475.

Information about this item will be provided to the Mobility Solutions, Infrastructure & Sustainability Committee on April 23, 2018.

### **FISCAL INFORMATION**

**Total Contract Cost** 

Aviation Near Term Passenger Facility Charge Funds - \$2,755,500.00

Design	\$ 1,323,890.00
Supplemental Agreement No. 1	\$ 48,840.00
Supplemental Agreement No. 2	\$ 314,464.00
Supplemental Agreement No. 3	\$ 1,769,340.00
Supplemental Agreement No. 4	\$ 1,737,770.00
Supplemental Agreement No. 5	\$ 24,200.00
Supplemental Agreement No. 6 (this action)	\$ 2,755,500.00
Construction Administration	\$ 1,564,000.00 (est.)
Materials Testing Services	\$ 250,000.00 (est.)
FAA Other Transaction Agreement (OTA)	\$ 100,000.00 (est.)
Construction	\$29,651,000.00 (est.)

\$39,539,004.00 (est.)

## **DBE INFORMATION**

In accordance with the City's Business Inclusion and Development Plan adopted on October 22, 2008, by Resolution No. 08-2826, as amended, the DBE participation on this contract is as follows:

<b>Contract Amount</b>	<b>Category</b>	<b>DBE Goal</b>	DBE %	DBE \$
\$2,755,500,00	Construction	24.36%	31.17%	\$858.783.00

- Supplemental Agreement No. 6 31.17% DBE participation
- This contract exceeds the DBE goal of 24.36%, and has a 33.84% Overall DBE participation

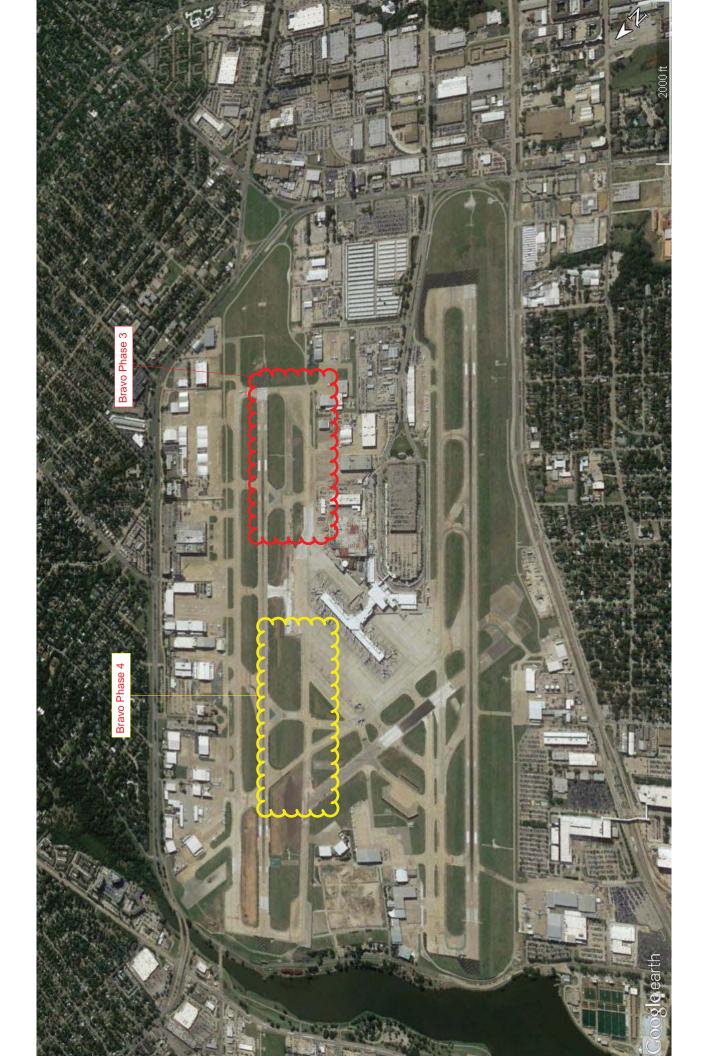
## **OWNER**

Garver, LLC

Frank McIllwain, Vice President

## **MAP**

Attached



**WHEREAS,** on March 25, 2015, City Council authorized a professional services contract with Garver, LLC for engineering services for design and construction documents for the Pavement Rehabilitation and Reconstruction Project at Dallas Love Field, in an amount not to exceed \$1,323,890, by Resolution No. 15-0491; and

**WHEREAS,** on October 23, 2015, Administrative Action No. 15-7086 authorized Supplemental Agreement No. 1 to the professional services contract with Garver, LLC to complete a field investigation and prepare construction documents for isolated full-depth concrete repairs on the airfield at Dallas Love Field, in an amount not to exceed \$48,840, from \$1,323,890 to \$1,372,730; and

**WHEREAS,** on September 14, 2016, City Council authorized Supplemental Agreement No. 2 to the professional services contract with Garver, LLC to provide full time on-site construction administration and management services for the Airfield Pavement Repairs Project at Dallas Love Field, in an amount not to exceed \$314,464, from \$1,372,730 to \$1,687,194, by Resolution No. 16-1512; and

WHEREAS, on September 28, 2016, City Council authorized Supplemental Agreement No. 3 to the professional services contract with Garver, LLC to provide on-site construction administration and construction observation services for the Taxiway Echo Intersections Improvements and the Taxiway Bravo Projects at Dallas Love Field, in an amount not to exceed \$1,769,340, from \$1,687,194 to \$3,456,534, by Resolution No. 16-1581; and

**WHEREAS,** on March 22, 2017, City Council authorized Supplemental Agreement No. 4 to the professional services contract with Garver, LLC for design, planning, engineering, and construction document services for the Love Field Pavement Rehabilitation and Reconstruction Project, Taxiway Bravo Phase II and Taxiway Mike Phase II at Dallas Love Field, in an amount not to exceed \$1,737,770, from \$3,456,534 to \$5,194,304, by Resolution No. 17-0475; and

WHEREAS, on June 21, 2017, Administrative Action No. 17-0812 authorized Supplemental Agreement No. 5 to the professional services contract with Garver, LLC for additional design services to accommodate the request of the Federal Aviation Administration (FAA) to change the design plans to keep Taxiway E open to aircraft traffic and to move the new runway connector to a new location at Dallas Love Field, in an amount not to exceed \$24,200, from \$5,194,304 to \$5,218,504; and

**WHEREAS**, it is necessary for the Department of Aviation to rehabilitate Taxiway Bravo Phases III and IV; and

**WHEREAS,** it is now necessary to authorize Supplemental Agreement No. 6 to the professional services contract with Garver, LLC for design, planning, engineering and construction document services for the Love Field Pavement Rehabilitation and Reconstruction Project, Taxiway Bravo Rehabilitation Project Phases III and IV at Dallas Love Field, in an amount not to exceed \$2,755,500, increasing the contract amount from \$5,218,504 to \$7,974,004.

Now, Therefore,

### BE IT RESOLVED BY THE CITY COUNCIL OF THE CITY OF DALLAS:

**SECTION 1.** That the City Manager is hereby authorized to sign Supplemental Agreement No. 6 to the professional services contract with Garver, LLC, approved as to form by the City Attorney, for design, planning, engineering and construction document services for the Love Field Pavement Rehabilitation and Reconstruction Project, Taxiway Bravo Rehabilitation Project Phases III and IV at Dallas Love Field, in an amount not to exceed \$2,755,500, increasing the contract amount from \$5,218,504 to \$7,974,004.

**SECTION 2.** That the City Manager is hereby authorized to increase appropriations in an amount not to exceed \$2,755,500 in the Aviation Near Term Passenger Facility Charge Fund, Fund A477, Department AVI, Unit D017, Object 4111.

**SECTION 3.** That the Chief Financial Officer is hereby authorized to disburse funds in an amount not to exceed \$2,755,500 to be paid to Garver, LLC in accordance with the terms and conditions of the contract, as follows:

Aviation Near Term Passenger Facility Charge Fund Fund A477, Department AVI, Unit D015, Object 4111 Activity AAIP, Program AVID015 Encumbrance/Contract No. CX-PBW-2016-00000976 Commodity 92500, Vendor VS0000016343

\$1,262,000

Aviation Near Term Passenger Facility Charge Fund Fund A477, Department AVI, Unit D017, Object 4111 Activity AAIP, Program AVID017 Encumbrance/Contract No. CX-PBW-2016-00000976 Commodity 92500, Vendor VS0000016343

**\$1,493,500** 

Total amount not to exceed

\$2,755,500

April 25, 2018

**SECTION 4.** That the City will apply for Passenger Facility Charge (PFC) funding for the eligible Love Field Pavement Rehabilitation and Reconstruction Project, Taxiway Bravo Rehabilitation Project Phases III and IV; and upon the approval of PFC funding by the FAA for this project in an amount not to exceed \$2,755,500, the City Manager is hereby authorized to increase appropriations in an amount not to exceed \$2,755,500 in the PFC Fund, Fund 0477, Department AVI, Unit 0781, Object 3099; and the Chief Financial Officer is hereby authorized to transfer funds in an amount not to exceed \$2,755,500 from the PFC Fund, Fund 0477, Department AVI, Unit 0781, Object 3099 to the Aviation Near Term Passenger Facility Charge Fund, as follows:

Aviation Near Term Passenger Facility Charge Fund Fund A477, Department AVI, Unit D015, Object 5011 Activity AAIP, Program AVID015 Encumbrance/Contract No. CX-PBW-2016-00000976 Commodity 92500, Vendor VS0000016343

\$1,262,000

Aviation Near Term Passenger Facility Charge Fund Fund A477, Department AVI, Unit D017, Object 5011 Activity AAIP, Program, AVID017 Encumbrance/Contract No. CX-PBW-2016-00000976 Commodity 92500, Vendor VS0000016343

**\$1,493,500** 

Total amount not to exceed

\$2,755,500

**SECTION 5.** That this resolution shall take effect immediately from and after its passage in accordance with the provisions of the Charter of the City of Dallas, and it is accordingly so resolved.

### **AGENDA ITEM #8**

STRATEGIC Mobility Solutions, Infrastructure, and Sustainability

PRIORITY:

AGENDA DATE: April 25, 2018

COUNCIL DISTRICT(S): 1

**DEPARTMENT:** Department of Public Works

CMO: Majed Al-Ghafry, 670-3302

MAPSCO: 44 U V

### **SUBJECT**

Authorize a professional engineering services contract with Urban Engineers Group, Inc. to provide design services for the Coombs Creek Trail Extension Project – Not to exceed \$553,160 - Financing: 2006 Bond Funds

### **BACKGROUND**

The Coombs Creek Trail Extension Project is a partnership project between the City of Dallas and Dallas County to extend the existing Coombs Creek Trail to the Margaret McDermott Bridge and Trinity River Trail. Dallas County was the lead agency to administer the design and construction of this project. To move this project forward, Dallas County has requested the City of Dallas to take over the responsibility of lead/implementing agency to administer the design and construction of this project. This action will authorize a professional engineering services contract with Urban Engineers Group, Inc. to provide design services for this project.

The Coombs Creek Trail Extension Project includes a 12-foot wide trail that extends from the existing Coombs Creek Trail, continues along the Coombs Creek levee crossing Coombs Creek, and then turns to the north joining the Interstate Highway 30 northbound frontage road sidewalk, which will be widened to accommodate the trail from the existing Coombs Creek Trail to Beckley Avenue. The trail will continue to cross Beckley Avenue, and then connect to the Margaret McDermott hike and bike bridge. The total design and construction cost is estimated to be \$7,205,782.

This project was submitted and subsequently selected in Dallas County's Major Capital Improvements Projects Sixth Call for Projects in 2014. The cost of the project is to be split 50/50 between the City of Dallas and Dallas County.

## **ESTIMATED SCHEDULE OF PROJECT**

Begin DesignJune 2018Complete DesignMay 2019Begin ConstructionSeptember 2019Complete ConstructionJuly 2020

## PRIOR ACTION/REVIEW (COUNCIL, BOARDS, COMMISSIONS)

On January 10, 2001, City Council authorized a master agreement with Dallas County governing future transportation major capital improvement projects between the City of Dallas and Dallas County by Resolution No. 01-0104.

On April 13, 2011, City Council authorized the new ten-year master agreement with Dallas County governing major transportation capital improvement projects by Resolution No. 11-0927.

Information about this item will be provided to the Mobility Solutions, Infrastructure and Sustainable Committee on April 23, 2018.

## FISCAL INFORMATION

2006 Bond Funds - \$553,160.00

## **Estimated Project Cost**

Design (100% City) (this action)*	\$ 553,160.00
Construction of the at-grade trail connection (West of Beckley Ave.)**	\$1,894,655.42
Construction of structure connection (East of Beckley Ave.)**	\$4,757,966.44
Estimated Total Project Cost	\$7,205,781.86

<sup>\*</sup>The design fee includes \$372,048.50 for the structure connection and trail east of Beckley Avenue.

## **Funding Sources**

City's (PBW) share	\$3,602,890.93
Dallas County's share	\$3,602,890.93
Total	\$7,205,781.86

<sup>\*\*</sup>The construction cost includes 10% contingencies.

## **M/WBE INFORMATION**

In accordance with the City's Business Inclusion and Development Plan adopted on October 22, 2008, by Resolution No. 08-2826, as amended, the M/WBE participation on this contract is as follows:

Contract Amount	<u>Category</u>	M/WBE Goal	<u>M/WBE %</u>	<u> M/WBE \$</u>
\$533,160.00	Architecture &	25.66%	61.86%	\$342,160.00
	Engineering			

This contract exceeds the M/WBE goal of 25.66%

## **OWNER**

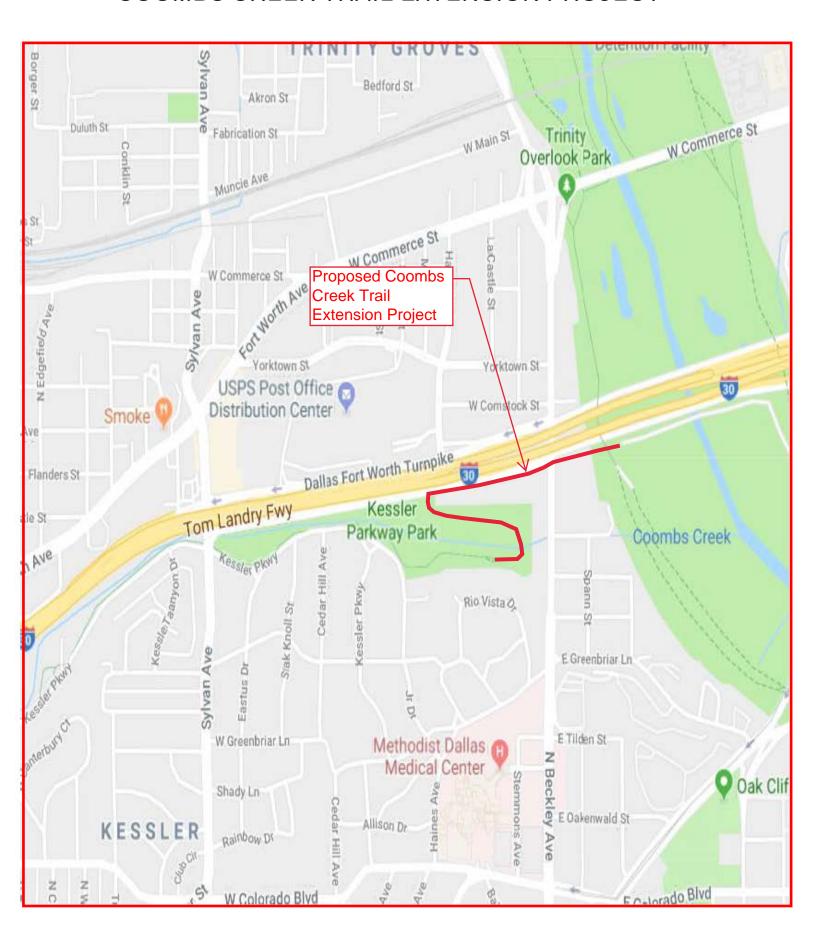
**Urban Engineers Group, Inc.** 

Faisal Syed, P.E., PTOE

## <u>MAP</u>

Attached

## COOMBS CREEK TRAIL EXTENSION PROJECT



MAPSCO 44U, V

WHEREAS, on January 10, 2001, City Council authorized a master agreement with Dallas County governing future transportation major capital improvement projects between the City of Dallas and Dallas County by Resolution No. 01-0104; and

**WHEREAS,** on April 13, 2011, City Council authorized the new ten-year master agreement with Dallas County governing major transportation capital improvement projects by Resolution No. 11-0927; and

**WHEREAS**, the Coombs Creek Trail Extension project was submitted and subsequently selected for Dallas County's 2014 Sixth Call for Projects; and

WHEREAS, Dallas County was the lead agency to administer the design and construction for the Coombs Creek Trail Extension Project; and

**WHEREAS**, Dallas County requested the City of Dallas to take over the lead/implementing agency role for this project in order to expedite it; and

WHEREAS, it is now necessary to authorize a professional engineering services contract with Urban Engineers Group, Inc. to provide design services for the Coombs Creek Trail Extension Project, in an amount not to exceed \$553,160.

Now, Therefore,

### BE IT RESOLVED BY THE CITY COUNCIL OF THE CITY OF DALLAS:

**SECTION 1.** That the City Manager is hereby authorized to sign a professional engineering services contract with Urban Engineers Group, Inc., approved as to form by the City Attorney, to provide design services for the Coombs Creek Trail Extension Project, in an amount not to exceed \$553,160.

**SECTION 2.** That the Chief Financial Officer is hereby authorized to disburse funds in an amount not to exceed \$553,160 to Urban Engineers Group, Inc. from Street and Transportation Improvements Fund, Fund 3T22, Department PBW, Unit W264, Activity INGV, Object 4111, Program PB06W264, Encumbrance/Contract No. CX-PBW-2018-00005859, Vendor 511462.

**SECTION 3.** That this resolution shall take effect immediately from and after its passage in accordance with the provisions of the Charter of the City of Dallas, and it is accordingly so resolved.

### **AGENDA ITEM #9**

STRATEGIC Mobility Solutions, Infrastructure, and Sustainability

PRIORITY:

AGENDA DATE: April 25, 2018

COUNCIL DISTRICT(S): 4

**DEPARTMENT:** Department of Public Works

Water Utilities Department

CMO: Majed Al-Ghafry, 670-3302

MAPSCO: 56S T W X

\_\_\_\_\_\_

## **SUBJECT**

Authorize a contract for the reconstruction of street paving, storm drainage, water and wastewater main improvements for Bonnie View Road from Overton Road to Springview Avenue and Fordham Road from Bonnie View Road to Illinois Avenue - Texas Standard Construction, Ltd., lowest responsible bidder of nine - Not to exceed \$3,196,268 - Financing: General Obligation Commercial Paper Funds (\$800,000), 2012 Bond Funds (\$1,283,286), 2006 Bond Funds (\$443,716), Water Utilities Capital Improvement Funds (\$668,552) and Water Utilities Capital Construction Funds (\$714)

## **BACKGROUND**

Street Reconstruction Group 12-624 was approved in the 2012 Bond Program. On September 25, 2013, City Council authorized a professional services contract with Dannenbaum Engineering Company - Dallas, LLC for engineering design services of street reconstruction thoroughfare projects for Bonnie View Road from Overton Road to Springview Avenue and Fordham Road from Bonnie View Road to Illinois Avenue by Resolution No. 13-1731.

This action will authorize a contract with Texas Standard Construction, Ltd., for the reconstruction of Bonnie View Road from Overton Road to Spring View Avenue and Fordham Road from Bonnie View Road to Illinois Avenue, to include street paving, storm drainage, water and wastewater main improvements, in an amount not to exceed \$3,196,267.75.

The scope of work includes reinforced concrete pavement with curb and gutter, sidewalks, drive approaches, barrier free ramps, storm drainage, and water and wastewater main improvements.

## **BACKGROUND** (continued)

The following chart illustrates Texas Standard Construction, Ltd.'s contractual activities with the City of Dallas for the past three years.

	<u>PBW</u>	<u>DWU</u>	<u>PKR</u>	<u>TWM</u>
Projects Completed	2	0	0	0
Change Orders	23	0	3	0
Projects Requiring Liquidated Damages	0	0	0	0
Projects Completed by Bonding Company	0	0	0	0

## **ESTIMATED SCHEDULE OF PROJECT**

Began Design February 2014
Completed Design January 2018
Begin Construction June 2018
Complete Construction October 2019

## PRIOR ACTION/REVIEW (COUNCIL, BOARDS, COMMISSIONS)

On September 25, 2013, City Council authorized a professional services contract with Dannenbaum Engineering Company - Dallas, LLC for engineering design services of street reconstruction thoroughfare projects for Bonnie View Road from Overton Road to Springview Avenue and Fordham Road from Bonnie View Road to Illinois Avenue by Resolution No. 13-1731.

Information about this item will be provided to the Mobility Solutions, Infrastructure and Sustainability Committee on April 23, 2018.

## **FISCAL INFORMATION**

2006 Bond Funds - \$443,715.61 2012 Bond Funds - \$1,283,285.78

General Obligation Commercial Paper Funds - \$800,000.00 Water Utilities Capital Improvement Funds - \$668,552.36

Water Utilities Capital Construction Funds - \$714.00

Design - PBW	\$ 243,309.25
Design - DWU	\$ 36,575.00
Construction (this action)	
Paving & Drainage - PBW	\$2,527,001.39
Water and Wastewater - DWU	\$ 669,266.36
Total Project Cost	\$3,476,152.00

## **M/WBE INFORMATION**

In accordance with the City's Business Inclusion and Development Plan adopted on October 22, 2008, by Resolution No. 08-2826, as amended, the M/WBE participation on this contract is as follows:

<b>Contract Amount</b>	<u>Category</u>	M/WBE Goal	<u>M/WBE %</u>	M/WBE \$
\$3.196.267.75	Construction	25.00%	31.00%	\$990.843.00

This contract exceeds the M/WBE goal of 25.00%

## **BID INFORMATION**

The following nine bids with quotes were received and opened on January 26, 2018:

<sup>\*</sup>Denotes successful bidder

<u>Bidders</u>	<b>Bid Amount</b>
*Texas Standard Construction, Ltd. 5511 W. Ledbetter Drive Dallas, Texas 75236	\$3,196,267.75
Camino Construction, L.P.	\$3,253,245.00
Vescorp Construction, LLC	\$3,264,140.99
SYB Construction Company	\$3,371,093.50
XIT	\$3,621,642.82
Jeske Construction Company	\$3,768,108.00
Tiseo Paving Company	\$3,791,288.50
Rebcon, Inc.	\$3,899,843.70
Joe Funk Construction	\$4,910,974.60

Original estimate: PBW - \$2,689,236.00

DWU - <u>\$ 850,387.00</u>

Total \$3,539,623.00

## **OWNER**

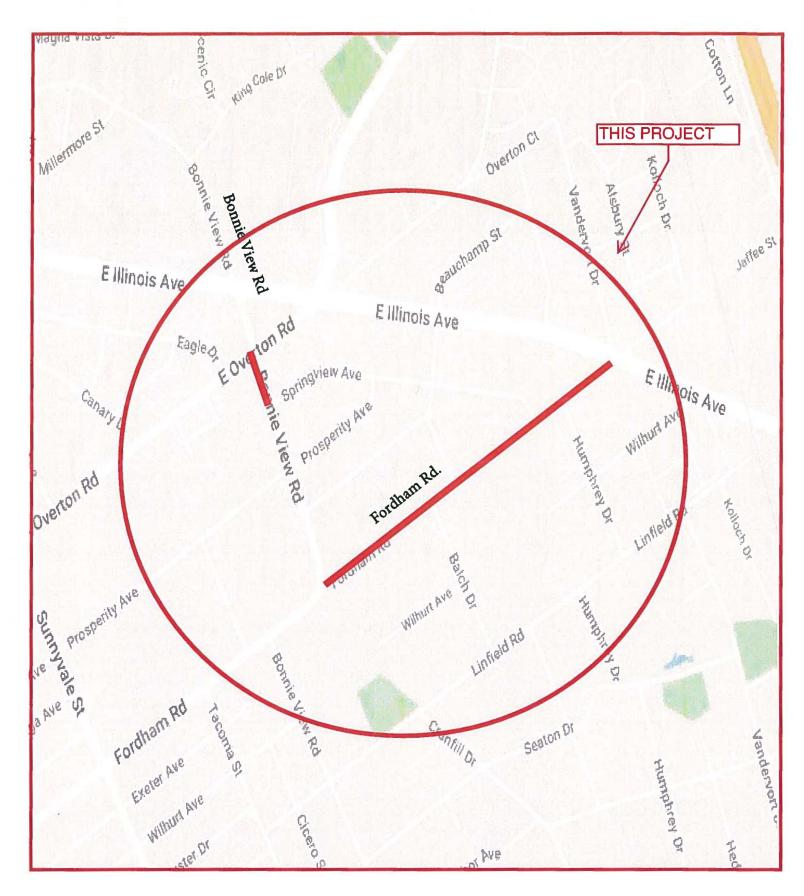
**Texas Standard Construction, Ltd.** 

Ronald H. Dalton, President

### MAP

Attached

# STREET RECONSTRUCTION GROUP 12-624 BONNIE VIEW ROAD FROM OVERTON ROAD TO SPRINGVIEW AVENUE FORMHAM ROAD FROM BONNIE VIEW ROAD TO ILLINOIS AVENUE



WHEREAS, on September 25, 2013, City Council authorized a professional services contract with Dannenbaum Engineering Company - Dallas, LLC for the engineering design of street reconstruction thoroughfare projects for Bonnie View Road from Overton Road to Springview Avenue and Fordham Road from Bonnie View Road to Illinois Avenue, in an amount not to exceed \$279,884.25, by Resolution No. 13-1731; and

**WHEREAS**, on January 26, 2018, nine bids were received for the reconstruction of street paving, storm drainage, water and wastewater main improvements for Bonnie View Road from Overton Road to Springview Avenue and Fordham Road from Bonnie View Road to Illinois Avenue, as follows:

<u>Bidders</u>	Bid Amount
Texas Standard Construction, Ltd.	\$3,196,267.75
Camino Construction, L.P.	\$3,253,245.00
Vescorp Construction, LLC	\$3,264,140.99
SYB Construction Company	\$3,371,093.50
XIT	\$3,621,642.82
Jeske Construction Company	\$3,768,108.00
Tiseo Paving Company	\$3,791,288.50
Rebcon, Inc.	\$3,899,843.70
Joe Funk Construction	\$4,910,974.60

Now, Therefore,

### BE IT RESOLVED BY THE CITY COUNCIL OF THE CITY OF DALLAS:

**SECTION 1.** That the City Manager is hereby authorized to sign a contract with Texas Standard Construction, Ltd., approved as to form by the City Attorney, for the reconstruction of street paving, storm drainage, water and wastewater main improvements for Bonnie View Road from Overton Road to Springview Avenue and Fordham Road from Bonnie View Road to Illinois Avenue, in an amount not to exceed \$3,196,267.75, this being the lowest responsive bid received as indicated by the tabulation of bids.

**SECTION 2.** That the Chief Financial Officer is hereby authorized to disburse funds in an amount not to exceed \$3,196,267.75 to Texas Standard Construction, Ltd., in accordance with the terms and conditions of the contract, as follows:

## **SECTION 2.** (continued)

Street and Transportation Improvements Fund Fund 3U22, Department PBW, Unit S308 Activity SREC, Object 4510, Program PB12S308 Encumbrance/Contract No. CX-PBW-2018-00005426 Vendor 508379 \$361,208.40 Street and Transportation Improvements Fund Fund 3U22, Department PBW, Unit S312 Activity SREC, Object 4510, Program PB12S312 Encumbrance/Contract No. CX-PBW-2018-00005426 Vendor 508379 \$ 922,077.38 Street and Transportation Improvements Fund Fund 4U22, Department PBW, Unit S312 Activity SREC, Object 4510, Program PB12S312 Encumbrance/Contract No. CX-PBW-2018-00005426 Vendor 508379 \$800,000.00 Street and Transportation Improvements Fund Fund 3T22, Department PBW, Unit S312 Activity SREC, Object 4510, Program PB12S312 Encumbrance/Contract No. CX-PBW-2018-00005426 Vendor 508379 \$305,106.84 Street and Transportation Improvements Fund Fund 1T22, Department PBW, Unit S312 Activity SREC, Object 4510, Program PB12S312 Encumbrance/Contract No. CX-PBW-2018-00005426 Vendor 508379 \$ 138,608.77 Water Capital Improvement Fund Fund 2115, Department DWU, Unit PW42 Object 4550, Program 715381 Encumbrance/Contract No. CX-PBW-2018-00005426 Vendor 508379 \$401,897.20 Water Capital Construction Fund Fund 0102, Department DWU, Unit CW42 Object 3221, Program 715381X Encumbrance/Contract No. CX-PBW-2018-00005426 Vendor 508379 662.00

\$ 266,655.16

\$

52.00

## **SECTION 2.** (continued)

Wastewater Capital Improvement Fund Fund 2116, Department DWU, Unit PS42 Object 4560, Program 715382 Encumbrance/Contract No. CX-PBW-2018-00005426 Vendor 508379

Wastewater Capital Construction Fund Fund 0103, Department DWU, Unit CS42 Object 3222, Program 715382X Encumbrance/Contract No. CX-PBW-2018-00005426 Vendor 508379

Total amount not to exceed \$3,196,267.75

**SECTION 3.** That this resolution shall take effect immediately from and after its passage in accordance with the provisions of the Charter of the City of Dallas, and it is accordingly so resolved.

### **AGENDA ITEM #10**

STRATEGIC Mobility Solutions, Infrastructure, and Sustainability

PRIORITY:

AGENDA DATE: April 25, 2018

COUNCIL DISTRICT(S): 5

**DEPARTMENT:** Department of Public Works

Water Utilities Department

CMO: Majed Al-Ghafry, 670-3302

MAPSCO: 58L

## **SUBJECT**

Authorize (1) street paving, drainage, water and wastewater main improvements for Gardenview Drive from Alto Garden Drive to Loma Garden Avenue; provide for partial payment of construction costs by assessment of abutting property owners; an estimate of the cost of the improvements to be prepared as required by law; and (2) a benefit assessment hearing to be held on June 13, 2018, to receive comments - Financing: No cost consideration to the City (see Fiscal Information for potential future costs)

## **BACKGROUND**

Gardenview Drive from Alto Garden Drive to Loma Garden Avenue was requested by property owner petition, accepted on May 9, 2012 and included in the 2012 Bond Program as a Street Petition Project.

On May 27, 2015, City Council authorized a professional services contract with Dal-Tech Engineering, Inc. for the engineering design of street improvements on Gardenview Drive from Alto Garden Drive to Loma Garden Avenue by Resolution No. 15-0955.

This action will authorize the project, partial payment of costs by assessment, and a benefit assessment hearing. The improvements will consist of a 26-foot wide concrete pavement with curbs, sidewalks, drive approaches, drainage, and water and wastewater main improvements.

The paving assessment process requires the following three steps:

- 1. Authorize paving improvements.
- 2. Authorize a benefit assessment hearing.
- 3. Benefit assessment hearing, ordinance levying assessments and authorize contract for construction.

These actions are the first and second steps in the process.

### **ESTIMATED SCHEDULE OF PROJECT**

Began Design May 2015
Completed Design February 2018
Begin Construction September 2018
Complete Construction September 2019

## PRIOR ACTION/REVIEW (COUNCIL, BOARDS, COMMISSIONS)

On May 27, 2015, City Council authorized a professional services contract with Dal-Tech Engineering, Inc. for the engineering design of one street petition project on Gardenview Drive from Alto Garden Drive to Loma Garden Avenue and one thoroughfare project on Highland Road, from Ferguson Road to Primrose at Highland by Resolution No. 15-0955.

Information about this item will be provided to the Mobility Solutions, Infrastructure and Sustainability Committee on April 23, 2018.

## FISCAL INFORMATION

Design \$ 86,943.05

Construction

Paving & Drainage (PBW) \$1,248,990.00 (est.) Water & Wastewater (WTR) \$\_\_185,430.00 (est.)

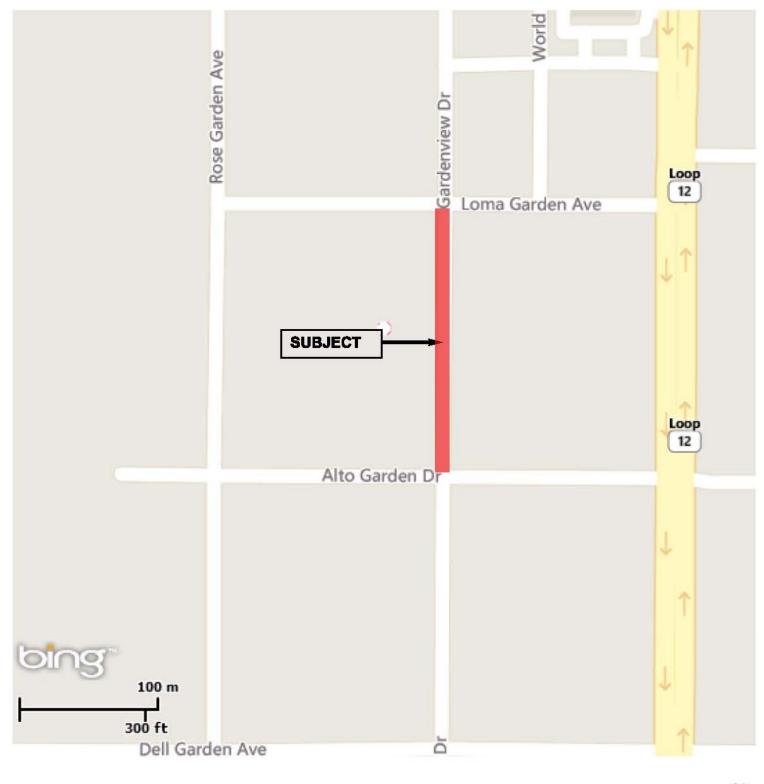
Total Project Cost \$1,521,363.05 (est.)

This project does involve assessments.

### <u>MAP</u>

Attached

# GARDENVIEW DRIVE FROM ALTO GARDEN DRIVE TO LOMA GARDEN AVENUE



MAPSCO 58L



April 25, 2018

**WHEREAS**, the City of Dallas deems it necessary to permanently improve the hereinafter named street within the City of Dallas.

Now, Therefore,

### BE IT RESOLVED BY THE CITY COUNCIL OF THE CITY OF DALLAS:

**SECTION 1.** That the following <u>street</u>

### Gardenview Drive from Alto Garden Drive to Loma Garden Avenue

shall be improved in the following manner, to wit:

- (1) That said <u>street</u> shall be profiled so as to bring same to design grade.
- (2) That said <u>street</u> shall be paved from curb to curb with 6-inch thick 4000-pounds per square inch reinforced concrete pavement; with 6-inch thick lime stabilization base course; with 6-inch high integral curbs; with 6-inch thick reinforced concrete drive approaches; with 4-inch thick reinforced concrete sidewalks 4-feet wide so that the roadway shall be 26-feet in width; and

That any permanent improvements in place, meeting these specifications, or which can be utilized, shall be left in place, if any, and corresponding credits to the property owners shall be allowed on the assessments.

That bids shall be taken for the construction of the work for the type of construction enumerated above, and the work shall be done with the materials and according to plans and methods selected by the City Council after the bids are opened.

That the cost of said improvements shall be paid for as follows, to wit:

- (a) That the City of Dallas shall pay only an amount equal to the cost of water main, and also all the cost of improving intersections of said <u>street</u> with other street, and partial adjusted frontages on side property, except so much thereof as shall be borne by streets.
- (b) That after deducting the proportion of the cost provided for in said Subsection (a) above, the whole remaining cost, including the cost of concrete curbs or curbs and gutters, driveways, sidewalks shall be paid by the owners of property abutting on said street named to be paved, in the following manner, to wit:

## **SECTION 1.** (continued)

That the cost shall be assessed against said owners and their property respectively, in accordance with what is known as the "Front-Foot Plan", in proportion as the frontage of the property of each owner is to the whole frontage improved and shall be payable in monthly installments not to exceed one hundred twenty (120) in number, the first of which shall be payable within thirty (30) days from the date of the completion of said improvements and their acceptance by the City of Dallas, and one installment each month thereafter until paid, together with interest thereon at the current rate established and adopted by the City Council applicable to Public Improvement Assessment Accounts being paid by installments and not to exceed the statutory rate, with the provision that any of said installments may be paid at any time before maturity by the payment of the principal and the accrued interest thereon. Any property owner against whom and whose property an assessment has been levied may pay the whole assessment chargeable to him without interest within thirty (30) days after the acceptance and completion of said improvements.

Provided that, if the application of the above-mentioned rule of apportionment between property owners would, in the opinion of the City Council, in particular cases be unjust or unequal, it shall be the duty of the said Council to assess and apportion said cost in such manner as it may deem just and equitable, having in view the special benefits in enhanced value to be received by each owner of such property, the equities of owners, and the adjustment of such apportionment, so as to produce a substantial equality of benefits received by and burdens imposed upon such owners.

That no such assessment shall be made against any owner of abutting property, if any, until after the notice and hearing provided by law, and no assessment shall be made against an owner of abutting property in excess of the benefits to such property in enhanced value thereof by means of such improvements.

That the contractor shall be paid for the work performed under the specifications, upon monthly estimates to be prepared by the Director of the Department of Public Works. That there shall be deducted as a retainage fee, five (5%) percent of such monthly estimates, to be held by the City of Dallas until the contract is performed and executed to the satisfaction of the Director of the Department of Public Works. The monthly estimates shall be paid on or before the 10th day of the next succeeding month for the work performed during the previous month.

## **SECTION 1.** (continued)

For that part of the cost of the improvements that shall be determined to be levied against the owners of abutting property and their property shall be levied by assessment as herein provided, and said improvements may further be secured by Mechanic's Liens to be executed in favor of the City of Dallas, provided by law in accordance with the terms and provisions of this resolution. Paving certificates evidencing the assessment shall be issued in favor of the City of Dallas for the amount of the assessment, whether the property owners have executed Mechanic's Liens to secure the payment or not, and shall be payable for the use and benefit of the Revolving Fund established for the purpose of financing paving improvements.

That the Director of the Department of Public Works is hereby directed to prepare at once the specifications and an estimate of the cost of such improvements and file the same with the City Council for the hereinabove described pavement and improvements. That in the specifications prepared, provision shall be made to require all contractors to give such bonds as may be necessary or as required by law.

That such specifications shall require the bidder to make a bid upon the type of improvements above described, with such bonds as may be required.

That the specifications shall also state the amounts of the required bonds, as well as the method by which it is proposed to pay the cost of said improvements, said method being in accordance with this resolution.

**SECTION 2.** That the City Council, in initiating this proceeding, is acting under the terms and provisions of the Act passed at the First Called Session of the Fortieth Legislature of the State of Texas, and known as Chapter 106 of the Acts of said Session, together with any amendments thereto, now shown as Texas Transportation Code Annotated Sections 311 and 313 (Vernon's 1996), which said law, as an alternative method for the construction of street improvements in the City of Dallas, Texas, has been adopted and made a part of the Charter of said City, being Chapter XX of said Charter.

**SECTION 3.** That this resolution shall take effect immediately from and after its passage in accordance with the provisions of the Charter of the City of Dallas, and it is accordingly so resolved.

### NOTICE OF ASSESSMENT PROCEEDINGS AND LIEN UPON ABUTTING PROPERTY

NOTICE is hereby given that the Governing Bo	dy of the City of Dallas, in the County of
Dallas, in the State of Texas, by Resolution No.	dated
has ordered and directed that the following stre	et in said City be improved, to wit:

## Gardenview Drive from Alto Garden Drive to Loma Garden Avenue

### **West Side of Street**

Subdivision	<u>Block</u>	Lot (s)
Dallas Gardens	F/6301	E 175' LT 24
Dallas Gardens	F/6301	E PT LT 23
Dallas Gardens	F/6301	22
Dallas Gardens	F/6301	21
Dallas Gardens	F/6301	LT 20 & S ½ LT 19
Dallas Gardens	F/6301	LT 18 & N ½ LT 19
Dallas Gardens	F/6301	LT 17 & PT LT 16
Dallas Gardens	F/6301	LT 15 & N ½ LT 16
Dallas Gardens	F/6301	13 & 14

## **East Side of Street**

<u>Block</u>	<u>Lot (s)</u>
0/2224	4.0.0
G/6301	1 & 2
G/6301	3 & 4
G/6301	LT 5 & N ½ LT 6
G/6301	PT LT 6 & 7
G/6301	LT 8 & N ½ LT 9
G/6301	S 25' LT 9 & ALL 10
G/6301	11
G/6301	12
	G/6301 G/6301 G/6301 G/6301 G/6301 G/6301

In case of conflict between numbers and street names and limits, street names will govern. A portion of the cost of such improvements is to be specially assessed as a lien upon property abutting thereon.

	City of Dallas, Texas
	Ву
	City Secretary
(File in Deed of Trust Records)	

April 25, 2018

**WHEREAS**, the City Council of the City of Dallas is of the opinion that it is necessary to levy an assessment against the property and the owners thereof abutting upon the following:

### Gardenview Drive from Alto Garden Drive to Loma Garden Avenue

for a part of the cost of improving said <u>street</u>, fixing a time for the hearing of the owners of said property concerning the same, and directing the City to give notice of said hearing, as required by law; and

**WHEREAS**, the City Council has heretofore, by resolution, ordered the improvement of the <u>street</u> enumerated above, by paving said <u>street</u> from curb to curb with 6-inch thick 4000-pounds per square inch reinforced concrete pavement; with 6-inch thick lime stabilization base course; with 6-inch high integral curbs; with 6-inch thick reinforced concrete drive approaches; with 4-inch thick reinforced concrete sidewalks 4-feet wide so that the roadway shall be 26-feet in width; and

Any existing permanent improvements in place, meeting these specifications, or which can be utilized, shall be left in place, if any, and corresponding credits to the property owners shall be allowed on the assessments; and

**WHEREAS**, the Director of the Department of Public Works of the City of Dallas has, in accordance with the law, filed his report with the City Council, and the property owners, in the cost thereof, together with the names of the owners and the description of said property, and the work to be done adjacent thereto, and the amounts proposed to be assessed against each lot or parcel and its owners and all other matters required by the applicable law.

Now, Therefore,

## BE IT RESOLVED BY THE CITY COUNCIL OF THE CITY OF DALLAS:

**SECTION 1.** That the report or statement filed by the Director of the Department of Public Works having been duly examined, is hereby approved.

**SECTION 2.** That it is hereby found and determined that the cost of improvements on the hereinafter described <u>street</u>, with the amount or amounts per front foot proposed to be assessed for such improvements against abutting property and the owners thereof, are as follows, to wit:

## **SECTION 2.** (continued)

### Gardenview Drive from Alto Garden Drive to Loma Garden Avenue

shall be improved from curb to curb with 6-inch thick 4000-pounds per square inch reinforced concrete pavement; with 6-inch thick lime stabilization base course; with 6-inch high integral curbs; with 6-inch thick reinforced concrete drive approaches; with 4-inch thick reinforced concrete sidewalks 4-feet wide so that the roadway shall be 26-feet in width; and

The estimated cost of the improvements is \$1,434,420.00 (est.)

- a. The estimated rate per square yard to be assessed against abutting property and the owners thereof for concrete drive approaches is \$66.37/S.Y.
- b. The estimated rate per front foot to be assessed against abutting property and the owners thereof for pavement improvements is as follows:

## Where Property Classification is WSR-I (Residential)

The rate for 6-inch thick reinforced concrete pavement 13.5-feet wide with curb: \$114.75/L.F.

The rate for 4-inch thick reinforced concrete sidewalk is: \$11.90/L.F.

All assessments, however, are to be made and levied by the City Council as it may deem just and equitable, having in view the special benefits in enhanced value to be received by such parcels of property and owners thereof, the equities of such owners, and the adjustment of the apportionment of the cost of improvements so as to produce a substantial equality of benefits received and burdens imposed.

**SECTION 3.** That a hearing shall be given to said owners of abutting property, or their agents or attorneys and all persons interested in said matter, as to the amount to be assessed against each owner and his abutting property and railways and street railways and as to the benefits to said property by reason of said improvement, or any other matter of thing in connection therewith, which hearing shall be held in the Council Chamber of the City Hall of the City of Dallas, County of Dallas, on the **13th** day of **June**, A.D. **2018**, at **1:00** O'clock P.M., at which time all the said owners, their agents or attorneys or other interested persons are notified to appear and be heard, and at said hearing said owners and other persons may appear, by counsel or in person, and may offer evidence, and said hearing shall be adjourned from day to day until fully accomplished.

## **SECTION 3.** (continued)

That the City shall give notice of the time and place of such hearing and of other matters and facts in accordance with the terms of provisions of the Act passed at the First called session of the Fortieth Legislature of the State of Texas, and known as:

Chapter 106 of the Acts of said session, together with any amendments thereto, now shown as Texas Transportation Code Annotated Section 311 and 313 (Vernon's 1996), which said law, as an alternative method for the construction of street improvements in the City of Dallas, Texas, has been adopted and made a part of the charter of said City, being Chapter XX of said Charter. Said notice shall be by advertisement inserted at least three times in a newspaper published in the City of Dallas, Texas, the first publication to be made at least twenty-one (21) days before the date of said hearing. Said notice shall comply with and be in accordance with the terms and provisions of said Act.

That the City shall give additional written notice of said hearing by mailing to said owners a copy of said notice deposited in the Post Office at Dallas, Texas, at least fourteen (14) days prior to the date of said hearing, provided however, that any failure of the property owners to receive said notice, shall not invalidate these proceedings.

**SECTION 4.** That this resolution shall take effect immediately from and after its passage in accordance with the provisions of the Charter of the City of Dallas, and it is accordingly so resolved.

### April 25, 2018

## TO THE CITY COUNCIL OF THE CITY OF DALLAS, TEXAS

As requested by your Honorable Body, the undersigned has prepared plans and specifications for the improvements of **Gardenview Drive from Alto Garden Drive to Loma Garden Avenue**. That said <u>street</u> shall be paved from curb to curb with 6-inch thick 4000-pounds per square inch reinforced concrete pavement; with 6-inch thick lime stabilization base course; with 6-inch high integral curbs; with 6-inch thick reinforced concrete drive approaches; with 4-inch thick reinforced concrete sidewalks 4-feet wide so that the roadway shall be 26-feet in width; and with estimates of the cost of improving the street as listed thereon, together with the proposed assessments, a part of the cost to be made against the abutting properties and the property owners, and part of the cost to be paid by the City. The report of these improvements is as follows:

### Gardenview Drive from Alto Garden Drive to Loma Garden Avenue

Total Property Owners' Cost – Assessments		\$145,713.71
Total Estimated City of Dallas' Cost - Paving	\$952,956.29	
Total Estimated City of Dallas' Cost - Drainage	\$150,320.00	
Total Estimated Water Utilities Department Cost Water Main Improvements	\$185,430.00	
Total Estimated City of Dallas' Cost		\$1,288,706.29
Total Estimated Cost of Improvements		\$1,434,420.00

### Gardenview Drive from Alto Garden Drive to Loma Garden Avenue

Total Property Owners' Cost – Assessments		\$145,713.71
Total Estimated City of Dallas' Cost - Paving	\$952,956.29	
Total Estimated City of Dallas' Cost - Drainage	\$150,320.00	
Total Estimated Water Utilities Department Cost Water Main Improvements	\$185,430.00	
Total Estimated City of Dallas' Cost		\$1,288,706.29
Total Estimated Cost of Improvements		\$1,434,420.00

The Director of the Department of Public Works reports that representatives of this Department have studied the actual existing conditions on this street, and found that the existing roadway have a narrow asphalt surface with shallow earth ditches; which have accessibility and drainage issues. Taking this into consideration, plans and specifications have been prepared for these improvements. We believe that this paving will improve the properties abutting on said street, and the proposed assessment is equitable for the enhancement value achieved on the abutting properties. Final determination of assessments will be made based on analysis of enhancement.

Respectfully submitted,

Director, Department of Public Works

GARDENVIEW DRIVE FROM ALTO GARDEN DRIVE TO LOMA GARDEN AVENUE SHALL BE PAVED FROM CURB TO CURB WITH 6-INCH THICKNESS 4000-POUNDS PER SQUARE INCH REINFORCED CONCRETE PAVEMENT; WITH 6-INCH LIME STABILIZATION BASE COURSE; WITH 6-INCH HIGH INTEGRAL CURBS; WITH 6-INCH THICKNESS REINFORCED CONCRETE DRIVE APPROACH; WITH 4-INCH THICKNESS REINFORCED CONCRETE SIDEWALKS 4-FEET WIDE SO THAT THE ROADWAY SHALL BE 26-FEET IN WIDTH

OWNER	LOT(S)	BLOCK	FRONTAGE	RATE	AMOUNT	TOTAL ASSESSMENT
WEST SIDE OF STREET		DALLAS	S GARDENS			
GUADALUPE J VILLELA 1103 GARDENVIEW DRIVE DALLAS, TEXAS 75217	E 175' LT 24	F/6301	37 FT PVMT 37 FT WALK	\$114.75 \$11.90	\$4,245.75 \$440.30	
EFRAIN RODRIGUEZ & LUZ MARIA CORPUS 1107 GARDENVIEW DRIVE DALLAS, TEXAS 75217	E PT LT 23	F/6301	50 FT PVMT 36 FT WALK 15.2 SY DR (10'Wide)	\$114.75 \$11.90 \$66.37	\$5,737.50 \$428.40 \$1,008.82	)
ANGELA ALMARAZ & MARTHA MOLINA 1115 GARDENVIEW DRIVE DALLAS, TEXAS 75217	22 1111 Gardenview Drive	F/6301	49 FT PVMT 37 FT WALK 17.7 SY DR (12'Wide)	\$114.75 \$11.90 \$66.37	\$5,622.75 \$440.30 \$1,174.75	)
MARTHA MOLINA 1115 GARDENVIEW DRIVE DALLAS, TEXAS 75217	21	F/6301	50 FT PVMT 24 FT WALK 12 FT DRIVE	\$114.75 \$11.90 No Cost	\$5,737.50 \$285.60 \$0.00	)
ELIAS & MARIA D RODRIGUEZ 1119 GARDENVIEW DRIVE DALLAS, TEXAS 75217	LT 20 & S 1/2 LT 19	F/6301	74 FT PVMT 58 FT WALK 16 FT DRIVE	\$114.75 No Cost No Cost		)
NICANOR & ELIZABETH ALMENDAREZ 1123 GARDENVIEW DRIVE DALLAS, TEXAS 75217	LT 18 & N 1/2 LT 19	F/6301	73 FT PVMT 30 FT WALK 17 FT DRIVE	\$114.75 \$11.90 No Cost	\$8,376.75 \$357.00 \$0.00	)

GARDENVIEW DRIVE FROM ALTO GARDEN DRIVE TO LOMA GARDEN AVENUE SHALL BE PAVED FROM CURB TO CURB WITH 6-INCH THICKNESS 4000-POUNDS PER SQUARE INCH REINFORCED CONCRETE PAVEMENT; WITH 6-INCH LIME STABILIZATION BASE COURSE; WITH 6-INCH HIGH INTEGRAL CURBS; WITH 6-INCH THICKNESS REINFORCED CONCRETE DRIVE APPROACH; WITH 4-INCH THICKNESS REINFORCED CONCRETE SIDEWALKS 4-FEET WIDE SO THAT THE ROADWAY SHALL BE 26-FEET IN WIDTH

OWNER	LOT(S)	BLOCK	FRONTAGE	RATE	AMOUNT	TOTAL ASSESSMENT		
DALLAS GARDENS								
RAFAEL & ROSE OREGON 1127 GARDENVIEW DRIVE DALLAS, TEXAS 75217	LT 17 & PT LT 16	F/6301	75 FT PVMT 65 FT WALK 13.9 SY DR (10'Wide)	\$114.75 No Cost \$66.37	\$8,606.25 \$0.00 \$922.54			
AGUSTIN & AURELIA BASURTO 1135 GARDENVIEW DRIVE DALLAS, TEXAS 75217	LT 15 & N 1/2 LT 16	F/6301	74 FT PVMT 52 FT WALK 13.9 SY DR (10'Wide) 12.4 SY DR (12'Wide)		\$8,491.50 \$0.00 \$922.54 \$822.99			
ROGER L PARENT 1143 GARDENVIEW DRIVE DALLAS, TEXAS 75217	13 & 14	F/6301	88 FT PVMT 76 FT WALK 12 FT DRIVE	\$114.75 No Cost No Cost	\$10,098.00 \$0.00 \$0.00	\$10,098.00		
EAST SIDE OF STREET								
GEMACK INCORPORATED 204 LAURA LANE GRAND PRAIRIE, TEXAS 75052	1 & 2 1142 Gardenview Drive	G/6301	86 FT PVMT 86 FT WALK	\$114.75 \$11.90	\$9,868.50 \$1,023.40	\$10,891.90		
AMADOR GARCIA SALCEDO 1134 GARDENVIEW DRIVE DALLAS, TEXAS 75217	3 & 4	G/6301	99 FT PVMT 84 FT WALK 15 FT DRIVE	\$114.75 No Cost No Cost	\$11,360.25 \$0.00 \$0.00			
HEATHER A MCPHERSON & MARK DEXTER 6205 SCOTTSBORO LANE GARLAND, TEXAS 75044	LT 5 & N 1/2 LT 6 1126 Gardenview Drive	G/6301	74 FT PVMT 64 FT WALK 10.8 SY DR (10'Wide)	\$114.75 No Cost \$66.37	\$8,491.50 \$0.00 \$716.80			

GARDENVIEW DRIVE FROM ALTO GARDEN DRIVE TO LOMA GARDEN AVENUE SHALL BE PAVED FROM CURB TO CURB WITH 6-INCH THICKNESS 4000-POUNDS PER SQUARE INCH REINFORCED CONCRETE PAVEMENT; WITH 6-INCH LIME STABILIZATION BASE COURSE; WITH 6-INCH HIGH INTEGRAL CURBS; WITH 6-INCH THICKNESS REINFORCED CONCRETE DRIVE APPROACH; WITH 4-INCH THICKNESS REINFORCED CONCRETE SIDEWALKS 4-FEET WIDE SO THAT THE ROADWAY SHALL BE 26-FEET IN WIDTH

OWNER	LOT(S)	BLOCK	FRONTAGE	RATE	AMOUNT	TOTAL ASSESSMENT
		DALLAS	S GARDENS			
ADELFA J SALAZAR 1122 GARDENVIEW DRIVE DALLAS, TEXAS 75217	PT LT 6 & 7	G/6301	75 FT PVMT 55 FT WALK 18.7 SY DR (20'Wide)	\$114.75 \$11.90 \$66.37	\$8,606.25 \$654.50 \$1,241.12	)
ISAIA RODRIGUEZ 1118 GARDENVIEW DRIVE DALLAS, TEXAS 75217	LT 8 & N 1/2 LT 9	G/6301	75 FT PVMT 65 FT WALK 10.8 SY DR (10'Wide) 23.2 SY DR (14'Wide)		\$8,606.25 \$0.00 \$716.80 \$1,539.78	) 
BARBARA K CLARK 1114 GARDENVIEW DRIVE DALLAS, TEXAS 75217	S 25' LT 9 & ALL 10	G/6301	73 FT PVMT 50 FT WALK 13 FT DRIVE 15.2 SY DR (10'Wide)	\$114.75 \$11.90 No Cost \$66.37	\$8,376.75 \$595.00 \$0.00 \$1,008.82	) )
RAUL TREJO 1106 GARDENVIEW DRIVE DALLAS, TEXAS 75217	11	G/6301	49 FT PVMT 22 FT WALK 27 FT DRIVE	\$114.75 \$11.90 No Cost	\$5,622.75 \$261.80 \$0.00	)
ALFONSO VAZQUEZ 1102 GARDENVIEW DRIVE DALLAS, TEXAS 75217	12	G/6301	38 FT PVMT 38 FT WALK	\$114.75 \$11.90	\$4,360.50 \$452.20	

#### **AGENDA ITEM #11**

STRATEGIC Mobility Solutions, Infrastructure, and Sustainability

PRIORITY:

AGENDA DATE: April 25, 2018

COUNCIL DISTRICT(S): All

**DEPARTMENT:** Department of Public Works

Housing & Neighborhood Revitalization

CMO: Majed Al-Ghafry, 670-3302

Raquel Favela, 670-3309

MAPSCO: Various

\_\_\_\_\_

#### **SUBJECT**

Authorize an increase to the twenty-four month contract with Ragle Inc. for sidewalk and barrier-free ramp installation paving services contract No. 2 for the sidewalk replacement and barrier-free ramp program to extend the term of the contract for an additional twelve months - Not to exceed \$798,850, from \$3,198,230 to \$3,997,080 - Financing: 2017-18 Community Development Block Grant Funds (\$547,586) and 2017 Bond Funds (\$251,264)

#### **BACKGROUND**

On May 25, 2016, City Council authorized a twenty-four month sidewalk and barrier-free ramp installation paving services contract No. 2 and water and wastewater adjustments at various locations throughout the city by Resolution No. 16-0808.

This action will authorize an increase to extend the existing twenty-four month contract with Ragle Inc. for an additional twelve months to continue providing sidewalk and barrier-free ramp installation paving services for the sidewalk replacement and barrier-free ramp program. The extension is granted due to the contractor's outstanding performance and the agreement to continue using the original contract bid rates. This change order will authorize additional time to continue the installation of barrier-free ramps. Installation of barrier-free ramps throughout the city is required in order to be in compliance with the Americans with Disabilities Act. Sidewalk projects at various locations throughout the city will also be implemented through this contract with funding provided in the 2017-18 Community Development Block Grant Funds and 2017 Bond Funds.

#### **ESTIMATED SCHEDULE OF PROJECT**

Begin Construction June 2018 Complete Construction June 2019

#### PRIOR ACTION/REVIEW (COUNCIL, BOARDS, COMMISSIONS)

On May 25, 2016, City Council authorized a twenty-four month sidewalk and barrier-free ramp installation paving services contract No. 2 and water and wastewater adjustments at various locations throughout the city by Resolution No. 16-0808.

Information about this item will be provided to the Mobility Solutions, Infrastructure, and Sustainability Committee on April 23, 2018.

#### **FISCAL INFORMATION**

2017-18 Community Development Block Grant Funds - \$547,585.83 2017 Bond Funds - \$251,264.17

Construction Contract \$3,198,230.00 Change Order No. 1 (this action) \$798,850.00

Total Project Cost \$3,997,080.00

#### M/WBE INFORMATION

In accordance with the City's Business Inclusion and Development Plan adopted on October 22, 2008, by Resolution No. 08-2826, as amended, the M/WBE participation on this contract is as follows:

<b>Contract Amount</b>	<u>Category</u>	M/WBE Goal	<u>M/WBE %</u>	M/WBE \$
\$798.850.00	Construction	25.00%	2.44%	\$15.000.00

- Change Order No. 1 2.44% M/WBE participation
- This Change Order does not meet the M/WBE goal of 25.00%
- The Overall M/WBE participation is 19.13%. However, the pending M/WBE participation after the M/WBE certification renewal will be 25.04%

#### OWNER

#### Ragle Inc.

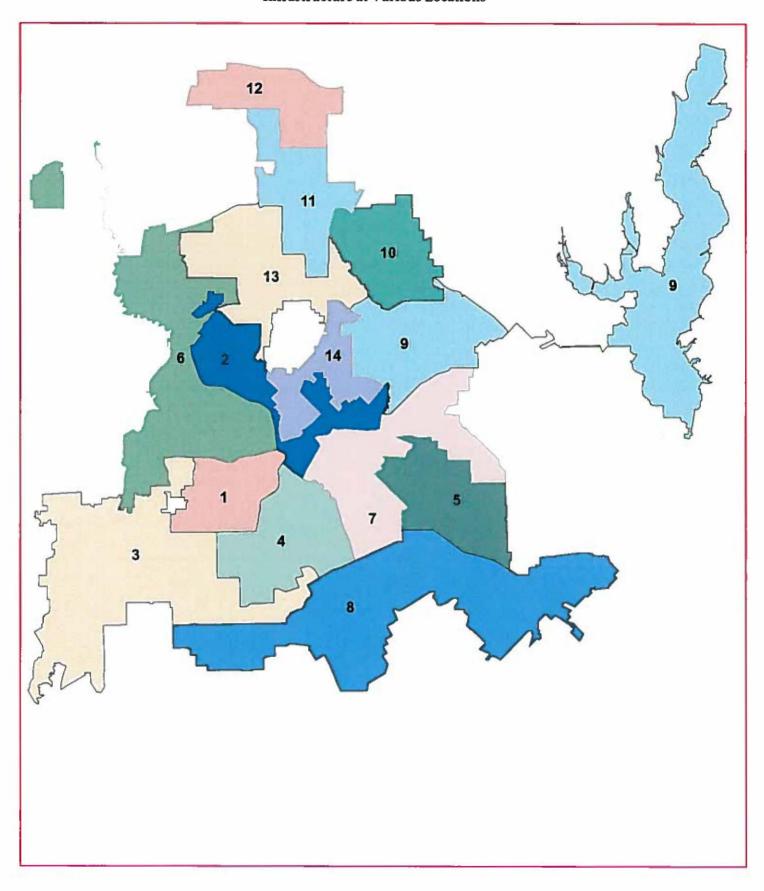
Troy Ragle, Vice President

#### <u>MAP</u>

Attached

#### PAVING SERVICES CONTRACT

Infrastructure at Various Locations



**WHEREAS**, on May 25, 2016, City Council authorized a twenty-four month sidewalk and barrier-free ramp installation paving services contract No. 2 and water and wastewater adjustments at various locations throughout the city, in an amount not to exceed \$3,198,230.00, by Resolution No. 16-0808; and

**WHEREAS**, it is now recommended to authorize Change Order No. 1 with Ragle Inc. to extend the contract an additional twelve months from the original twenty-four month contract due to the contractor's outstanding performance and the agreement to continue using the original contract bid rates, in an amount not to exceed \$798,850.00, increasing the contract amount from \$3,198,230.00 to \$3,997,080.00.

Now, Therefore,

#### BE IT RESOLVED BY THE CITY COUNCIL OF THE CITY OF DALLAS:

**SECTION 1.** That an increase in the contract with Ragle Inc. (Change Order No. 1) is authorized for the sidewalk and barrier-free ramp installation paving services contract No. 2, in an amount not to exceed \$798,850.00, increasing the contract amount from \$3,198,230.00 to \$3,997,080.00.

**SECTION 2.** That the Chief Financial Officer is hereby authorized to disburse funds in an amount not to exceed \$798,850.00 to Ragle Inc. from Master Agreement Service Contract No. MASCPBWH2016RAGLEINC, Vendor VC14110 (includes FY 2017-18 Community Development Block Grant Funds from Fund CD17, Department HOU, Unit 224B, Object 4530, Amount \$547,585.83).

**SECTION 3.** That this contract is designated as Contract No. PBW-2016-00000533.

**SECTION 4.** That this resolution shall take effect immediately from and after its passage in accordance with the provisions of the Charter of the City of Dallas, and it is accordingly so resolved.

#### **AGENDA ITEM #12**

STRATEGIC Mobility Solutions, Infrastructure, and Sustainability

PRIORITY:

AGENDA DATE: April 25, 2018

COUNCIL DISTRICT(S): 11

**DEPARTMENT:** Department of Sustainable Development and Construction

Water Utilities Department

CMO: Majed Al-Ghafry, 670-3302

MAPSCO: 14V

#### **SUBJECT**

Authorize acquisition from Teachers Insurance and Annuity Association of America, of a wastewater easement of approximately 5,637 square feet of land located near the intersection of Dallas North Tollway and Lyndon B. Johnson Freeway for the installation of a 24-inch wastewater interceptor designed under the Easement east of Inwood Road from south of Harvest Hill Road to Interstate Highway 635 (LBJ Freeway) Project - Not to exceed \$50,000 (\$47,915, plus closing costs and title expenses not to exceed \$2,085) - Financing: Water Utilities Capital Improvement Funds

#### **BACKGROUND**

This item authorizes the acquisition from Teachers Insurance and Annuity Association of America, of a wastewater easement of approximately 5,637 square feet of land located near the intersection of Dallas North Tollway and Lyndon B. Johnson Freeway for the installation of a 24-inch wastewater interceptor designed under the Easement east of Inwood Road from south of Harvest Hill Road to Interstate Highway 635 (LBJ Freeway) Project. This easement allows for the installation of a new 24-inch diameter wastewater interceptor that provides additional capacity to address growth in the Bachman II wastewater basin. This project will consist of approximately 12,000 linear foot of a new wastewater interceptor in which approximately 100 linear foot will be installed in this proposed easement area. The consideration is based on an independent appraisal.

#### PRIOR ACTION/REVIEW (COUNCIL, BOARDS, COMMISSIONS)

Information about this item will be provided to the Mobility Solutions, Infrastructure & Sustainability Committee on April 23, 2018.

#### **FISCAL INFORMATION**

Water Utilities Capital Improvement Funds - \$50,000 (\$47,915, plus closing costs and title expenses not to exceed \$2,085)

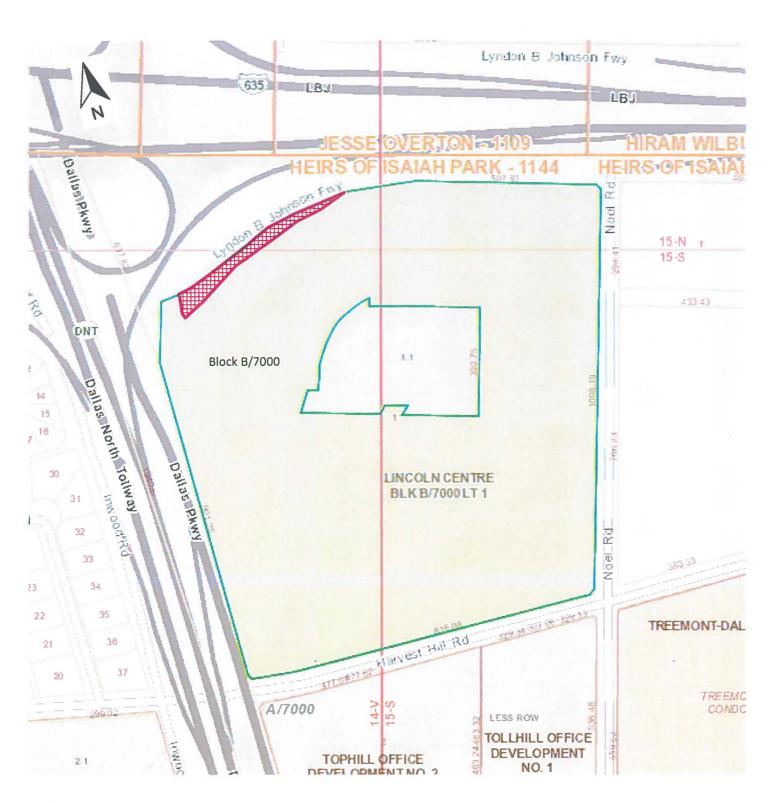
#### **OWNER**

**Teachers Insurance and Annuity Association of America** 

Erik Sobek, Director

#### **MAP**

Attached



### A RESOLUTION DETERMINING UPON THE NECESSITY OF ACQUIRING REAL PROPERTY AND AUTHORIZING ITS PURCHASE FOR PUBLIC USE.

**DEFINITIONS**: For the purposes of this resolution, the following definitions of terms shall apply:

"CITY": The City of Dallas

- "PROPERTY": Approximately 5,637 square feet of land located in Dallas County, Texas, and being the same property more particularly described in "Exhibit A", attached hereto and made a part hereof for all purposes, and any and all improvements, rights and appurtenances appertaining thereto.
- "PROJECT": Easement east of Inwood Road from south of Harvest Hill Road to Interstate Highway 635 (LBJ Freeway) Project
- "USE": The installation, use, and maintenance of a pipeline or lines for the transmission of wastewater together with such appurtenant facilities as may be necessary, provided, however, to the extent fee title to the PROPERTY is acquired, such title and the PROPERTY shall not be limited to or otherwise deemed restricted to the USE herein provided.
- "PROPERTY INTEREST": Easement subject to the exceptions, reservations, covenants, conditions and/or interests, if any, provided in the form instrument more particularly described in Exhibit "B" attached hereto and made a part hereof for all purposes.
- "OWNER": Teachers Insurance and Annuity Association of America, provided, however, that the term "OWNER" as used in this resolution means all persons having an ownership interest, regardless of whether those persons are actually named herein.

"PURCHASE AMOUNT": \$47,915

"CLOSING COSTS AND TITLE EXPENSES": Not to exceed \$2,085

"AUTHORIZED AMOUNT": Not to exceed \$50,000

#### BE IT RESOLVED BY THE CITY COUNCIL OF THE CITY OF DALLAS:

**SECTION 1.** That the USE of the PROPERTY for the PROJECT is a public use.

**SECTION 2.** That public necessity requires that CITY acquire the PROPERTY INTEREST in the PROPERTY for the PROJECT.

**SECTION 3.** That the City Manager, and/or the City Manager's designees, is hereby authorized and directed to consummate and accept the purchase, grant, and conveyance to CITY of the PROPERTY INTEREST in and to the PROPERTY pursuant to the conveyancing instrument substantially in the form described in Exhibit "B", attached hereto and made a part hereof for all purposes, and approved as to form by the City Attorney and to execute, deliver and receive such other usual and customary documents necessary, appropriate and convenient to consummating this transaction.

**SECTION 4.** That to the extent the PROPERTY is being purchased wholly or partly with bond proceeds CITY has obtained an independent appraisal of the PROPERTY'S market value.

**SECTION 5.** That OWNER has been provided with a copy of the Landowner's Bill of Rights as contemplated by applicable state statute.

**SECTION 6.** That in the event this acquisition closes, the Chief Financial Officer is hereby authorized and directed to draw a warrant in favor of the OWNER, or the then current owner of record, or the title company closing the transaction described herein in the PURCHASE AMOUNT and CLOSING COSTS AND TITLE EXPENSES payable out of Water Capital Improvement Fund, Fund 2116, Department DWU, Unit PS40, Activity MPSA, Program 717172, Object 4230, Encumbrance/Contract No. CX-DWU-2018-00005909. The PURCHASE AMOUNT, CLOSING COSTS and TITLE EXPENSES together shall not exceed the AUTHORIZED AMOUNT.

**SECTION 7.** That CITY is to have possession and/or use, as applicable, of the PROPERTY at closing; and CITY will pay any title expenses and closing costs. All costs and expenses described in this section shall be paid from the previously described funds.

**SECTION 8.** That this resolution shall take effect immediately from and after its passage in accordance with the provisions of the Charter of the City of Dallas, and it is accordingly so resolved.

APPROVED AS TO FORM: LARRY E. CASTO, City Attorney

Assistant City Attorney

## 5,637 SQUARE FEET (0.1294 ACRE) WASTEWATER EASEMENT LINCOLN CENTRE LOT 1, BLOCK B/7000

BEING 5,637 square feet (0.1294 of an acre) tract of land located in the Isaiah Park Survey, Abstract Number 1144, City of Dallas, Dallas County, Texas, and being a portion of Lot 1, Block B/7000 of Lincoln Centre, an addition to the City of Dallas, Dallas County, Texas, as shown on the plat recorded in Instrument Number 200900170014 of the Official Public Records of Dallas County, Texas (O.P.R.D.C.T.), also being part of a called 13.3675 acre tract of land described as "Tract One" in the Special Warranty Deed to Teachers Insurance and Annuity Association of America as recorded in Instrument Number 200503611720 O.P.R.D.C.T, said 5,637 square foot (0.1294 acre) tract of land being described more particularly by metes and bounds a follows:

COMMENCING at a 5/8 inch iron rod found (Controlling Monument) (CM) for the most southerly northwest corner of said Lot 1 and said "Tract One", being in the easterly right-of-way line of Dallas North Tollway (a variable width right-of-way) and the westerly line of a Permanent Drainage Channel Easement as recorded in Volume 67122, Page 1781 of the Deed Records of Dallas County, Texas (D.R.D.C.T.);

THENCE, NORTH 01°01'40" WEST, along easterly right-of-line of said Dallas North Tollway and the westerly line of said Lot 1 and said "Tract One", a distance of 170.49 feet to a 5/8 inch iron rod found for the most northerly northwest corner of said Lot 1 and said "Tract One", said point located at the intersection of the easterly right-of-way line of said Dallas North Tollway with the southerly right-of-way line of Interstate Highway No. 635 (IH-635), a variable width right-of-way as described in the deed to the State of Texas, a called 2.961 acre tract of land, as recorded in Volume 67122, Page 1781 D.R.D.C.T.;

THENCE, NORTH 66°37'00" EAST, along the common northerly line of said Lot 1 and said "Tract One", southerly line of said called 2.961 acre tract of land and southerly right-of-way line of said IH-635, a distance of 56.58 feet to a point for the northeast corner of a 12 foot wide Wastewater Easement as shown on said plat of Lincoln Centre, said point also being the POINT OF BEGINNING of the herein described tract of land,;

THENCE, NORTH 66°37'01" EAST, continuing along said common line, a distance of 39.31 feet to a 5/8 inch iron rod with yellow cap stamped "CRIADO" set for corner;

THENCE, NORTH 49°50'18" EAST, continuing along said common line, a distance of 149.97 feet to a TXDOT cap found for an angle point, said point being the southwesterly corner of a called 0.286 acre tract of land described in the deed to the State of Texas as right-of-way for said IH-635 as recorded in Instrument No. 201100072946, O.P.R.D.C.T;



# Exhibit A 5,637 SQUARE FEET (0.1294 ACRE) WASTEWATER EASEMENT LINCOLN CENTRE LOT 1, BLOCK B/7000

**THENCE**, NORTH 55°26'02" EAST, along southerly right-of-way line of said IH-635 and southerly line of said called 0.286 acre tract of land, a distance of 84.88 feet to a 5/8 inch iron rod with yellow cap stamped "CRIADO" set for the beginning of a curve to the right;

THENCE Northeasterly, continuing along said lines and the arc of said curve to the right, having a Radius of 803.47 feet, a Central Angle of 21°55'13", a Chord of 305.51 feet which bears NORTH 66°41'21" EAST, for an arc distance of 307.38 feet to a 5/8 inch iron rod with yellow cap stamped "CRIADO" set for corner, from which a TxDOT cap found bears northeasterly, along the arc of a curve to the right, having a Radius of 803.47 feet, a Central Angle of 06°29'43", a Chord of 91.03 feet which bears NORTH 80°53'46" EAST, an arc distance of 91.08 feet, and NORTH 84°08'37" EAST, a distance of 388.70 feet;

**THENCE**, over and across said Lot 1 and said "Tract One" the following courses and distances:

SOUTH 73°34'48" WEST, leaving said common line, a distance of 90.17 feet to an "X" set for an angle point;

SOUTH 62°38'56" WEST, a distance of 131.65 feet to an "X" set for corner;

SOUTH 55°50'50" WEST, a distance of 137.20 feet to a point for corner (unable to set);

SOUTH 52°56'53" WEST, a distance of 224.16 feet to a 5/8 inch iron rod with yellow cap stamped "CRIADO" set for corner in the easterly line of said 12 foot wide Wastewater Easement;

THENCE, NORTH 17°34'21" WEST, continuing over and across said Lot 1 and said "Tract One", and along the easterly line of said 12 foot wide Wastewater Easement, a distance of 17.51 feet to the POINT OF BEGINNING and containing 5,637 square feet or 0.1294 of an acre of land, more or less.

## 5,637 SQUARE FEET (0.1294 ACRE) WASTEWATER EASEMENT LINCOLN CENTRE LOT 1, BLOCK B/7000

A plat of same date accompanies this description.

Bearings are based on the State Plane Coordinate System, NAD 83 (2011) epoch 2010.00, Texas North Central Zone 4202. All distances and areas are surface and can be converted to grid by dividing by a scale factor of 1.000136506

I, Calvin E. Cock, III, a Registered Professional Land Surveyor, do hereby declare that this description and accompanying plat is true and correct to the best of my knowledge and belief and that the property described herein was determined by survey made on the ground under my direction and supervision.

11/14/17

Calvin E. Cock, III

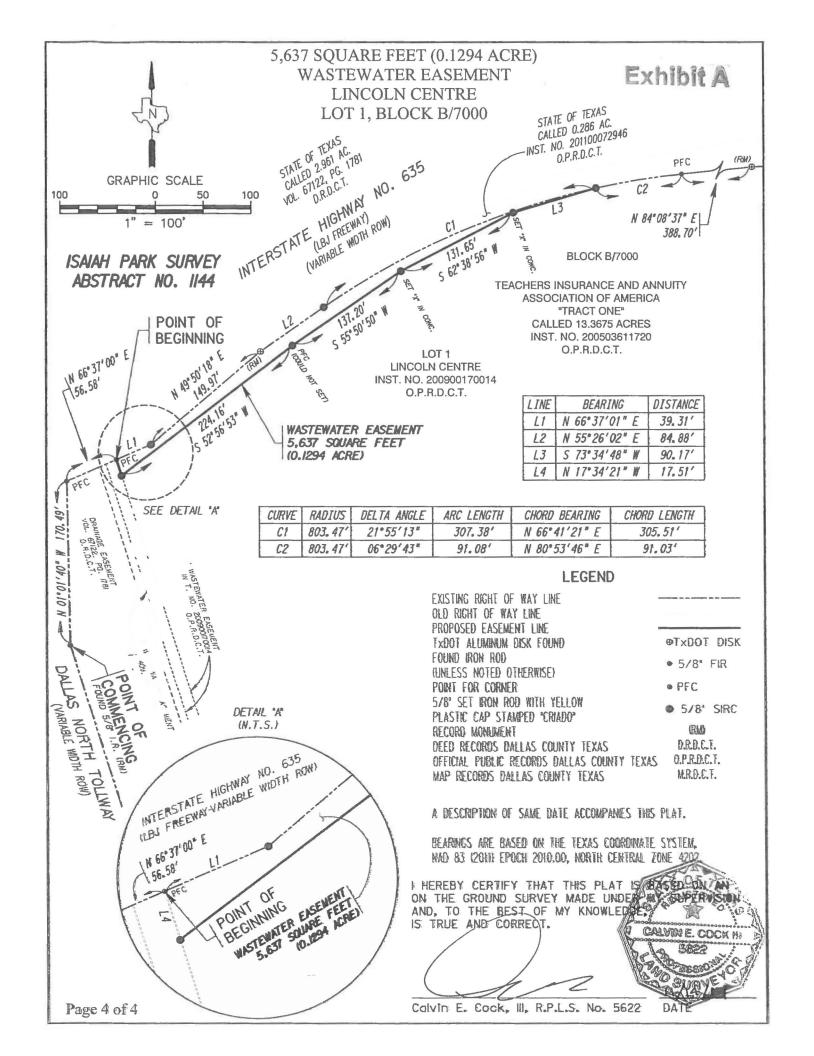
Registered Professional Land Surveyor No. 5622

Criado & Associates

4100 Spring Valley, Suite 1001

Dallas, Texas 75244

TBPLS Firm Registration No. 101633-00



### **EXHIBIT B**

#### WASTEWATER EASEMENT

THE STATE OF TEXAS §

§ KNOW ALL PERSONS BY THESE PRESENTS:

COUNTY OF DALLAS §

That Teachers Insurance and Annuity Association of America, a New York corporation (hereinafter called "Grantor" whether one or more natural persons or legal entities) of the County of \_\_\_\_\_\_, State of New York, for and in consideration of the sum of FORTY SEVEN THOUSAND NINE HUNDRED FIFTEEN AND 00/100 DOLLARS (\$47,915.00) to the undersigned in hand paid by the City of Dallas, 1500 Marilla Street, Dallas, Texas, 75201, a Texas municipal corporation (hereinafter called "City"), the receipt of which is hereby acknowledged and confessed, and the further benefits to be derived by the remaining property as a result of projected public improvements, has granted, sold and conveyed and does hereby grant, sell and convey unto City, its successors and assigns, an easement for the purpose of laying, constructing, maintaining, repairing and replacing a City wastewater main or mains and appurtenances and such additional main or mains and appurtenances as are needed in the future in, under, through, across and along all that certain lot, tract or parcel of land described in Exhibit A, attached hereto and made a part hereof by reference for all purposes.

The City is acquiring this property for the purpose of laying, constructing, maintaining, repairing and replacing a City wastewater main or mains and appurtenances, and such additional main or mains and appurtenances as are needed in the future, according to such plans and specifications as will, in City's opinion, best serve the public purpose. The payment of the purchase price shall be considered full and adequate compensation for the easement rights herein granted.

Should one or more of the Grantors herein be natural persons and not joined by their respective spouse, it is conclusively presumed that the land herein conveyed is not the residence or business homestead of such Grantor(s). Should one or more of the Grantors herein be a legal entity other than a natural person, it shall be conclusively presumed that the person signing on behalf of such a party has been duly and legally authorized to so sign and there shall be no necessity for a seal or attestation.

The City shall have all other rights and benefits necessary or convenient for the full enjoyment or use of the rights herein granted, including, but without limiting the same to, the right of ingress and egress over and across said property to and from said easement for the purpose of constructing, reconstructing, maintaining, inspecting or repairing said main or mains and appurtenances.

The City shall have the right to remove and keep removed from the permanent easement herein granted any and all structures, fences, trees, shrubs, growths or other obstructions which may endanger or interfere with the construction, reconstruction, maintenance, repair or operation of the said main or mains. (Grantor, its successors or assigns, shall not place or store any material upon, or cover, bury, pave over or otherwise obstruct any cleanout, valve, meter or manhole located within the herein described permanent easement.)

Grantor, its successors or assigns, shall not be permitted to plant trees or shrubs of any kind within the boundaries of the herein described permanent easement.

All expenses in the construction and maintenance of said main or mains and appurtenances shall be borne by the City. In the construction of said main or mains and appurtenances, should the City find it necessary to remove any improvements now on the above-described property, all of those expenses shall also be borne by the City. Upon completion of construction, all surplus excavation, debris, trash or litter resulting from construction shall be cleaned up and hauled off the premises, and the easement property, including any fences disturbed, shall be restored to its original contour and condition.

Nothing in this easement shall be construed as a waiver by the City of any connection charge or charges imposed by ordinance or Charter of the City of Dallas.

#### SPECIAL PROVISIONS: None

TO HAVE AND TO HOLD the above described easement, together with all and singular the rights and appurtenances thereto in anywise belonging unto City, its successors and assigns forever, and Grantor binds Grantor and Grantor's heirs, executors, administrators or successors, to Warrant and Forever Defend all and singular the said easement unto City, its successors and assigns, against every person whomsoever lawfully claiming, or to claim the same or any part thereof.

EXECUTED this	day of	www.destalii www.estaliii	,	*		
Teachers Insurance a	and Annuity Assoc	iation of Am	erica, a N	lew York	corpora	ation
Ву:		movies.				
By:Name, Title						
* * * *	* * * * *	* * *	* *	* *	* *	* *
STATE OF	1					,
This instrument was a by, of America, a New Yo	acknowledged before the corporation, on	ore me on th of Teachers behalf of sa	e da Insurance iid corpor	y of e and Ar ation.	nuity As	, 2018 ssociation
		Nota	ary Public	, State o	of	

After recording return to:
City of Dallas
Department of Sustainable Development and Construction
Real Estate Division
320 East Jefferson Boulevard, Room 203
Dallas, Texas 75203
attn: Shaun Davis

Wastewater Easement Log No. 45556

## 5,637 SQUARE FEET (0.1294 ACRE) WASTEWATER EASEMENT LINCOLN CENTRE LOT 1, BLOCK B/7000

BEING 5,637 square feet (0.1294 of an acre) tract of land located in the Isaiah Park Survey, Abstract Number 1144, City of Dallas, Dallas County, Texas, and being a portion of Lot 1, Block B/7000 of Lincoln Centre, an addition to the City of Dallas, Dallas County, Texas, as shown on the plat recorded in Instrument Number 200900170014 of the Official Public Records of Dallas County, Texas (O.P.R.D.C.T.), also being part of a called 13.3675 acre tract of land described as "Tract One" in the Special Warranty Deed to Teachers Insurance and Annuity Association of America as recorded in Instrument Number 200503611720 O.P.R.D.C.T, said 5,637 square foot (0.1294 acre) tract of land being described more particularly by metes and bounds a follows:

**COMMENCING** at a 5/8 inch iron rod found (Controlling Monument) (CM) for the most southerly northwest corner of said Lot 1 and said "Tract One", being in the easterly right-of-way line of Dallas North Tollway (a variable width right-of-way) and the westerly line of a Permanent Drainage Channel Easement as recorded in Volume 67122, Page 1781 of the Deed Records of Dallas County, Texas (D.R.D.C.T.);

**THENCE**, NORTH 01°01'40" WEST, along easterly right-of-line of said Dallas North Tollway and the westerly line of said Lot 1 and said "Tract One", a distance of 170.49 feet to a 5/8 inch iron rod found for the most northerly northwest corner of said Lot 1 and said "Tract One", said point located at the intersection of the easterly right-of-way line of said Dallas North Tollway with the southerly right-of-way line of Interstate Highway No. 635 (IH-635), a variable width right-of-way as described in the deed to the State of Texas, a called 2.961 acre tract of land, as recorded in Volume 67122, Page 1781 D.R.D.C.T.;

THENCE, NORTH 66°37'00" EAST, along the common northerly line of said Lot 1 and said "Tract One", southerly line of said called 2.961 acre tract of land and southerly right-of-way line of said IH-635, a distance of 56.58 feet to a point for the northeast corner of a 12 foot wide Wastewater Easement as shown on said plat of Lincoln Centre, said point also being the **POINT OF BEGINNING** of the herein described tract of land,;

**THENCE**, NORTH 66°37'01" EAST, continuing along said common line, a distance of 39.31 feet to a 5/8 inch iron rod with yellow cap stamped "CRIADO" set for corner;

**THENCE**, NORTH 49°50'18" EAST, continuing along said common line, a distance of 149.97 feet to a TXDOT cap found for an angle point, said point being the southwesterly corner of a called 0.286 acre tract of land described in the deed to the State of Texas as right-of-way for said IH-635 as recorded in Instrument No. 201100072946, O.P.R.D.C.T;



#### 5,637 SQUARE FEET (0.1294 ACRE) WASTEWATER EASEMENT LINCOLN CENTRE LOT 1, BLOCK B/7000

**THENCE**, NORTH 55°26'02" EAST, along southerly right-of-way line of said IH-635 and southerly line of said called 0.286 acre tract of land, a distance of 84.88 feet to a 5/8 inch iron rod with yellow cap stamped "CRIADO" set for the beginning of a curve to the right;

THENCE Northeasterly, continuing along said lines and the arc of said curve to the right, having a Radius of 803.47 feet, a Central Angle of 21°55'13", a Chord of 305.51 feet which bears NORTH 66°41'21" EAST, for an arc distance of 307.38 feet to a 5/8 inch iron rod with yellow cap stamped "CRIADO" set for corner, from which a TxDOT cap found bears northeasterly, along the arc of a curve to the right, having a Radius of 803.47 feet, a Central Angle of 06°29'43", a Chord of 91.03 feet which bears NORTH 80°53'46" EAST, an arc distance of 91.08 feet, and NORTH 84°08'37" EAST, a distance of 388.70 feet;

THENCE, over and across said Lot 1 and said "Tract One" the following courses and distances:

SOUTH 73°34'48" WEST, leaving said common line, a distance of 90.17 feet to an "X" set for an angle point;

SOUTH 62°38'56" WEST, a distance of 131.65 feet to an "X" set for corner;

SOUTH 55°50'50" WEST, a distance of 137.20 feet to a point for corner (unable to set);

SOUTH 52°56'53" WEST, a distance of 224.16 feet to a 5/8 inch iron rod with yellow cap stamped "CRIADO" set for corner in the easterly line of said 12 foot wide Wastewater Easement;

**THENCE**, NORTH 17°34'21" WEST, continuing over and across said Lot 1 and said "Tract One", and along the easterly line of said 12 foot wide Wastewater Easement, a distance of 17.51 feet to the **POINT OF BEGINNING** and containing 5,637 square feet or 0.1294 of an acre of land, more or less.

#### 5,637 SQUARE FEET (0.1294 ACRE) WASTEWATER EASEMENT LINCOLN CENTRE LOT 1, BLOCK B/7000

A plat of same date accompanies this description.

Bearings are based on the State Plane Coordinate System, NAD 83 (2011) epoch 2010.00, Texas North Central Zone 4202. All distances and areas are surface and can be converted to grid by dividing by a scale factor of 1.000136506

I, Calvin E. Cock, III, a Registered Professional Land Surveyor, do hereby declare that this description and accompanying plat is true and correct to the best of my knowledge and belief and that the property described herein was determined by survey made on the ground under my direction and supervision.

Calvin E. Cock, III

Registered Professional Land Surveyor No. 5622

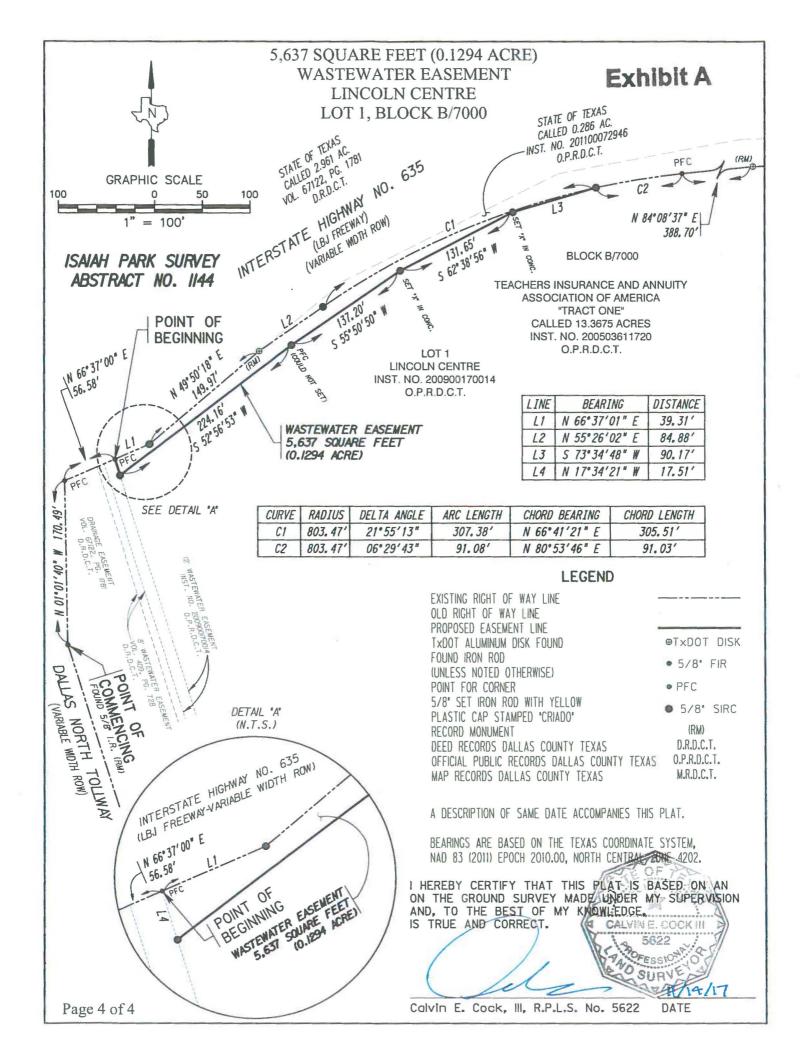
2 11/4/17

Criado & Associates

4100 Spring Valley, Suite 1001

Dallas, Texas 75244

TBPLS Firm Registration No. 101633-00



#### **AGENDA ITEM # 13**

STRATEGIC Mobility Solutions, Infrastructure, and Sustainability

PRIORITY:

AGENDA DATE: April 25, 2018

COUNCIL DISTRICT(S): 13

**DEPARTMENT:** Department of Sustainable Development and Construction

CMO: Majed Al-Ghafry, 670-3302

MAPSCO: 25X

#### **SUBJECT**

An ordinance granting renewal of a revocable license to Milan Ventures, Inc., for the use of approximately 820 square feet of land to maintain an existing subsurface grease trap under a portion of Weldon Howell Parkway right-of-way located near its intersection with Preston Road - Revenue: \$4,428 annually, plus the \$20 ordinance publication fee

#### **BACKGROUND**

This item grants renewal of a revocable license to Milan Ventures, Inc., for the use of approximately 820 square feet of land to maintain an existing subsurface grease trap under a portion of Weldon Howell Parkway right-of-way located near its intersection with Preston Road. This ordinance renews the rights previously granted by Ordinance No. 27868. The use of this area will not impede pedestrian or vehicular traffic.

The licensee will indemnify the City and carry general liability insurance naming the City as an additional insured.

#### PRIOR ACTION/REVIEW (COUNCIL, BOARDS, COMMISSIONS)

On May 12, 2010, City Council authorized a revocable license to Milan Ventures, Inc., for the use of approximately 820 square feet of land to maintain an existing subsurface grease trap under a portion of Weldon Howell Parkway right-of-way located near is intersection with Preston Road by Resolution No. 10-1227; Ordinance No. 27868.

Information about this item will be provided to the Mobility Solutions, Infrastructure & Sustainability Committee on April 23, 2018.

#### **FISCAL INFORMATION**

Revenue - \$4,428 annually, plus the \$20 ordinance publication fee

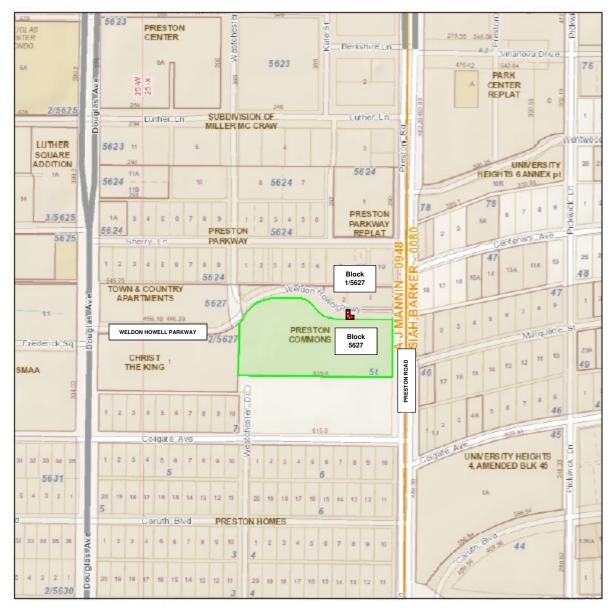
#### **OWNER**

Milan Ventures, Inc.

Richard Gussoni, President

#### <u>MAP</u>

Attached



This product is for informational purposes only and may not have been prepared for or be suitable for legal, engineering, or surveying purposes. It does not represent an on-the-ground survey and represents only the approximate relative location of property boundaries.





SUBSURFACE LICENSE AREA

O	RI	<b>NIC</b>	A	NCE	NO.	

An ordinance granting renewal of a revocable license to Milan Ventures, Inc. to occupy, maintain and utilize a portion of Weldon Howell Parkway right-of-way located near the intersection of Weldon Howell Parkway and Preston Road adjacent to City Block 5627 within the limits hereinafter more fully described, for the purpose of maintaining a subsurface grease trap; providing for the terms and conditions of this license; providing for the annual compensation to be paid to the City of Dallas; providing for payment of the publication fee; and providing an effective date of this license and ordinance.

#### 000000

**WHEREAS,** on May 12, 2010, the City Council of the City of Dallas passed Ordinance No. 27868, thereby granting Milan Ventures, Inc. the right, privilege and franchise to utilize a portion of Weldon Howell Parkway right-of-way for the maintenance and use of a subsurface grease trap; and

WHEREAS, the rights granted by said ordinance have expired; and

**WHEREAS,** Milan Ventures, Inc. has requested renewal of the rights granted by said ordinance; and

**WHEREAS**, the City Council of the City of Dallas is of the opinion that a license should be granted to Milan Ventures, Inc. to continue to use this public property for said purpose, subject to the conditions hereinafter more fully set out.

Now, Therefore,

#### BE IT ORDAINED BY THE CITY COUNCIL OF THE CITY OF DALLAS:

**SECTION 1.** That a revocable license, hereinafter referred to as "license", subject to the restrictions and conditions of this ordinance, is hereby granted to Milan Ventures, Inc., a Texas corporation, its successors and assigns, hereinafter referred to as **GRANTEE**, to occupy, maintain and utilize for the purpose set out hereinbelow the tract of land described in Exhibit A, hereinafter referred to as "licensed area", which is attached hereto and made a part hereof.

**SECTION 2.** That this license is granted for a term of three (3) years, unless sooner terminated according to other terms and provisions herein contained.

SECTION 3. That for and in monetary consideration of FOUR THOUSAND FOUR HUNDRED TWENTY-EIGHT (\$4,428.00) AND NO/DOLLARS annually for the license herein granted, following the effective date of ordinance, said sum to become due and payable on the 2nd day of January each year, in advance, during the term hereof; provided, however, that the first payment due hereunder in the sum of FOUR THOUSAND FOUR HUNDRED TWENTY-EIGHT (\$4,428.00) AND NO/DOLLARS shall be paid prior to the final passage of this ordinance and shall cover the consideration for 2018. Such consideration shall be in addition to and exclusive of any other taxes or special assessments required by law to be paid by GRANTEE. Should GRANTEE fail to pay the above stated annual fee within sixty (60) days of the due date, the Director of Sustainable Development and Construction, or his designee, may terminate this license. All sums payable to the City of Dallas hereunder shall be paid to the City Financial Officer of the City of Dallas and deposited in the General Fund, Fund 0001, Department DEV, Unit 1181, Revenue Code 8200. In the event GRANTEE's check for the license fee is dishonored, **GRANTEE** shall pay to the City a processing fee of \$25.00 for each dishonored check. Additionally, all monies owed to the City under this license shall be subject to the assessment of interest at a rate of 10 percent a year from the day after any monies become due until it is paid in full, in accordance with Section 2-1.1 of the Dallas City Code.

**SECTION 4.** That the licensed area shall be used by **GRANTEE** for the following purpose under the direction of the Director of Sustainable Development and Construction of the City of Dallas: maintenance of a subsurface grease trap.

**SECTION 5.** That this license is subject to the provisions set forth in Exhibit B, attached hereto and made a part hereof.

**SECTION 6.** That this license is nonexclusive and is made expressly subject and subordinate to the right of the City to use the licensed area for any public purpose. The Governing Body of the City of Dallas reserves the right to terminate and cancel this license, at will, by resolution duly passed by said Governing Body. Upon termination, all rights granted hereunder shall thereupon be considered fully terminated and cancelled and the City of Dallas shall not be held liable by reason thereof. Said resolution shall be

#### **SECTION 3.** (continued)

final and shall not be subject to review by the Courts. **GRANTEE** shall have the right of cancellation upon giving the City of Dallas sixty (60) days written notice of its intention to cancel. In the event of either termination or cancellation by the City or **GRANTEE**, as the case may be, this license shall become null and void and **GRANTEE** or anyone claiming any rights under this instrument shall remove any improvements and encroachments from the licensed area at **GRANTEE's** expense. Failure to do so shall subject **GRANTEE** to the provisions contained in Exhibit B, Subsection (a). All work shall be done at the sole cost of **GRANTEE** and to the satisfaction of the Director of Sustainable Development and Construction.

**SECTION 7.** That the license is subject to the following conditions, terms and reservations:

- (a) **GRANTEE** shall obtain a right-of-way permit from Public Works Department in addition to any other required Building Permits and **GRANTEE** confirms the license area remains the same.
- (b) **GRANTEE** shall acknowledge Atmos Energy has facilities in the area described in Exhibit A and **GRANTEE** shall be responsible to relocate said facilities if conflicts arise.

**SECTION 8.** That upon the effectiveness of this ordinance, the Director of Department of Sustainable Development and Construction, or designee, is hereby authorized to execute a NOTICE OF LICENSE and to file same in the deed records of Dallas County, Texas. Additionally, the Director of Sustainable Development and Construction, or designee, is hereby authorized to execute a cancellation of Notice of License upon termination by the City or **GRANTEE** and to file such cancellation of Notice of License in the deed records of Dallas County, Texas.

**SECTION 9.** That the terms and conditions contained in this ordinance shall be binding upon **GRANTEE**, its successors and assigns.

**SECTION 10.** That this license may not be assigned without prior written approval from the Director of Sustainable Development and Construction, or designee. Such assignment shall recite that it is subject to the terms, restrictions and conditions

#### **SECTION 10.** (continued)

contained in this ordinance. The assignee shall deliver evidence of ownership of property abutting the licensed area and a copy of the assignment, along with the assignee's written acceptance of the provisions of this ordinance, to the Director of Sustainable Development and Construction within ten (10) days of such assignment; said assignment and written acceptance shall be forwarded to the City Secretary of the City of Dallas. Should **GRANTEE** fail to obtain prior written approval for assignment of this license or fail to provide the City of Dallas with the required written acceptance and a copy of the assignment, the Director of Sustainable Development and Construction, or designee, may terminate this license.

**SECTION 11.** That the City Secretary is hereby authorized and directed to certify a copy of this ordinance for recordation in the Deed Records of Dallas County, Texas, which certified copy shall be delivered to the Director of Sustainable Development and Construction, or designee. Upon receipt of the fee for the year 2018, an acceptable certificate of insurance and the fee for publishing this ordinance which **GRANTEE** shall likewise pay, the Director of Sustainable Development and Construction, or designee, shall deliver to **GRANTEE** the certified copy of this ordinance. The Director of Sustainable Development and Construction, or designee, shall be the sole source for receiving certified copies of this ordinance for one (1) year after its passage.

**SECTION 12.** That this ordinance is also designated for City purposes as Contract No. DEV-2018-00005118.

**SECTION 13.** That this ordinance shall take effect immediately from and after its passage and publication in accordance with the provisions of the Charter of the City of Dallas and it is accordingly so ordained.

APPROVED AS TO FORM:

Passed

LARRY E. CASTO, City Attorney	DAVID COSSUM, Director
	Department of Sustainable Development and
	Construction
	× , ) , , )
BY:	3Y: Jula Williams
Assistant City Attorney	Assistant Director



#### LICENSE AGREEMENT

Preston Commons
Weldon Howell Parkway
City Block 5627
City of Dallas, Dallas County, Texas

DESCRIPTION of a 820 square foot (0.0188 acres) tract of land situated in City Block 5627, in the A.J. Mannin Survey, Abstract 948, Dallas County, Texas, said tract being out of Preston Commons an addition to the City of Dallas, a plat recorded in Volume 85139, Page 4526 Deed Records Dallas County, and being a portion of a tract of land conveyed by special warranty deed to BF Preston Commons I.P. as recorded in Volume 2005099, Page 171 D.R.D.C.T. and within the right-of-way of Weldon Howell Parkway (variable width easement), as recorded in Volume 79106, Page 2680 D.R.D.C.T., said 820 square foot tract being more particularly described by metes and bounds as follows:

Commencing at a found "X" being the Southeast comer of lot 2 block 1 of Centex Addition, as recorded in Volume 96221, Page 192 Deed Records Dallas County, the West right-of-way line of Preston Road (100' ROW), the North right-of-way line of said Weldon Howell Parkway and the most Easterly Northeast corner of said Preston Commons;

Theace South 89 degrees 50 minutes 30 seconds West, along the South line of said lot 2 block 1/5267 and the most Southerly North line of Preston Commons a distance of 188.61 feet to the Point of Beginning and Northeast corner of herein described tract;

Thence South 00 degrees 09 minutes 30 seconds East, perpendicular to the South line of said Centex Addition and the North line of said Weldon Howell Parkway a distance of 25.00 feet to a point for corner,

Thence North 89 degrees 50 minutes 30 seconds East, parallel to the South line of said Centex Addition and North right-of-way line of said Weldon Howell Parkway a distance of 28 00 feet to a point for comer,

Thence South 00 degrees 09 minutes 30 seconds East, a distance of 15.00 feet to a point being on the South right-of-way line of said Weldon Howell Parkway for the Southeast corner of herein described tract;

Thence South 89 degrees 50 minutes 30 seconds West, along South right-of-way line of said Weldon Howell Parkway a distance of 38.00 feet to a point being on the South line of said Weldon Howell Parkway for the most Southerly southwest corner of herein described tract;

Thence North 00 degrees 09 minutes 30 seconds West, leaving said South right-of-way line a distance of 40.00 feet to a point on the North right-of-way line of said Weldon Howell Parkway and the South line of lot 2 block 1/5267 of said Centex Addition for the Northwest corner of herein described tract;

Theace North 89 degrees 50 minutes 30 seconds East, along the South line of said lot 2 block 1/5267 of said Centex Addition and North line of Weldon Howell Parkway a distance of 10.00 feet to the Point of Beginning and containing 820 square feet of land.

The undersigned, Registered Professional Land Surveyor, hereby certifies that the foregoing description accurately sets out the metes and bounds of the easement tract described.

BASIS OF BEARING IS THE MOST SOUTHERLY NORTH LINE OF PRESTON COMMONS, AN ADDITION TO THE CITY OF DALLAS, (NORTH 89 DEGREES 50 MINUTES 30 SECONDS EAST) AS RECORDED IN VOLUME 85139, PAGE 4526, DEED RECORDS OF DALLAS COUNTY, TEXAS

CODY L. CONDRON

DAVE

RÉGISTERED PROFESSIONAL LAND SURVEYOR NO. 5899 TŘI-TECH SURVEYING COMPANY, L.P.

10401 WESTOFFICE DRIVE

HOUSTON TX, 77042

713-667-0800

(PAGE 2 OF 2 BEING PLAT OF SAME DATE)

CODY L. CONDRON

5899

Cody L. Condron

5899

Season

(FOR SPRG USE ONLY)

REVIEWED BY:

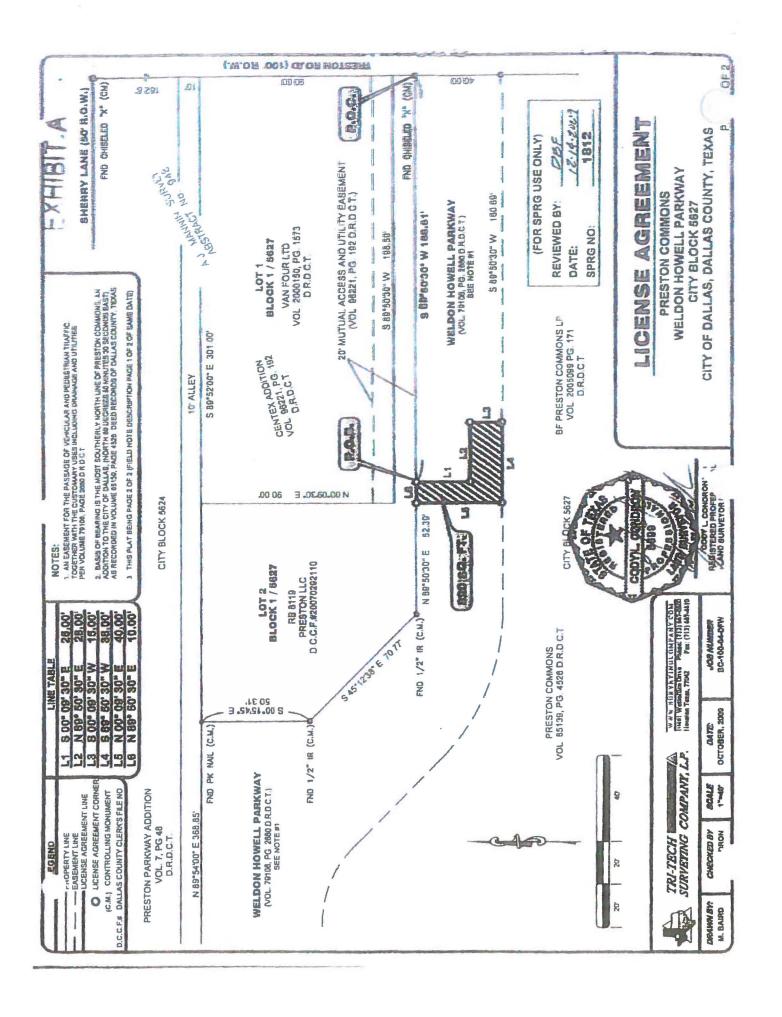
DBP

DATE:

12.19.1009

SPRG NO:

1812



That this license is granted subject to the following additional conditions, terms and reservations:

- That at such time as this license is terminated or canceled for any reason whatsoever, GRANTEE, upon orders issued by the City acting through the Director of Sustainable Development and Construction, or designee, shall remove all installations, improvements and appurtenances owned by it situated in, under or attached to the licensed area, and shall restore the premises to its former condition in accordance with the requirements of the Director of Sustainable Development and Construction at the sole cost of GRANTEE. In the event, upon termination of this license, GRANTEE shall fail to remove its installations, improvements and appurtenances and to restore the licensed area in compliance with orders issued by City, or such work is not done to the satisfaction of the Director of Sustainable Development and Construction, then in either event the City shall have the right to do all work necessary to restore said area to its former condition or cause such work to be done, and to assess the cost of all such work against GRANTEE; in neither event shall the City of Dallas be liable to GRANTEE on account thereof.
- (b) It is further understood that if and when the City of Dallas, in the exercise of its discretion, shall determine that the grade of any street, sidewalk or parkway should be modified or changed, or that any other work should be done in connection with any public improvement which will affect the licensed area, and/or any of GRANTEE's installations and improvements thereon, any modifications or changes to GRANTEE's facilities in the licensed area or in construction or reconstruction of any public improvement attributable to GRANTEE's use of the licensed area and/or its installations and improvements thereon, shall be made at the sole expense of GRANTEE and to the satisfaction of the Director of Sustainable Development and Construction.
- At such time as this license is granted, it is agreed, and a condition hereof, that GRANTEE shall procure and keep in full force and effect Commercial General Liability Insurance coverage issued by an insurance company authorized and approved by the State of Texas, acceptable to the City of Dallas and issued in the standard form approved by the Texas Department of Insurance. The insured provisions of this policy must name the City of Dallas as an additional insured protecting the City of Dallas against any and all claims for damages to persons or property as a result of or arising out of the use, operation and maintenance by GRANTEE of the licensed area and GRANTEE's installations, improvements, landscaping and equipment in connection therewith and located therein. The Commercial General Liability coverage must include, but not limited to, Premises/Operations, Independent Contractors and Contractual Liability with minimum combined bodily injury (including death) and property damage limits of not less than \$500,000 per occurrence and \$500,000 annual aggregate. This insurance shall also include coverage for underground, explosion and collapse hazards (i.e. not excluded). If this insurance is written on a claims-made form, coverage shall be continuous (by renewal or extended reporting period) for not less than

twelve (12) months following termination of this license and removal of the installations, improvements and appurtenances and restoration of the licensed area pursuant to paragraph (a) above. Coverage, including any renewals, shall contain the same retroactive date as the original policy applicable to this license. The City of Dallas reserves the right to review the insurance requirements set forth herein during the effective term of the license and to adjust insurance coverages and their limits when deemed necessary and prudent by the City of Dallas' Risk Management based upon changes in statutory law, court decisions, or the claims history of the industry as well as the City of Dallas.

- 1. GRANTEE agrees that with respect to the above required insurance, all insurance contracts and certificates of insurance will contain and state, in writing, that coverage shall not be canceled, nonrenewed or materially changed except after thirty (30) days written notice by certified mail to Department of Sustainable Development and Construction.
- 2. GRANTEE shall carry said insurance at its expense and shall furnish the City of Dallas proof of such insurance. In the event said insurance should terminate during the licensing term hereof, or GRANTEE fails to furnish proof of insurance coverage in accordance with the specifications as required by this section, the Director of Sustainable Development and Construction, or designee, may terminate the license granted herein.
- (d) GRANTEE is prohibited from using the licensed area in any manner which violates Federal, State or local laws, regulations, rules and orders, regardless of when they become or became effective, including without limitation, those related to health, safety, noise, environmental protection, waste disposal and water and air quality, and shall provide satisfactory evidence of compliance upon the request of the City of Dallas. Should any discharge, leakage, spillage, emission or pollution of any type occur upon or from the licensed area due to GRANTEE's use and occupancy thereof, GRANTEE, at its expense, shall be obligated to clean up the licensed area to the satisfaction of the City of Dallas and any governmental body having jurisdiction thereover. The City of Dallas may, at its option, clean the licensed area. If the City of Dallas elects to do so, GRANTEE shall promptly pay to the City of Dallas the reasonable cost of such cleanup upon receipt of bills therefore. GRANTEE agrees that the indemnity provisions contained in paragraph (g) herein shall be fully applicable to the requirements of this paragraph, in event of GRANTEE's breach of this paragraph, or as a result of any such discharge, leakage, spillage, emission or pollution arising out of the GRANTEE's use of the licensed area.
- (e) This license is subject to all State laws, the provisions of the Charter of the City of Dallas as it now exists, or may hereafter be adopted or amended, and the ordinances of the City of Dallas now in effect or those which may hereafter be passed or adopted. The City of Dallas shall have the right to increase or decrease the compensation to be charged for the use contemplated by this grant in

- accordance with the provisions of the Dallas City Code as it now exists, or as may hereafter be adopted or amended.
- The Governing Body of the City of Dallas reserves the right, at any time without notice, to terminate and cancel this license, by resolution, upon a finding by the Governing Body that this license is inconsistent with the public use of the property or whenever the purpose or use of the license is likely to become a nuisance and all rights granted hereunder shall thereupon be considered fully terminated and canceled and the City of Dallas shall not be held liable by reason thereof. The decision of the Governing Body of the City in this matter shall be final and binding upon all parties insofar as the City's determination as to whether the **GRANTEE's** use of this license constitutes a nuisance or is inconsistent with the public use of the property.
- As a condition hereof, GRANTEE agrees and is bound to defend, indemnify and hold the City of (g) Dallas, its officers, agents and employees, harmless against any and all claims, lawsuits, judgments, costs and expenses for bodily injury (including death), property damage or other harm for which recovery of damages is sought, suffered by any person or persons, that may arise out of or be occasioned by the use, occupancy and maintenance of the licensed area or GRANTEE's installations and improvements within the licensed area, from any act or omission of any representative, agent, customer and/or employee of GRANTEE, or by GRANTEE's breach of any of the terms or provisions of this license, or by any negligent or strictly liable act or omission of GRANTEE, its officers, agents, employees or contractors in the use, occupancy and maintenance of GRANTEE's installations and improvements within the licensed area; except that the indemnity provided for in this paragraph shall not apply to any liability resulting from the sole negligence or fault of the City of Dallas, its officers, agents, employees or separate contractors, and in the event of joint and concurring negligence or fault of both the GRANTEE and the City of Dallas, responsibility and liability, if any, shall be apportioned comparatively in accordance with the laws of the State of Texas, without, however, waiving any governmental immunity available to the City of Dallas under Texas law and without waiving any defenses of the parties under Texas law. This obligation to indemnify and defend shall also include any claim for damage that any utility or communication company, whether publicly or privately owned, may sustain or receive by reason of GRANTEE's use of the licensed area or GRANTEE's improvements and equipment located thereon. In addition to the foregoing, GRANTEE covenants and agrees never to make a claim of any kind or character whatsoever against the City of Dallas for damage of any kind that it may suffer by reason of the installation, construction, reconstruction, operation or maintenance of any public improvement, utility or communication facility on the licensed area, whether presently in place or which may in the future be constructed or installed, including but not limited to, any water or wastewater mains or storm sewer facilities, regardless of whether such damage is due to

flooding, infiltration, backflow or seepage caused from the failure of any installation, natural causes, City's negligence, or from any other cause whatsoever.

(h) This license is subject to any existing utilities or communication facilities, including drainage, presently located within the licensed area, owned and/or operated by the City of Dallas or any utility or communications company, public or private, and to any vested rights presently owned by an utility or communications company, public or private, for the use of the licensed area for facilities presently located within the boundaries of said licensed area. It is the intent of the foregoing that this permission herein is made expressly subject to the utilization of the licensed area for communication and utility purposes, both public and private, including drainage, over, under, through, across and along the licensed area. No buildings shall be constructed or placed upon, over or across the licensed area in such a manner as to interfere with the operation of any utilities and communication facilities. All and any communication company and utility, both public and private, shall have the right to remove and keep removed all or parts of any buildings which may in any way endanger or interfere with the construction, maintenance or efficiency of its respective systems within the licensed area. All communication companies and utilities, both public and private, shall have the full right to remove and keep removed all parts of any buildings, fences, trees, or other improvements or growths which in any way may endanger or interfere with the construction, maintenance and efficiency of its respective system and shall at all times have the full right of ingress and egress to or from and upon the licensed area for the purpose of constructing, relocating, inspecting, patrolling, maintaining and adding to or removing all or part of its respective systems without the necessity at any time of procuring the permission of anyone.

#### **AGENDA ITEM #14**

STRATEGIC Mobility Solutions, Infrastructure, and Sustainability

PRIORITY:

AGENDA DATE: April 25, 2018

COUNCIL DISTRICT(S): 14

**DEPARTMENT:** Department of Trinity Watershed Management

City Attorney's Office

CMO: Jody Puckett, 670-3390

Larry Casto, 670-3491

MAPSCO: 45 D

#### **SUBJECT**

Authorize (1) settlement in lieu of proceeding further with condemnation in the condemnation suit styled <u>City of Dallas v. DP Ross 3808 LLC</u>, a <u>Texas Limited Liability Company</u>, et al., pending in County Court at Law No. 1, Cause No. CC-15-03331-A, for acquisition from DP Ross 3808 LLC, et al., of a subsurface easement under approximately 18,412 square feet of land located on Ross Avenue at its intersection with Washington Avenue for the Mill Creek/Peaks Branch/State-Thomas Drainage Relief Tunnel Project, in the amount of \$179,517; and (2) the deposit of the additional amount of \$111,393 (being the difference between the settlement amount of \$179,517 and the previously deposited commissioners award amount of \$68,124) - Not to exceed \$114,393 (\$111,393 being the additional amount, plus closing costs and title expenses not to exceed \$3,000) - Financing: 2006 Bond Funds

#### **BACKGROUND**

This item authorizes settlement for the acquisition of a subsurface easement under approximately 18,412 square feet of land located on Ross Avenue at its intersection with Washington Avenue for the Mill Creek/Peaks Branch/State-Thomas Drainage Relief Tunnel Project. This settlement will allow acquisition of the property without further condemnation proceedings.

On March 25, 2015, City Council authorized the purchase and/or condemnation of this property by Resolution No. 15-0567. The property owner was offered \$68,124 based on a written appraisal from an independent certified appraiser. The property owner did not accept the offer and the City filed a condemnation proceeding to acquire the property for the project.

On October 20, 2015, the property owner was awarded \$68,124 after a hearing before the Special Commissioners and the award was deposited with the County Clerk of Dallas County, Texas on December 16, 2015.

# **BACKGROUND** (continued)

On October 29, 2015, the Defendant filed Objections to the Special Commissioners' Award.

The City and DP Ross 3808 LLC, et al., entered into negotiation discussions and on February 16, 2018 agreed to a settlement amount of \$179,517 to settle the condemnation lawsuit, subject to City Council approval.

# PRIOR ACTION/REVIEW (COUNCIL, BOARDS, COMMISSIONS)

On March 25, 2015, City Council authorized acquisition, including the right of eminent domain by Resolution No. 15-0567.

Information about this item will be provided to the Mobility Solutions, Infrastructure, and Sustainability Committee on April 23, 2018.

# **FISCAL INFORMATION**

2006 Bond Funds - \$114,393 (\$111,393 being the additional amount, plus closing costs and title expenses not to exceed \$3,000)

Resolution No. 15-0567 \$ 71,124 Additional Amount (this action) \$111,393

Total Authorized Amount \$182,517

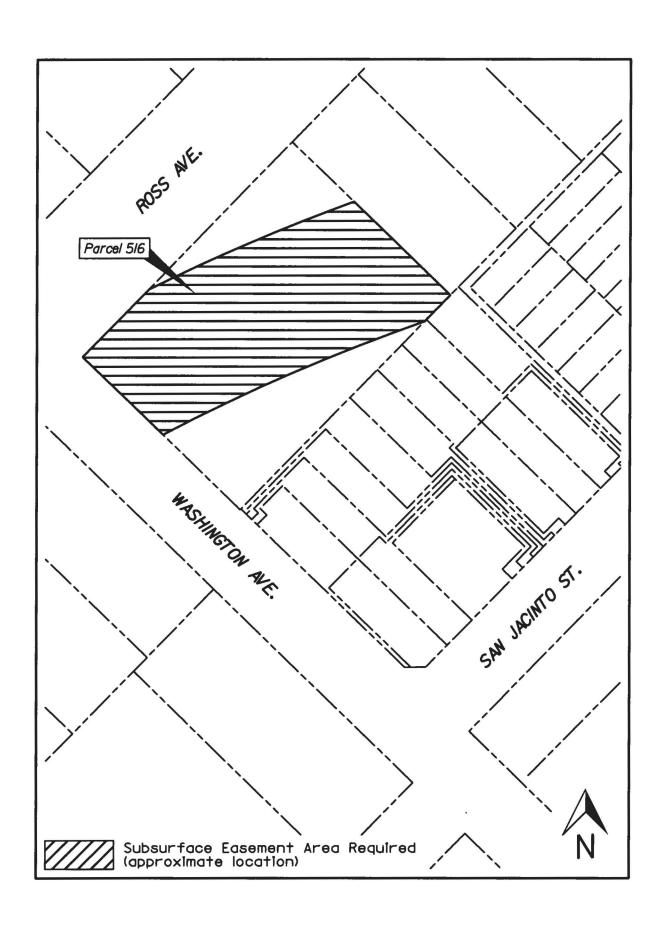
# <u>OWNER</u>

#### DP Ross 3808 LLC

Seth Davidow, Managing Member

# **MAP**

Attached



#### A RESOLUTION AUTHORIZING SETTLEMENT OF A CONDEMNATION LAWSUIT.

All capitalized terms are defined in Section 1 below.

**WHEREAS,** the Dallas City Council by the FIRST RESOLUTION found that the USE of the PROPERTY INTEREST in and to the PROPERTY for the PROJECT is a public use; and

WHEREAS, the Dallas City Council by the FIRST RESOLUTION found that a public necessity requires that CITY acquire the PROPERTY INTEREST in and to the PROPERTY from OWNER for the PROJECT; and

**WHEREAS,** the Dallas City Council by the FIRST RESOLUTION authorized acquisition, by purchase and/or condemnation, of the PROPERTY INTEREST in and to the PROPERTY held by OWNER for the PROJECT; and

WHEREAS, OWNER refused to sell the PROPERTY INTEREST in and to the PROPERTY to CITY for the OFFICIAL OFFER AMOUNT contained in the FIRST RESOLUTION; and

**WHEREAS**, the Dallas City Council by the FIRST RESOLUTION authorized and directed the City Attorney to file the necessary proceeding and to take the necessary action for the acquisition of the PROPERTY INTEREST in and to the PROPERTY by condemnation, or in any other manner provided by law; and

**WHEREAS,** the City Attorney, pursuant to the FIRST RESOLUTION, filed a CONDEMNATION PROCEEDING for the acquisition of the PROPERTY INTEREST in and to the PROPERTY for the PROJECT; and

**WHEREAS,** the SPECIAL COMMISSIONERS' AWARD AMOUNT rendered by the Special Commissioners appointed by the Court in the CONDEMNATION PROCEEDING was deposited into the registry of the Court; and

WHEREAS, objections to the SPECIAL COMMISSIONERS' AWARD AMOUNT were filed, turning the CONDEMNATION PROCEEDING into a CONDEMNATION LAWSUIT; and

**WHEREAS**, OWNERS have agreed to settle the CONDEMNATION LAWSUIT for the SETTLEMENT AMOUNT; and

**WHEREAS**, the Dallas City Council desires to authorize the City Attorney and the City Manager to settle the CONDEMNATION LAWSUIT for the SETTLEMENT AMOUNT:

Now, Therefore,

#### BE IT RESOLVED BY THE CITY COUNCIL OF THE CITY OF DALLAS:

- **SECTION 1.** For the purposes of this resolution, the following definitions shall apply:
  - "CITY": The City of Dallas, a municipal corporation
  - "FIRST RESOLUTION": Resolution No. 15-0567 approved by the Dallas City Council on March 25, 2015, authorizing acquisition, including the exercise of the right of eminent domain, of a subsurface easement, which is incorporated herein by reference.
  - "CONDEMNATION PROCEEDING/LAWSUIT": Cause No. CC-15-03331-A, in Dallas County Court at Law No. 1, and styled <u>City of Dallas v. DP Ross 3808 LLC, a Texas Limited Liability Company, et al.</u>, filed pursuant to the FIRST RESOLUTION.
  - "PROPERTY": Located under approximately 18,412 square feet in area, lying between the subsurface elevations of 231 feet and 405 feet (U.S. Survey Feet), inclusive, North American Vertical Datum of 1988, located in Dallas County, Texas, as described in the CONDEMNATION PROCEEDING.
  - "PROPERTY INTEREST": Flood Control Tunnel Easement
  - "PROJECT": Mill Creek/Peaks Branch/State-Thomas Drainage Relief Tunnel Project
  - "USE": The below ground construction, installation, use and maintenance of a deep tunnel for the storage and transmission of storm drainage, together with such appurtenant facilities as may be necessary, however, to the extent flood control tunnel easement title to the PROPERTY is acquired through instrument, such title in and to the PROPERTY shall not be limited to, or otherwise deemed restricted to, the USE herein provided.
  - "OFFICIAL OFFER AMOUNT": \$68,124, as approved in the FIRST RESOLUTION.
  - "SPECIAL COMMISSIONERS' AWARD AMOUNT": \$68,124, the same having been previously deposited into the Dallas County Court.
  - "SETTLEMENT AMOUNT": \$179,517, which includes the SPECIAL COMMISSIONERS' AWARD AMOUNT.

# **SECTION 1.** (continued)

- "ADDITIONAL AMOUNT": \$111,393, the difference between the SETTLEMENT AMOUNT and the SPECIAL COMMISSIONERS' AWARD AMOUNT.
- "CLOSING COSTS AND TITLE EXPENSES": Not to exceed \$3,000.
- "AUTHORIZED AMOUNT": Not to exceed \$114,393 (ADDITIONAL AMOUNT plus CLOSING COSTS AND TITLE EXPENSES)
- "DESIGNATED FUNDS": ADDITIONAL AMOUNT payable out of 2006 Bond Funds: Fund 1T23, Department TWM, Unit T525, Activity SDRS, Program PB06T525, Object 4210, Encumbrance/Contract No. CX-TWM-2018-00005646, Vendor 125808. CLOSING COSTS AND TITLE EXPENSES payable out of 2006 Bond Funds: Fund 1T23, Department TWM, Unit T525, Activity SDRS, Program PB06T525, Object 4230, Encumbrance CT-PBW06T525F14, Vendor 342843.
- **SECTION 2.** That the City Attorney and the City Manager are authorized to settle the CONDEMNATION LAWSUIT for the SETTLEMENT AMOUNT.
- **SECTION 3.** That the City Attorney and the City Manager are hereby authorized to prepare and execute such documents as may be necessary to effect the settlement described herein.
- **SECTION 4.** That if the PROPERTY INTEREST in and to the PROPERTY is being acquired by instrument, the Chief Financial Officer is hereby authorized and directed to issue a check, paid out of and charged to the DESIGNATED FUNDS, in the amount of the ADDITIONAL AMOUNT, made payable to OWNER, or the then current owner(s) of record, or to the title company insuring the transaction described herein. If the PROPERTY INTEREST in and to the PROPERTY is not being acquired through instrument, the Chief Financial Officer is hereby authorized and directed to issue a check, paid out of and charged to the DESIGNATED FUNDS, in an amount not to exceed the ADDITIONAL AMOUNT, made payable to the County Clerk of Dallas County, Texas, which is to be deposited into the registry of the Court. The Chief Financial Officer is further authorized and directed to issue another check, to be paid out of and charged to the DESIGNATED FUNDS, in the amount of the CLOSING COSTS AND TITLE EXPENSES, made payable to the title company insuring the transaction described herein. The ADDITIONAL AMOUNT and the CLOSING COSTS AND TITLE EXPENSES together shall not exceed the AUTHORIZED AMOUNT.
- **SECTION 5.** That this Resolution is also designated for City purposes as Contract No. TWM-2018-00005646.

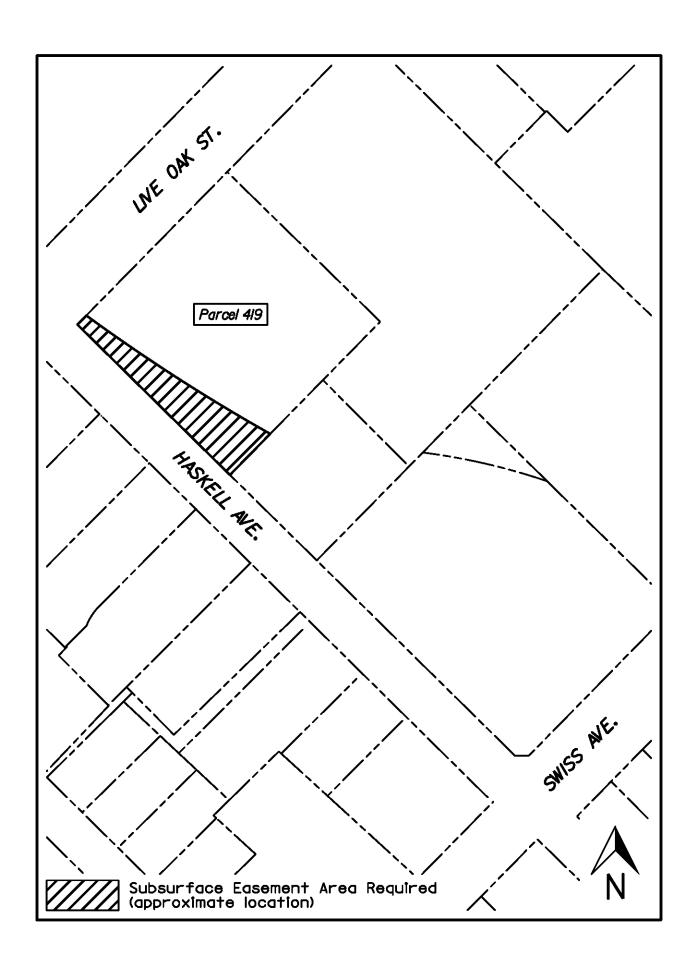
# April 25, 2018

**SECTION 6.** That this resolution shall take effect immediately from and after its passage in accordance with the provisions of the Charter of the City of Dallas, and it is accordingly so resolved.

APPROVED AS TO FORM: LARRY E. CASTO, City Attorney

BY

Assistant City Attorney



SECTION 4. That if the PROPERTY INTEREST in and to the PROPERTY is being acquired by instrument, the Chief Financial Officer is hereby authorized and directed to issue a check, paid out of and charged to the DESIGNATED FUNDS, in the amount of the ADDITIONAL AMOUNT, made payable to OWNER, or the then current owner(s) of record, or to the title company insuring the transaction described herein. If the PROPERTY INTEREST in and to the PROPERTY is not being acquired through instrument, the Chief Financial Officer is hereby authorized and directed to issue a check, paid out of and charged to the DESIGNATED FUNDS, in an amount not to exceed the ADDITIONAL AMOUNT, made payable to the County Clerk of Dallas County, Texas, which is to be deposited into the registry of the Court. The Chief Financial Officer is further authorized and directed to issue another check, to be paid out of and charged to the DESIGNATED FUNDS, in the amount of the CLOSING COSTS AND TITLE EXPENSES, made payable to the title company insuring the transaction described herein. The ADDITIONAL AMOUNT and the CLOSING COSTS AND TITLE EXPENSES together shall not exceed the AUTHORIZED AMOUNT.

**SECTION 5.** That this resolution shall take effect immediately from and after its passage in accordance with the provisions of the Charter of the City of Dallas, and it is accordingly so resolved.

APPROVED AS TO FORM: LARRY E. CASTO, City Attorney

Assistant City Attorney

#### **AGENDA ITEM #16**

STRATEGIC Mobility Solutions, Infrastructure, and Sustainability

PRIORITY:

AGENDA DATE: April 25, 2018

COUNCIL DISTRICT(S): 6

**DEPARTMENT:** Department of Trinity Watershed Management

CMO: Jody Puckett, 670-3390

MAPSCO: 44 F

### **SUBJECT**

Authorize the conveyance of a utility easement and right-of-way containing a total of approximately 16,071 square feet of land to Oncor Electric Delivery Company LLC for the installation, use, and maintenance of electric facilities across City-owned land located on Irving Boulevard near its intersection with Crampton Street - Financing: No cost consideration to the City

# **BACKGROUND**

This item authorizes the conveyance of a utility easement and right-of-way to Oncor Electric Delivery Company LLC, located on Irving Boulevard near its intersection with Crampton Street. This utility easement and right-of-way will allow for the installation, use, and maintenance of electric facilities to service the Baker No. 3 Pump Station.

# PRIOR ACTION/REVIEW (COUNCIL, BOARDS, COMMISSIONS)

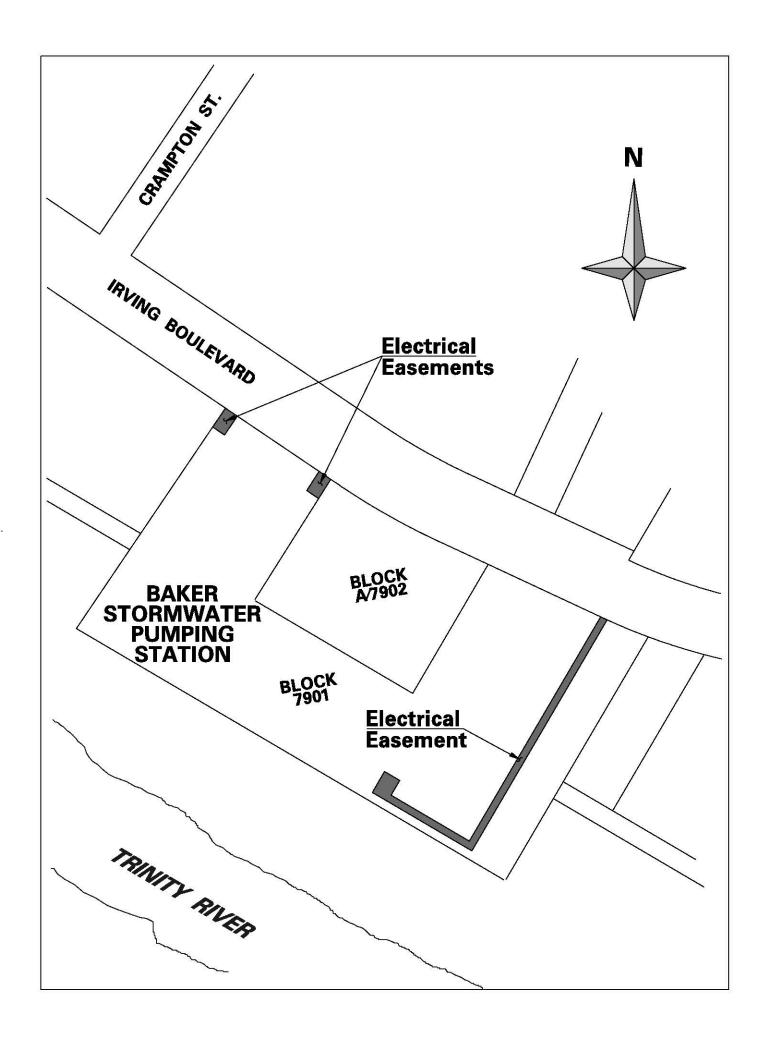
Information about this item will be provided to the Mobility Solutions, Infrastructure, and Sustainability Committee on April 23, 2018.

# FISCAL INFORMATION

No cost consideration to the City.

#### MAP

Attached



April 25, 2018

WHEREAS, the City of Dallas owns certain land being part of Blocks 7901, 7902 and 8655, Dallas, Dallas County, Texas, which is currently being developed for use as the Baker No. 3 Pump Station, being the same land conveyed to the City of Dallas by deeds recorded in: Instrument Number 201000180089; Volume 68196, Page 138; Volume 74029, Page 777; Volume 2000011, Page 3326; and Instrument Number 201300331681 of the Official Public Records of Dallas County Texas; and

WHEREAS, Oncor Electric Delivery Company LLC has requested an Easement and Right-of-Way containing a total of approximately 16,071 square feet of land, being more fully described in Exhibit A, attached hereto and incorporated herein for all purposes (the Easement); for the installation, use and maintenance of electric facilities; and

WHEREAS, the City of Dallas needs and desires said utility service to provide service to the Baker Pump Station.

Now, Therefore,

## BE IT RESOLVED BY THE CITY COUNCIL OF THE CITY OF DALLAS:

**SECTION 1.** That the City Manager or his designee is hereby authorized to execute and deliver to Oncor Electric Delivery Company LLC, an Easement and Right-of-Way to be attested by the City Secretary upon approval as to form by the City Attorney, for the installation, use and maintenance of electric facilities to service the Baker No. 3 Pump Station, as to a total of approximately 16,071 square feet of land described in Exhibit A.

**SECTION 2.** That this resolution is also designated for City purposes as Contract No. TWM-2018-00005691.

**SECTION 3.** That this resolution shall take effect immediately from and after its passage in accordance with the provisions of the Charter of the City of Dallas, and it is accordingly so resolved.

APPROVED AS TO FORM: LARRY E. CASTO, City Attorney

Assistant City Attorney

Page 1 of 3

# Tract A Field Notes Describing a 1,440 Square Foot (0.033 Acre) Electrical Easement In City Block 7902

Being a 1,440 Square Foot (0.033 Acre) tract of unplatted land situated in the Amos Hodges Survey, Abstract No. 1652, lying in the City of Dallas, Dallas County, Texas, lying in Block 7902 (Official City of Dallas Block Numbers), and being a part of the land conveyed to the City of Dallas by Warranty Deed recorded in Instrument Number 201000180089 of the Official Public Records of Dallas County, Texas, and being more particularly described as follows:

**BEGINNING** at a 5/8 inch diameter Iron Rod with 3 inch diameter Aluminum Cap marked "COD TRIN BAKER" set on the Southwest Right-of-Way line of Irving Boulevard (a variable width Right-of-Way), at the most Northerly corner of said City of Dallas tract, being also a common Northeast corner with a tract of land conveyed to Wilemon Enterprises, Ltd. by Warranty Deed recorded in Volume 95147, Page 29 of the Deed Records of Dallas County, Texas, from which a 1/2 inch diameter Iron Rod (Controlling Monument) found at the most Westerly corner of said City of Dallas tract bears South 34°05'28" West a distance of 318.42 feet:

**THENCE** South 55°56'50" East with the said Southwest line of Irving Boulevard a distance of 30.00 feet to the most Easterly corner of the herein described tract of land (not monumented):

**THENCE** South 34°05'28" West, departing the last said Southwest line of Irving Boulevard, over and across a portion of said City of Dallas tract a distance of 48.00 feet to the most Southerly corner of the herein described tract of land (not monumented):

**THENCE** North 55°56'50" West, continuing over and across said City of Dallas tract a distance of 30.00 feet to the intersection with the common line between said City of Dallas and Wilemon Enterprises, Ltd. tracts, and being also the most Westerly corner of the herein described tract of land (not monumented):

**THENCE** North 34°05'28" East, with the said common line between the City of Dallas and Wilemon Enterprises, Ltd. tract, a distance of 48.00 feet to the **POINT OF BEGINNING**, containing 1,440 Square Feet, or 0.033 Acres of land.

**BASIS OF BEARINGS**: Bearings are based on the State Plane Coordinate System, Texas North Central Zone 4202, North American Datum of 1983 (2011).

Cott Hold SCOTT RAY HOLTS
2/1/2018
4895

# Tract B

# Field Notes Describing a 1,441 Square Foot (0.033 Acre) Electrical Easement In City Block 7902

Being a 1,441 Square Foot (0.033 Acre) tract of unplatted land situated in the Amos Hodges Survey, Abstract No. 1652, lying in the City of Dallas, Dallas County, Texas, lying in Block 7902 (Official City of Dallas Block Numbers), and being a part of the land conveyed to the City of Dallas by Warranty Deed recorded in Instrument Number 201000180089 of the Official Public Records of Dallas County, Texas, and being more particularly described as follows:

BEGINNING at a 5/8 inch diameter Iron Rod with 3 inch diameter Aluminum Cap marked "COD TRIN BAKER" set on the Southwest Right-of-Way line of Irving Boulevard (a variable width Right-of-Way), at the most Easterly corner of said City of Dallas tract, being also the most Northerly corner of the Moody-Day Addition, an addition to the City of Dallas recorded in Volume 73175, Page 1400 of the Deed Records of Dallas County, Texas, from which a 1/2 inch diameter Iron Rod (Controlling Monument) found a the most Southerly corner of said City of Dallas tract, being also the Most Westerly corner of said Moody-Day Addition, bears South 32°14'38" West a distance of 301.01 feet:

**THENCE** South 32°14'38" West, departing the last said Southwest line of Irving Boulevard and with the common line between said City of Dallas and the Moody-Day Addition, a distance of 48.03 feet to the most Southerly corner of the herein described tract of land (not monumented):

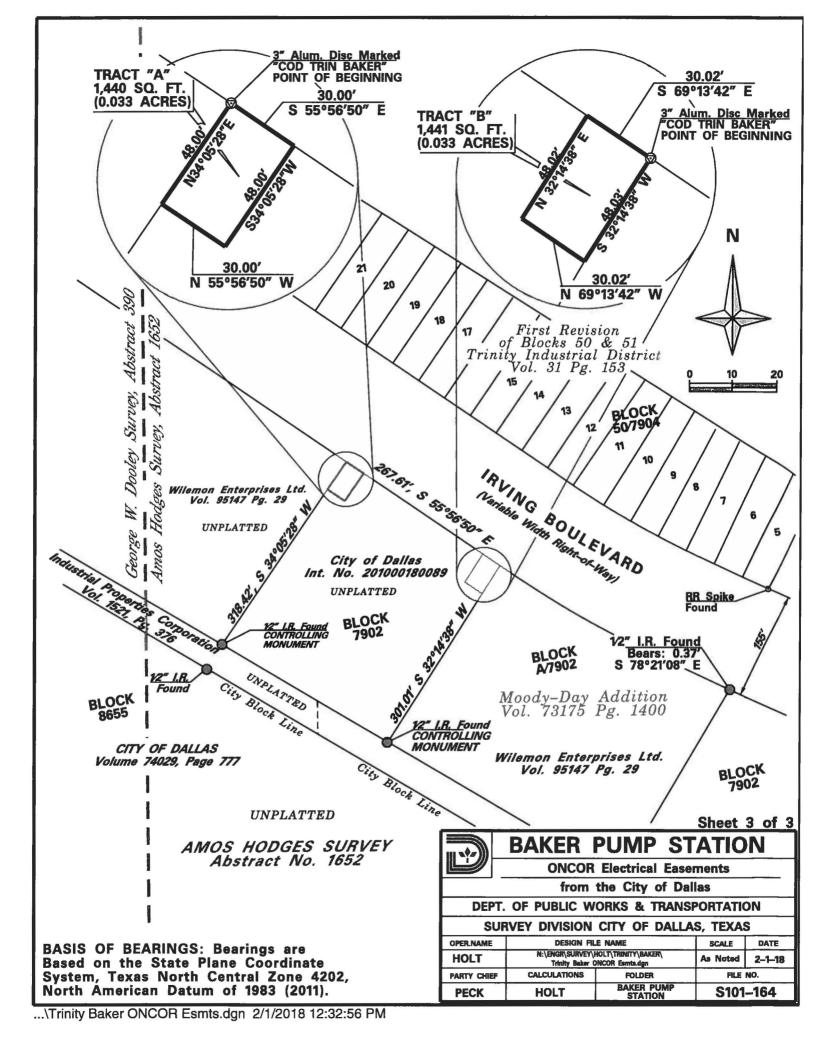
**THENCE** North 69°13'42" West, departing the last said common line between the City of Dallas tract and the Moody-Day Addition, over and across a portion of said City of Dallas tract a distance of 30.02 feet to the most Westerly corner of the herein described tract of land (not monumented):

**THENCE** North 32°14'38" East, continuing over and across a portion of said City of Dallas tract, a distance of 48.02 feet to the intersection with the above said Southwest line of Irving Boulevard, being also the most Northerly corner of the herein described tract of land (not monumented):

**THENCE** South 69°13'42" East with the said Southwest line of Irving Boulevard a distance of 30.02 feet to the **POINT OF BEGINNING**, containing 1,441 Square Feet, or 0.033 Acres of land.

**BASIS OF BEARINGS**: Bearings are based on the State Plane Coordinate System, Texas North Central Zone 4202, North American Datum of 1983 (2011).

Cott Hott SCOTT RAY HOLTS



# Field Notes Describing a 13,190 Square Foot (0.303 Acre) Electrical Easement In City Blocks 7901 and 8655

Being a 13,190 Square Foot (0.303 Acre) tract of unplatted land situated in the Amos Hodges Survey, Abstract No. 1652, lying in the City of Dallas, Dallas County, Texas, lying in Blocks 7901 and 8655 (Official City of Dallas Block Numbers), and being a part of the land conveyed to the City of Dallas by Warranty Deeds recorded in the Deed Records of Dallas County, Texas, as follows:

Volume 68196, Page 138 Volume 74029, Page 777 Volume 2000011, Page 3326

and Instrument Number 201300331681 of the Official Pubic Records of Dallas County, Texas, and being more particularly described as follows:

**BEGINNING** at a 5/8-inch diameter Iron Rod with 3-inch diameter Aluminum Cap marked "COD TRIN BAKER" set on the Southwest Right-of-Way line of Irving Boulevard (a variable width Right-of-Way), being also the Northeast line of the tract of land conveyed to the City of Dallas by deed recorded in Volume 67196, Page 138, at the Point of Curvature of a Curve to the Left:

THENCE Southeasterly with the said Southwest line of Irving Boulevard, pass at an Arc Distance of 4.28 feet the common line between the above said City of Dallas tract and a parcel of land conveyed to the City of Dallas by deed recorded in Volume 2000011, Page 3326, along said Curve, having a Radius of 1,293.11 feet, a Central Angle of 0°31′55″, an Arc Length of 12.01 feet and a Chord which bears South 65°15′13″ East a distance of 12.01 feet to the most Easterly corner of the herein described tract of land (not monumented), from which a fence post found at the common North corner of said City of Dallas tract with a tract of land conveyed to the Dallas County Employees Credit Union by deed recorded in Volume 20003214, Page 2199 bears Southeasterly along said curve an Arc Distance of 93.70 feet:

**THENCE** Southwesterly, departing the last said Southwest line of Irving Boulevard, over and across a portion of said City of Dallas properties the following courses and distances:

South 30°21'45" West a distance of 563.31 feet to the most Southerly corner of the herein described tract of land (not monumented).

North 59°34'10" West a distance of 242.95 feet to the most Westerly corner of the herein described tract of land (not monumented).

North 30°25'50" East a distance of 51.00 feet to an outside corner of the herein described tract of land (not monumented).

# Field Notes Describing a 13,190 Square Foot (0.303 Acre) Electrical Easement In City Blocks 7901 and 8655

South 59°34'10" East a distance of 37.00 feet to an outside corner of the herein described tract of land (not monumented).

South 30°25'50" West a distance of 36.00 feet to an inside corner of the herein described tract of land (not monumented).

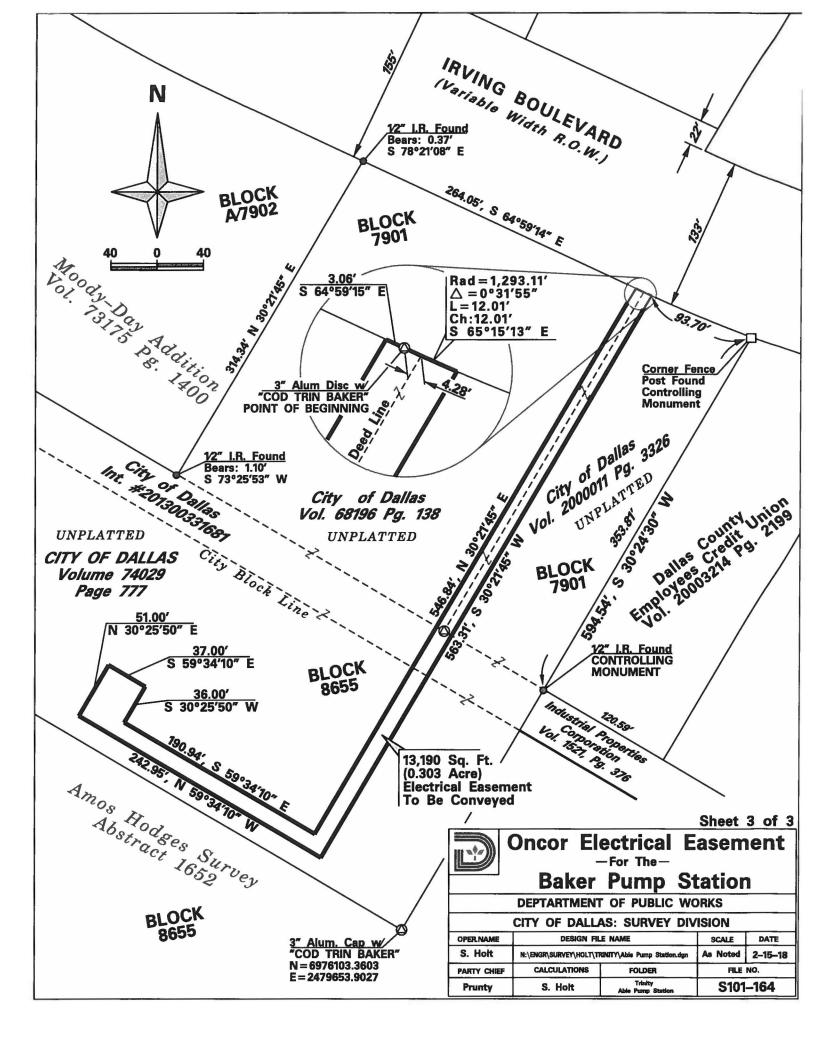
South 59°34'10" East a distance of 190.94 feet to an inside corner of the herein described tract of land (not monumented).

North 30°21'45" East a distance of 546.84 feet to the intersection with the above said Southwest line of Irving Boulevard, same being the most Northerly outside corner of the herein described tract of land (not monumented).

**THENCE** South 64°59'15" East with the last said Southwest line of Irving Boulevard a distance of 3.06 feet to the POINT OF BEGINNING, containing 13,190 Square Feet, or 0.303 Acres of land.

**BASIS OF BEARINGS**: Bearings are based on the State Plane Coordinate System, Texas North Central Zone 4202, North American Datum of 1983 (2011).

Cott Holt 3/2/2018



#### **AGENDA ITEM #17**

**STRATEGIC** Economic and Neighborhood Vitality

PRIORITY:

AGENDA DATE: April 25, 2018

COUNCIL DISTRICT(S): 1

**DEPARTMENT:** Department of Trinity Watershed Management

Office of Economic Development

CMO: Jody Puckett, 670-3390

Raquel Favela, 670-3309

MAPSCO: 54 Q

\_\_\_\_\_

# **SUBJECT**

Authorize an agreement with Brixmor Property Group, Inc. for the donation of revised design plans for construction of the Wynnewood Drainage Improvements Project (Project No. TWM17VD032 - Zang-Illinois) on the 2017 Bond Program (the "Project") - Financing: No cost consideration to the City

# **BACKGROUND**

The Project was originally on the 2006 Bond Program and involves upsizing the drainage infrastructure from Wynnewood Drive to the South Branch Cedar Creek Tributary No. 1, just east of Llewelynn Avenue, to convey local neighborhood drainage through the adjacent Wynnewood Village Shopping Center. The Project includes about 2,200 lineal feet of 8 feet by 8 feet reinforced concrete box storm drainage pipes, along with the creek outfall structure, and associated appurtenances. The Project was designed and ready for bid for construction as a part of the 2006 Bond Program; however, the City was unable to attain the easement(s) necessary to support construction. In 2015, the Project was cancelled and the funds were re-allocated towards other critical bond program drainage projects.

The construction funding was subsequently included in the 2017 Capital Bond Program, with \$1.727 million dollars within the Storm Drainage Proposition, and the remaining \$2.273 million dollars from the Economic Development Proposition, supporting an estimated project construction cost of \$4.0 million dollars. The construction budget will be finalized and bond funding from the two propositions will be proposed for allocation in a future City Council agenda item, upon completion of the construction procurement for the construction contract.

# **BACKGROUND** (continued)

Brixmor Property Group, Inc. is the property owner and developer of the Wynnewood Village Shopping Center. After review of the existing design plans for the Project, it was discovered that the plans conflict with Brixmor's proposed site development plans. In an effort to provide a solution that is mutually beneficial to the City's implementation of its 2017 Capital Bond Program and Brixmor's development, Brixmor, at its sole cost and expense, has offered to donate revised Project design plans to the City, along with necessary easements through its property in return for the City's prioritization of the construction of the Project.. The plans update the original design to reflect the current site development plans and will provide for more timely and cost-efficient construction of the Project. The plans have been reviewed by all appropriate staff in the Sustainable Development and Trinity Watershed Management Departments and have been found to meet all applicable design and engineering criteria, rules, and regulations necessary to provide and accommodate neighborhood drainage. This project is necessary to upgrade existing City storm drainage infrastructure that serves an approximate 243 acre neighborhood immediately upstream of the 65 acre Wynnewood property near Zang and Illinois.

# **ESTIMATED SCHEDULE OF PROJECT**

Began Design April 2017 Completed Design March 2018 Begin Construction May 2018

Complete Construction September 2018

# PRIOR ACTION/REVIEW (COUNCIL, BOARDS, COMMISSIONS)

On June 24, 2009, City Council authorized a professional services contract with RJN Group, Inc. for engineering design of storm drainage project on Zang Illinois to Illinois Avenue Drainage Relief System by Resolution No. 09-1647.

City Council will be briefed by memorandum regarding this matter on April 23, 2018.

### FISCAL INFORMATION

No cost consideration to the City.

#### OWNER

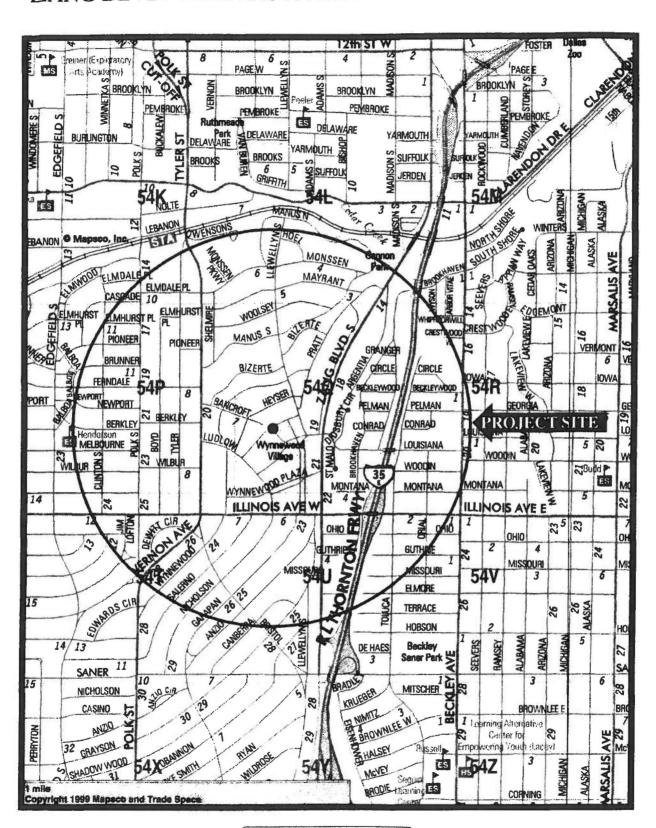
# **Brixmor Property Group, Inc.**

Andrew M. Gracey, Vice President Re/Development, West

# <u>MAP</u>

Attached

# ZANG BLVD. -ILLINOIS AVE.DRAINAGE RELIEF SYSTEM



MAPSCO 54 Q

**WHEREAS**, on November 7, 2006, Dallas voters approved funding for the Wynnewood Drainage Improvements Project, formerly known as the Zang-Illinois Project (the "Project"), for the purposes of upsizing of drainage infrastructure in the Wynnewood area within the City of Dallas; and

**WHEREAS**, on December 4, 2006, the Dallas City Council authorized the issuance of general obligation bonds to enable the City to fulfill its funding obligations for the Project, as required by Texas law; and

WHEREAS, on June 24, 2009, City Council authorized a professional services contract with RKN Group, Inc. for the engineering and design of the Project (the "Existing Design Plans"), in an amount not to exceed \$393, 779.00 by Resolution No. 09-1647; and

**WHEREAS**, on April 27, 2015, the Project was cancelled due to inability to obtain easements necessary to support project construction and the designated bond funds were re-allocated to other critical bond projects; and

**WHEREAS,** in November 7, 2017, funding for the Project was again re-allocated and the Project was programmed as part of the City's 2017 Capital Bond Program; and

WHEREAS, the Project is necessary for the improvement of existing City storm drainage infrastructure that services the Wynnewood area within the City of Dallas, including the Wynnewood Village shopping center; and

**WHEREAS,** Brixmor Property Group, Inc. is the owner and developer of the Wynnewood Village shopping center (the "Shopping Center"); and

**WHEREAS**, the Existing Design Plans conflict with the current site configuration of the Shopping Center; and

**WHEREAS,** Brixmor has procured, at its sole cost and expense, revised design, engineering plans and all necessary design and engineering documents for the Project (collectively, the "Revised Design Plans"); and

**WHEREAS,** Brixmor desires to donate the Revised Design Plans to the City in return for the timely and cost-efficient construction of the Project; and

**WHEREAS,** City desires to accept the Design Plans in order to prioritize and expedite procurement and construction of the Project in accordance with the City's 2017 Capital Bond Program.

Now, Therefore,

#### BE IT RESOLVED BY THE CITY COUNCIL OF THE CITY OF DALLAS:

**SECTION 1.** The City Manager is hereby authorized to execute an agreement, approved as to form by the City Attorney, with Brixmor Property Group, Inc. for the donation of revised design plans for the construction of the Wynnewood Drainage Improvements Project.

**SECTION 2.** That this resolution shall take effective immediately from and after its passage in accordance with the provisions of the Charter of the City of Dallas, and it is accordingly so resolved.

# Memorandum

# RECEIVED

2018 MAR 28 PH 12: 38

CITY SECRETARY DALLAS, TEXAS



DATE

March 28, 2018

то

Honorable Mayor and Members of the City Council Bilierae Johnson, Interim City Secretary

SUBJECT

Early Departure - March 28th Council Agenda Meeting

Please be advised I will be departing early from the March 28, 2018 Council Agenda Meeting to attend a Texas Transportation Commission workshop.

Should you have any questions or concerns, please contact my office at 214-670-4068.

Adam McGough

City Councilmember - District 10

CC: The Honorable Mayor and Members of the City Council

# Memorandum

# RECEIVED

2018 APR -3 PM 12: 25

CITY SECRETARY DALLAS, TEXAS CITY OF DALLAS

DATE April 2, 2018

TO Honorable Mayor and Members of the City Council

# SUBJECT Absence from City Council Briefing

I will not be attending the City Council Briefing on April 4, 2018 due to city business. I was invited to attend the 50<sup>th</sup> Anniversary King Memorial Civil Rights Pilgrimage sponsored by Thanks-Giving Square and will be out of town.

If you have any questions, please contact my office at 214-670-5415.

Philip T. Kingston City Councilmember

T.C. Broadnax, City Manager
 Bilierae Johnson, City Secretary (Interim)
 Kimberly Bizor Tolbert, Chief of Staff to the City Manager

#### **AGENDA ITEM #31**

STRATEGIC Mobility Solutions, Infrastructure, and Sustainability

PRIORITY:

AGENDA DATE: April 25, 2018

COUNCIL DISTRICT(S): 2

**DEPARTMENT:** Department of Aviation

CMO: Jody Puckett, 670-3390

MAPSCO: 34E

### **SUBJECT**

An ordinance amending Chapter 5, "Aircraft and Airports," of the Dallas City Code by adding Sections 5-31.1 and 5-64; (1) adding landing fees at Dallas Love Field for general aviation aircraft; (2) adding definitions; (3) providing for a customer facility charge ("CFC"); (4) providing for the administration and use of the CFC; (5) providing a penalty not to exceed \$500; (6) providing a saving clause; (7) providing a severability clause; and (8) providing effective and expiration dates — Financing: No cost consideration to the City

# **BACKGROUND**

This item amends Chapter 5, "Aircraft and Airports", by adding a landing fee for general aviation aircraft and imposing a Customer Facility Charge on airport rental car customers at Dallas Love Field.

Much of the 14 million square feet of pavement at Love Field is over 30 years old with increasing costs to prevent further deterioration and maintain compliance with Federal Aviation Administration regulations. Currently, all airfield costs (operations and maintenance such as rubber removal, pavement painting, sweeping, crack sealing) are disproportionately charged to commercial air carriers through the Landing Fee.

The Commercial Landing Fee is calculated by Annual Airfield Requirement (airfield costs less airfield revenues) divided by the Total Landed Weight of all Signatory Airlines. Commercial Air Carriers currently pay a landing fee of \$2.20 per 1,000 lbs. while General Aviation users pay fuel flow fees only. With the increasing air traffic at Dallas Love Field, the operations and maintenance costs are expected to increase.

# **BACKGROUND** (continued)

The Director of Aviation will determine the General Aviation Landing Fee using an 80/20 formula, with 80% of the fee comprised of Dallas Love Field's operation and maintenance costs attributable to general aviation aircraft landings and 20% of the fee attributable to the general aviation aircraft's landed weight. The fee will vary annually based on the operations and maintenance costs.

Section 5-64 amends the ordinance to begin collecting a (CFC), which is a user fee for those airport customers renting cars at Dallas Love Field.

Since 2014, Dallas Love Field Rental Car operations have been challenged with the lack of operating and vehicle storage space to meet demands; an increase in roadway congestion as a result of rental car companies using individually branded shuttle buses along with the pickup and return of rental cars along Herb Kelleher Way.

A potential solution for these challenges is the construction of a Consolidated Rental Car Facility (ConRAC). A ConRAC facility combines all rental car operations into a single facility. Preliminary data gathered from the on-airport rental car companies indicates that an approximately one million square foot facility and 25 acres of land is needed. Based on this information, five locations in close proximity to the airport have been identified.

Funds collected from the customer facility charge would allow the Department of Aviation to complete the necessary land and traffic studies for these five locations to determine the most appropriate site for a ConRAC, as well as, analyze future needs of the rental car industry at airports. The initial CFC to be collected during the study period is proposed at \$3.00 per transaction day. Once a site has been determined at the end of the study period, the \$3.00 per transaction day fee may be adjusted. This ordinance is set to expire after 24 months at which time a request to extend and/or increase the CFC will be submitted should the completed analysis find doing so warranted.

# PRIOR ACTION/REVIEW (COUNCIL, BOARDS, COMMISSIONS)

The Economic Development Committee was briefed on Rental Car Operations on May 2, 2016.

The Mobility Solutions, Infrastructure and Sustainability Committee was briefed on Customer Facility Charge on August 28, 2017.

The Mobility Solutions, Infrastructure and Sustainability Committee was briefed on General Aviation Landing Fee on October 9, 2017.

The Mobility Solutions, Infrastructure and Sustainability Committee was briefed by memorandum on Chapter 5 Amendments on April 23, 2018.

# **FISCAL INFORMATION**

No cost consideration to the City.

## ORDINANCE NO.

An ordinance amending Chapter 5, "Aircraft and Airports," of the Dallas City Code by adding Sections 5-31.1 and 5-64; adding landing fees at Dallas Love Field for general aviation aircraft; adding definitions; providing for a customer facility charge ("CFC"); providing for the administration and use of the CFC; providing a penalty not to exceed \$500; providing a saving clause; providing a severability clause; and providing effective and expiration dates.

WHEREAS, Dallas Love Field continues to serve more and more air carrier passengers and as a result, there is increased roadway and terminal congestion at the airport, including from air carrier passengers utilizing rental car services;

WHEREAS, consistent with its statement of policy in Section 5-57 of Chapter 5 of the Dallas City Code, the city seeks to study and implement ideas that will control traffic congestion, protect the public health and safety, preserve the airport infrastructure, and provide beneficial and convenient ground transportation services to air carrier passengers and other users at the airport;

WHEREAS, the customer facility charge will enable the city to study and implement those ideas at the airport; NOW, THEREFORE,

# BE IT ORDAINED BY THE CITY COUNCIL OF THE CITY OF DALLAS:

SECTION 1. That Article I, "In General," of Chapter 5, "Aircraft and Airports," of the Dallas City Code is amended by adding a new Section 5-31.1, "Landing Fees Charged for General Aviation Aircraft at Dallas Love Field," to read as follows:

# "SEC. 5-31.1 LANDING FEES CHARGED FOR GENERAL AVIATION AIRCRAFT AT DALLAS LOVE FIELD.

- (a) In this chapter, GENERAL AVIATION AIRCRAFT means an aircraft that is not a commercial aircraft, as defined in this chapter, on scheduled or non-scheduled flights.
- (b) Fees in this section must be paid by owners or operators of all general aviation aircraft landing at Dallas Love Field or using Dallas Love Field's facilities for landing aircraft.

- (c) An owner or operator of a general aviation aircraft that has executed an airport use and lease agreement shall pay fees, including landing fees, to the city in accordance with that agreement.
- (d) For each scheduled or non-scheduled landing, an owner or operator of a general aviation aircraft who has not executed an airport use and lease agreement shall pay to the city a fee per 1,000 pounds of certified gross landing weight. The director of aviation shall determine the fee using an 80/20 formula, with 80% of the fee comprised of Dallas Love Field's operation and maintenance costs attributable to general aviation aircraft landings and 20% of the fee attributable to the general aviation aircraft's landed weight. The director of aviation shall, on an annual basis, review the fee and make a recommendation to the city council if the director of aviation determines the fee formula should be amended.
- (e) An owner or operator of a general aviation aircraft shall transmit the fees required by this section to the director of aviation in a timely manner."

SECTION 2. That Article II, "Ground Transportation Services at Love Field Airport," of Chapter 5, "Aircraft and Airports," of the Dallas City Code is amended by adding a new Section 5-64 to read as follows:

#### "SEC. 5-64. CUSTOMER FACILITY CHARGE.

#### (a) Definitions. In this section:

- (1) AIRPORT CUSTOMER means a person who arrives at the airport and who enters into an agreement either (A) directly with an airport rental car company; or (B) with a third party, if that agreement with the third party was facilitated, arranged, or otherwise coordinated by an airport rental car company. A person qualifies as an airport customer regardless of whether the person receives the car at the airport, future ConRAC location, or at an off-airport location.
- (2) AIRPORT RENTAL CAR COMPANY means both an off-airport rental car company and an on-airport rental car company.
- (3) CFC means customer facility charge and is a user fee imposed on a transactional basis. The CFC does not constitute income, revenue, or assets of the airport rental car company, and is, at all times, property of the city.
- (4) COMMON TRANSPORTATION SYSTEM means a shared shuttle system dedicated solely to the transportation of airport customers between the passenger terminals and the ConRAC.
  - (5) ConRAC means a consolidated rental car facility.
  - (6) OFF-AIRPORT RENTAL CAR COMPANY means a person who provides

car rental services, including, but not limited to, peer-to-peer car rental services, and picks up, arranges, coordinates, or is an intermediary for the pick-up of the customer from the airport. An off-airport rental car company does not include an on-airport rental car company.

- (7) ON-AIRPORT RENTAL CAR COMPANY means a person who is a party to a concession contract with city to provide car rental services.
- (8) TRANSACTION DAY means a 24-hour period, or fraction thereof, that is subject to an agreement to which an airport customer is a party.
  - (b) <u>CFC amount</u>. An airport customer shall pay a CFC of \$3.00 per transaction day.
  - (c) Director's power and duties.
- (1) The director is authorized to implement and administer the CFC consistent with the policy of this article.
- (2) The director may deem an airport rental car company that fails to comply with this section in default, and recommend termination to the city council, of any agreement related to car rental services that the airport rental car company has with the city, regardless of whether the agreement incorporates this section.
  - (d) <u>Airport rental car company's duties</u>. The airport rental car company shall:
- (1) charge and collect from each airport customer the total amount of the CFC due under the airport rental car company contract at the time the final number of transaction days are determined and shall list the CFC separately on the invoice, describing it as a "Customer Facility Charge";
- (2) remit the total amount of the CFC along with supporting documentation in a format acceptable to the director by the following deadlines:
- (A) for an off-airport rental car company, the CFC shall be remitted directly to the city monthly, and not later than the 15<sup>th</sup> day of the month following the month in which the CFC was invoiced to the airport customer;
- (B) for an on-airport rental car company, the CFC shall be remitted pursuant to the terms of its concession contract with the city; and
- (3) maintain adequate records that account for the CFC charged to its customers and collected for the city, in accordance with generally accepted accounting principles, and make the records available to the city upon request of the director.
- (e) <u>Use of CFC</u>. The city may use the CFC to pay costs associated with studying, planning, designing, managing projects, and purchasing and improving property related to the development of a ConRAC and other rental car facilities for airport rental car companies. The

CFC may also be used to analyze the operational, physical, and financial feasibility of developing the ConRAC and other rental car facilities for airport rental car companies as well as for leasing property, construction costs, and common use transportation systems.

(f) <u>Expiration</u>. This section expires on July 1, 2020."

SECTION 3. That, unless specifically provided otherwise by this ordinance or by state law, a person violating a provision of this ordinance is, upon conviction, punishable by a fine not to exceed \$500.

SECTION 4. That Chapter 5 of the Dallas City Code shall remain in full force and effect, save and except as amended by this ordinance.

SECTION 5. That the terms and provisions of this ordinance are severable and are governed by Section 1-4 of Chapter 1 of the Dallas City Code, as amended.

SECTION 6. That any act done or right vested or accrued, or any proceeding, suit, or prosecution had or commenced in any action before the amendment or repeal of any ordinance, or part thereof, shall not be affected or impaired by amendment or repeal of any ordinance, or part thereof, and shall be treated as still remaining in full force and effect for all intents and purposes as if the amended or repealed ordinance, or part thereof, had remained in force.

SECTION 7. That this ordinance shall take effect on July 1, 2018, and it is accordingly so ordained.

APPROVED AS TO FORM:
LARRY E. CASTO, City Attorney
By
Assistant City Attorney
Passed