OCTOBER 26, 2011 CITY COUNCIL ADDENDUM CERTIFICATION

This certification is given pursuant to Chapter XI, Section 9 of the City Charter for the City Council Addendum dated October 26, 2011. We hereby certify, as to those contracts, agreements, or other obligations on this Agenda authorized by the City Council for which expenditures of money by the City are required, that all of the money required for those contracts, agreements, and other obligations is in the City treasury to the credit of the fund or funds from which the money is to be drawn, as required and permitted by the City Charter, and that the money is not appropriated for any other purpose.

Mary K. Suhm City Manager

Edward Scott City Controller

Date

10/20/k Date

2011 OCT 21 AM 11: 24

ADDENDUM CITY COUNCIL MILLING WEDNESDAY, OCTOBER 26, 2011 CITY SECRETARY DALLAS, TEXAS **CITY COUNCIL MEETING** 1500 MARILLA COUNCIL CHAMBERS, CITY HALL **DALLAS, TX 75201** 9:00 A.M.

REVISED ORDER OF BUSINESS

Agenda items for which individuals have registered to speak will be considered no earlier than the time indicated below:

9:00 a.m. INVOCATION AND PLEDGE OF ALLEGIANCE

OPEN MICROPHONE

CLOSED SESSION

MINUTES

Item 1

CONSENT AGENDA

Items 2 - 31, 34 - 39

CONSENT ADDENDUM

Items 1 - 5

ITEMS FOR INDIVIDUAL CONSIDERATION

No earlier than 9:15 a.m.

Items 40 - 43 Addendum Item 6

10:00 a.m. Speaking Engagement Southern Methodist University

PUBLIC HEARINGS AND RELATED ACTIONS

1:00 p.m.

Items 32, 33, 44 - 60

ADDENDUM CITY COUNCIL MEETING OCTOBER 26, 2011 CITY OF DALLAS 1500 MARILLA COUNCIL CHAMBERS, CITY HALL DALLAS, TEXAS 75201 9:00 A. M.

ADDITIONS:

Closed Session Attorney Briefings (Sec. 551.071 T.O.M.A.) - Regulatory and other legal issues related to gas drilling 6ES

CONSENT ADDENDUM

Business Development & Procurement Service

Co-Financial Advisory Services

Note: Addendum Item Nos. 1 and 2 must be considered collectively.

- * Authorize a five-year service contract for financial advisory services FirstSouthwest Company, most advantageous proposer of four - Not to exceed \$60,000 annually -Financing: Co-financial advisory fees to be paid from bond proceeds and Water Utilities Current Funds, contingent upon completion of each bond sale; fees for advisory services not related to bond issuance to be paid from Current Funds in an amount not to exceed \$300,000 (subject to annual appropriations)
- 2. * Authorize a five-year service contract for financial advisory services Estrada Hinojosa & Company, Inc., most advantageous proposer of four Not to exceed \$40,000 annually Financing: Co-financial advisory fees to be paid from bond proceeds and Water Utilities Current Funds, contingent upon completion of each bond sale; fees for advisory services not related to bond issuance to be paid from Current Funds in an amount not to exceed \$200,000 (subject to annual appropriations)

City Attorney's Office

 Authorize settlement of retaliation claims in the lawsuit styled <u>United States of America</u> and <u>The State of Texas ex rel.</u>, <u>Doug Moore v. City of Dallas and Southwest General</u> <u>Services of Dallas, LLC.</u>, Civil Action No. 3:09-CV-1452-O-BH - Not to exceed \$299,000 - Financing: Current Funds

ADDENDUM CITY COUNCIL MEETING OCTOBER 26, 2011

ADDITIONS: (Continued)

CONSENT ADDENDUM (Continued)

Office of Financial Services

4. Authorize adoption of the 2012 City Calendar - Financing: No cost consideration to the City

Sustainable Development and Construction

5. An ordinance amending Ordinance No. 28062, as amended by Ordinance No. 28171, which abandoned portions of a water main easement, a drainage easement, three storm sewer easements, Redfield Street, Lofland Street, Tex-Oak Avenue, a street easement and an alley located near the intersection of Harry Hines Boulevard and Lofland Street, to Dallas County Hospital District d/b/a Parkland Health and Hospital System, to extend the final replat and dedication requirements from 360 days to 540 days - Revenue: \$5,400 plus the \$20 ordinance publication fee

ITEMS FOR INDIVIDUAL CONSIDERATION

DESIGNATED PUBLIC SUBSIDY MATTERS

Housing/Community Services

6. Authorize the City Manager to purchase deed restrictions from Central Dallas Community Development Corporation, or its wholly owned subsidiary, to ensure affordable, permanent supportive housing units on the 1531 Malcolm X Boulevard property through December 31, 2027 - Not to exceed \$500,000 - Financing: 2005 Bond Funds

ADDENDUM CITY COUNCIL MEETING OCTOBER 26, 2011

CORRECTIONS:

<u>Note</u>: Agenda Item Nos. 32 & 33 to be considered as Public Hearings and Related Actions

Sustainable Development and Construction

Quiet Zone Along Union Pacific Rail Line Corridor

<u>Note</u>: Item Nos. 32 and 33 must be considered collectively.

- 32. * A resolution authorizing (1) an agreement with the Union Pacific Railroad Company for the elimination of an at-grade railroad crossing located at Urban Avenue at its intersection with the Union Pacific Railroad Tracks; (2) the receipt and deposit of funds in the amount of \$10,000 from the Union Pacific Railroad Company; and (3) establishment of appropriations in the amount of \$10,000 Not to \$10,000 Financing: Private Funds
- 33. * A public hearing to receive comments on the establishment of a Quiet Zone along the Union Pacific Rail Line Corridor; and at the close of the public hearing, adopt an ordinance for the An ordinance adopting closure of Urban Avenue at its intersection with the Union Pacific Railroad Tracks, a Supplemental Safety Measure required by the Federal Railroad Administration (FRA) Final Train Horn Rule 49 CFR Parts 222 and 229, with the intent to establish a Quiet Zone - Financing: No cost consideration to the City

ADDENDUM DATE October 26, 2011

| ITEM | [| IND | | | | | | | |
|------|----|-----|----------|------|-------|--------------|---------|--------|--|
| # | οк | DEF | DISTRICT | TYPE | DEPT. | DOLLARS | LOCAL | MWBE | DESCRIPTION |
| | | | | | PBD, | | | | Co-Financial Advisory Services: Authorize a five-year service contract for financial advisory services - |
| 1 | | | All | С | CON | \$300,000.00 | 100.00% | 0.00% | FirstSouthwest Company |
| | | | | | PBD, | | | | Co-Financial Advisory Services: Authorize a five-year service contract for financial advisory services - |
| 2 | | | All | С | CON | \$200,000.00 | 100.00% | 40.00% | Estrada Hinojosa & Company, Inc. |
| | | | | | | | | | Authorize settlement of retaliation claims in the lawsuit styled United States of America and The State of |
| | | | | | | | | | Texas ex rel., Doug Moore v. City of Dallas and Southwest General Services of Dallas, LLC., Civil Action |
| 3 | | | N/A | С | ATT | \$299,000.00 | NA | NA | No. 3:09-CV-1452-O-BH |
| 4 | | | N/A | С | OFS | NC | NA | NA | Authorize adoption of the 2012 City Calendar |
| 5 | | | 2 | С | DEV | REV \$5,400 | NA | NA | An ordinance amending Ordinance No. 28062, as amended by Ordinance No. 28171, which abandoned portions of a water main easement, a drainage easement, three storm sewer easements, Redfield Street, Lofland Street, Tex-Oak Avenue, a street easement and an alley located near the intersection of Harry Hines Boulevard and Lofland Street, to Dallas County Hospital District d/b/a Parkland Health and Hospital System, to extend the final replat and dedication requirements from 360 days to 540 days |
| 6 | | | 7 | I | HOU | \$500,000.00 | NA | | Authorize the City Manager to purchase deed restrictions from Central Dallas Community Development Corporation, or its wholly owned subsidiary, to ensure affordable, permanent supportive housing units on the 1531 Malcolm X Boulevard property through December 31, 2027 |

TOTAL \$1,299,000.00

ADDENDUM ITEM # 1,2

| KEY FOCUS AREA: | Make Government More Efficient, Effective and Economical |
|----------------------|--|
| AGENDA DATE: | October 26, 2011 |
| COUNCIL DISTRICT(S): | All |
| DEPARTMENT: | Business Development & Procurement Services City Controller |
| CMO: | Jeanne Chipperfield, 670-7804 |
| MAPSCO: | N/A |

SUBJECT

Co-Financial Advisory Services

- * Authorize a five-year service contract for financial advisory services FirstSouthwest Company, most advantageous proposer of four - Not to exceed \$60,000 annually - Financing: Co-financial advisory fees to be paid from bond proceeds and Water Utilities Current Funds, contingent upon completion of each bond sale; fees for advisory services not related to bond issuance to be paid from Current Funds in an amount not to exceed \$300,000 (subject to annual appropriations)
- * Authorize a five-year service contract for financial advisory services Estrada Hinojosa & Company, Inc., most advantageous proposer of four - Not to exceed \$40,000 annually - Financing: Co-financial advisory fees to be paid from bond proceeds and Water Utilities Current Funds, contingent upon completion of each bond sale; fees for advisory services not related to bond issuance to be paid from Current Funds in an amount not to exceed \$200,000 (subject to annual appropriations)

BACKGROUND

This service contract will provide the financial advisory services to assist in the preparation for and sale of bonds, presentations to bond rating agencies, formulation of financing strategy and related aspects of capital budgeting and planning, as well as other financial advice as needed.

The City has contracted with a financial advisor since 1957 for the following services:

- assist with the preparations for and sale of bonds
- assist with preparations for and presentations to bond rating agencies
- assist with certain aspects of capital budgeting and planning
- provide other financial assistance and advice as needed

BACKGROUND (Continued)

An eight member evaluation committee was selected from the following departments:

| • | Aviation | (1) |
|---|---|-----|
| • | City Controller's Office | (1) |
| • | Convention and Event Services | (1) |
| • | Economic Development | (1) |
| • | Office of Financial Services | (1) |
| • | Water Utilities | (1) |
| • | Business Development and Procurement Services | (2) |

*Business Development and Procurement Services evaluated the cost and the Business Inclusion and Development Plan.

The proposer's responses were evaluated based on the following criteria:

| • | Business Inclusion and Development Plan | 15% |
|---|---|-----|
| • | Qualifications, Time Commitments and Availability | 15% |
| • | Demonstrated Understanding of City's Needs | 20% |
| • | Capability, Experience, and Reputation | 20% |
| • | Fees | 30% |

As part of the solicitation process and in an effort to increase competition, Business Development and Procurement Services (BDPS) used its procurement system to send out 726 email bid notifications to vendors registered under respective commodities. To further increase competition, BDPS uses historical solicitation information, the internet, and vendor contact information obtained from user departments to contact additional vendors by phone. Additionally, in an effort to secure more bids, notifications were sent by the BDPS' ResourceLINK Team (RLT) to 25 chambers of commerce, the DFW Minority Business Council and the Women's Business Council – Southwest, to ensure maximum vendor outreach.

PRIOR ACTION/REVIEW (COUNCIL, BOARDS, COMMISSIONS)

On October 17, 2011, the Budget, Finance and Audit Committee was briefed.

On November 10, 2010, City Council approved a nine-month extension of the service contract for financial advisory services with FirstSouthwest Company by Resolution No. 10-2866.

On November 10, 2010, City Council approved a nine-month extension of the service contract for financial advisory services with Estrada, Hinojosa & Company, Inc. by Resolution No. 10-2867.

PRIOR ACTION/REVIEW (COUNCIL, BOARDS, COMMISSIONS) (Continued)

On January 25, 2006, City Council approved a five-year service contract for financial advisory services and arbitrage rebate computation services with FirstSouthwest Company by Resolution No. 06-0318.

On January 25, 2006, City Council approved a five-year service contract for financial advisory services with Estrada Hinojosa & Company, Inc. by Resolution No. 06-0319.

FISCAL INFORMATION

\$500,000.00 - Current Funds (subject to annual appropriations)

Fees for financial advisory services in connection with the issuance, sale and delivery of the City's bonds are contingent upon the sale and delivery of the bonds and are payable from bond proceeds or Water Utilities Current Funds.

M/WBE INFORMATION

- 174 Vendors contacted
- 172 No response
 - 2 Response (Bid)
 - 0 Response (No bid)
 - 1 Successful

726 - M/WBE and Non-M/WBE vendors were contacted

The recommended awardees have fulfilled the good faith requirements set forth in the Business Inclusion and Development (BID) Plan adopted by Council Resolution No. 08-2826 as amended.

ETHNIC COMPOSITION

FirstSouthwest Company

| White Male | 155 | White Female | 139 |
|---------------|-----|-----------------|-----|
| Black Male | 17 | Black Female | 17 |
| Hispanic Male | 13 | Hispanic Female | 23 |
| Other Male | 8 | Other Female | 5 |

Estrada Hinojosa & Company, Inc.

| White Male | 9 | White Female | 2 |
|---------------|----|-----------------|---|
| Black Male | 2 | Black Female | 2 |
| Hispanic Male | 15 | Hispanic Female | 8 |
| Other Male | 0 | Other Female | 0 |

PROPOSAL INFORMATION

The following proposals were received from solicitation number BSZ1114 and were opened on July 27, 2011. This contract is being awarded in its entirety to the most advantageous proposer.

*Denotes successful proposers in a joint venture

| <u>Proposers</u> | <u>Address</u> | <u>Score</u> |
|--------------------------------------|---|--------------|
| *FirstSouthwest Company | 324 North St. Paul Street Suite 800 Dallas, TX 75201 | 92.8 |
| *Estrada Hinojosa & Company, Inc. | 1717 Main Street Suite 4700 Dallas, TX 75201 | 92.8 |
| Public Financial Management, Inc. | 60 Broad Street, Suite 3602 New York, NY 10004 | 89.8 |
| TKG & Associates, LLC. | 325 North St. Paul Street Suite 2600 A Dallas, TX 75201 | 70.9 |
| Specialized Public Finance, Inc. | 4925 Greenville Avenue Suite 465 Dallas, TX 75206 | 60.9 |

OWNERS

FirstSouthwest Company

Hill A. Feinberg, Chairman David A. Commons, Senior Vice President Brian L. Wittneben, Secretary Joseph L. Brawner, Treasurer

Estrada Hinojosa & Company, Inc.

Noe Hinojosa, Jr., President Donald J. Gonzales, Treasurer

BUSINESS INCLUSION AND DEVELOPMENT PLAN SUMMARY

PROJECT: Authorize a five-year service contract for financial advisory services – FirstSouthwest Company, most advantageous proposer of four - Not to exceed \$60,000 annually - Financing: Co-financial advisory fees to be paid from bond proceeds and Water Utilities Current Funds, contingent upon completion of each bond sale; fees for advisory services not related to bond issuance to be paid from Current funds in an amount not to exceed \$300,000 (subject to annual appropriations)

Authorize a five-year service contract for financial advisory services - Estrada Hinojosa & Company, Inc., most advantageous proposer of four -Not to exceed \$40,000 annually - Financing: Co-financial advisory fees to be paid from bond proceeds and Water Utilities Current Funds, contingent upon completion of each bond sale; fees for advisory services not related to bond issuance to be paid from Current funds in an amount not to exceed \$200,000 (subject to annual appropriations)

FirstSouthwest Company is a local, non-minority firm, has signed the "Business Inclusion & Development" documentation, and proposes to use their own workforce. Estrada Hinojosa & Company, Inc. is a local, minority firm, has signed the "Business Inclusion & Development" documentation, and proposes to use their own workforce. PROJECT CATEGORY: Other Services

LOCAL/NON-LOCAL CONTRACT SUMMARY

| | <u>Amount</u> | | Percent |
|--|------------------------|---------------|------------------|
| Total local contracts Total non-local contracts | \$500,000.00 \$0.00 | | 100.00% 0.00% |
| TOTAL CONTRACT | \$500,000.00 | | 100.00% |
| LOCAL/NON-LOCAL M/WBE PARTICIPA | TION | | |
| Local Contractors / Sub-Contractors | | | |
| Local | Certification | <u>Amount</u> | Percent |

| Looui | oortinoation | 7 through | |
|----------------------------------|----------------|--------------|--------|
| Estrada Hinojosa & Company, Inc. | HMMB50808Y1012 | \$200,000.00 | 40.00% |
| Total Minority - Local | | \$200,000.00 | 40.00% |

Non-Local Contractors / Sub-Contractors

None

TOTAL M/WBE CONTRACT PARTICIPATION

| | <u>Local</u> | Percent | Local & Non-Local | Percent |
|-------------------|--------------|---------|-------------------|---------|
| African American | \$0.00 | 0.00% | \$0.00 | 0.00% |
| Hispanic American | \$200,000.00 | 40.00% | \$200,000.00 | 40.00% |
| Asian American | \$0.00 | 0.00% | \$0.00 | 0.00% |
| Native American | \$0.00 | 0.00% | \$0.00 | 0.00% |
| WBE | \$0.00 | 0.00% | \$0.00 | 0.00% |
| Total | \$200,000.00 | 40.00% | \$200,000.00 | 40.00% |

October 26, 2011

WHEREAS, on January 25, 2006, City Council approved a five-year service contract for financial advisory services and arbitrage rebate computation services with FirstSouthwest Company by Resolution No. 06-0318; and,

WHEREAS, on November 10, 2010, City Council approved a nine-month extension of the service contract for financial advisory services with FirstSouthwest Company by Resolution No. 10-2866;

NOW, THEREFORE,

BE IT RESOLVED BY THE CITY COUNCIL OF THE CITY OF DALLAS:

Section 1. That the City Manager is authorized to execute a service contract with FirstSouthwest Company (VS000066870) for financial advisory services for a term of five years in an amount not to exceed \$60,000.00 annually, upon approval as to form by the City Attorney. If the service was bid or proposed on an as needed, unit price basis for performance of specified tasks, payment to FirstSouthwest Company shall be based only on the amount of the services directed to be performed by the City and properly performed by FirstSouthwest Company under the contract.

Section 2. That the City Controller is authorized to disburse funds in an amount not to exceed \$300,000.00 (subject to annual appropriations).

Section 3. That this resolution shall take effect immediately from and after its passage in accordance with the provisions of the Charter of the City of Dallas and it is accordingly so resolved.

October 26, 2011

WHEREAS, on January 25, 2006, City Council approved a five-year service contract for financial advisory services with Estrada Hinojosa & Company, Inc. by Resolution No. 06-0319; and,

WHEREAS, on November 10, 2010, City Council approved a nine-month extension of the service contract for financial advisory services with Estrada Hinojosa & Company, Inc. by Resolution No. 10-2867;

NOW, THEREFORE,

BE IT RESOLVED BY THE CITY COUNCIL OF THE CITY OF DALLAS:

Section 1. That the City Manager is authorized to execute a service contract with Estrada Hinojosa & Company, Inc. (259910) for financial advisory services for a term of five years in an amount not to exceed \$40,000.00 annually, upon approval as to form by the City Attorney. If the service was bid or proposed on an as needed, unit price basis for performance of specified tasks, payment to Estrada Hinojosa & Company, Inc. shall be based only on the amount of the services directed to be performed by the City and properly performed by Estrada Hinojosa & Company, Inc. under the contract.

Section 2. That the City Controller is authorized to disburse funds in an amount not to exceed \$200,000.00 (subject to annual appropriations).

Section 3. That this resolution shall take effect immediately from and after its passage in accordance with the provisions of the Charter of the City of Dallas and it is accordingly so resolved.

| | ADDENDUM ITEM # 3 |
|----------------------|--|
| KEY FOCUS AREA: | Make Government More Efficient, Effective and Economical |
| AGENDA DATE: | October 26, 2011 |
| COUNCIL DISTRICT(S): | N/A |
| DEPARTMENT: | City Attorney's Office |
| CMO: | Thomas P. Perkins, Jr., 670-3491 |
| MAPSCO: | N/A |
| | |

SUBJECT

Authorize settlement of retaliation claims in the lawsuit styled <u>United States of America</u> and The State of Texas ex rel., Doug Moore v. City of Dallas and Southwest General <u>Services of Dallas, LLC.</u>, Civil Action No. 3:09-CV-1452-O-BH - Not to exceed \$299,000 - Financing: Current Funds

BACKGROUND

Plaintiffs filed a lawsuit against the City and its vendor under the False Claims Act, Texas Medicaid Fraud Prevention Act, and the Texas Whistleblower Act for violations in overbilling ambulance transports and for wrongful termination. The City corrected its billing and has settled with the Federal Government for the overbilling of Medicare and Medicaid.

PRIOR ACTION/REVIEW (COUNCIL, BOARDS, COMMISSIONS)

Council authorized settlement with the United States and the State of Texas for ambulance overbilling claims on May 4, 2011, by Resolution No. 11-1258.

Council authorized settlement of attorney fees and expenses attributable to settled False Claims Act allegations on June 8, 2011, by Resolution No. 11-1574.

Council was briefed in Closed Session on October 5, 2011.

FISCAL INFORMATION

Funding for this item is budgeted in the current fiscal year.

\$299,000.00 - Current Funds

October 26, 2011

WHEREAS, on May 4, 2011, the City Council authorized settlement with the United States and the State of Texas for ambulance overbilling claims, by Resolution No. 11-1258; and,

WHEREAS, on June 8, 2011, the City Council authorized settlement of attorney's fees and expenses attributable to settled False Claims Act allegations, by Resolution No. 11-1574; and,

WHEREAS, the Plaintiff has agreed to settle his retaliation claims, attorney's fees and costs in this lawsuit with prejudice and with no admission of liability on the part of the City for the amount of \$299,000.00; **Now, Therefore,**

BE IT RESOLVED BY THE CITY COUNCIL OF THE CITY OF DALLAS:

Section 1. That settlement with prejudice of Plaintiff's claims in the lawsuit styled United States of America and The State of Texas ex rel., Doug Moore v. City of Dallas and Southwest General Services of Dallas, LLC., Civil Action No. 3:09-CV-1452-O-BH, in an amount of \$299,000.00 is hereby approved.

Section 2. That the City Controller is authorized to pay the law firm of Frank Haron Weiner PLC, the amount of \$299,000.00 from Fund 0192, Dept. ORM, Unit. 3890, Obj. 3521, Vendor MVATT001.

Section 3. That this resolution shall take effect immediately from and after its passage in accordance with the provisions of the Charter of the City of Dallas, and it is accordingly so resolved.

ADDENDUM ITEM # 4

| Make Government More Efficient, Effective and Economic |
|--|
| October 26, 2011 |
| N/A |
| Office of Financial Services |
| Jeanne Chipperfield, 670-7804 |
| N/A |
| |

SUBJECT

Authorize adoption of the 2012 City Calendar - Financing: No cost consideration to the City

BACKGROUND

Resolution No. 89-3796 requires the City Council to adopt an annual calendar. Resolution No. 90-2673 establishes the annual July recess. The City Calendar includes all City Council briefing and agenda meetings, budget briefings and workshops, Council Committee meetings, and City holidays. The City Calendar is available on the City's website at www.dallascityhall.com and is made available in the Office of Financial Services to all citizens who request copies.

PRIOR ACTION/REVIEW (COUNCIL, BOARDS, COMMISSIONS)

The City Council was briefed on October 19, 2011.

FISCAL INFORMATION

No cost consideration to the City.

October 26, 2011

WHEREAS, it is the desire of the City to improve the efficiency of our municipal operations by adopting an annual City Calendar; and

WHEREAS, it is the responsibility of the City Manager's Office to prepare an annual City Calendar each year for the upcoming calendar year; and

WHEREAS, the annual City Calendar should be presented to the City Council for adoption in October of each year for the upcoming calendar year; and

WHEREAS, the annual City Calendar should include all City Council briefing and agenda meetings, budget briefings and workshops, Council Committee meetings, and City holidays; and

WHEREAS, the City Calendar should be updated periodically to incorporate any additions and/or changes in the schedule of meetings; and

WHEREAS, the City Calendar should be made available to all citizens, upon request, in the Office of Financial Services;

Now, Therefore,

BE IT RESOLVED BY THE CITY COUNCIL OF THE CITY OF DALLAS:

Section 1. That the Dallas City Council, in observance of national holidays, authorizes the cancellation of the City Council meetings on November 21 and December 26, 2012.

Section 2. That the Dallas City Council also authorizes the cancellation of City Council meeting days on February 29, May 30, August 29, and October 31, 2012, which fall on the fifth Wednesday of the month.

Section 3. That the Council and Council-appointed boards and commissions shall, for the purpose of allowing members time for vacation and personal matters, recess and hold no meetings for the second and third full weeks in March 2012 and for the month of July 2012 other than called meetings, meetings required by law, or meetings to address issues on which there are contractual, State, or Federal requirements for timely action.

Section 4. That the Dallas City Council adopts the 2012 City Calendar per Attachment A.

Section 5. That this resolution shall take effect immediately from and after its passage in accordance with the provisions of the Charter of the City if Dallas and it is accordingly so resolved.

| Ja | nuary | | | | | |
|----------------------------|--|---|--|---|---|-----|
| Sun | Mon | Тие | Wed | Thu | Fri | Sat |
| 1 New Year's Day | 2 Council Committee Meetings Cancelled New Year's Day City Holiday | 3 | 4 Council Briefing 9:00am | 5 | 6 | 7 |
| 8 | 9 Council Committees: 9:30am-Quality of Life & Government Services 11:00am-Public Safety 1:00pm-Transportation & Environment 3:00pm-Trinity River Corridor Project | 10 | 11 Council Agenda 9:00am | 12 | 13 | 14 |
| 15 | 16 Council Committee Meetings Moved Martin Luther King, Jr. Day City Holiday | 17 Council Committees: 9:00am-Economic Development 11:00am-Housing 1:00pm-Budget, Finance & Audit 3:00pm-Arts, Culture & Libraries | 18 Council Briefing 9:00am Budget Workshop U.S. Conference of Mayors Washington, DC Winter Meeting | U.S. Conference of Mayors Washington, D.C. Winter Meeting | 20 U.S. Conference of Mayors Washington, D.C. Winter Meeting | 21 |
| 22 | 23 Council Committees: 9:30am-Quality of Life & Government Services 11:00am-Public Safety 1:00pm-Transportation & Environment | 24 | 25 Council Agenda 9:00am | 26 | 27 | 28 |
| 29 | 30 | 31 | | | | |



| Fe | bruary | | | | | |
|-----|---|---|--|-----|-----|-----|
| Sun | Mon | Tue | Wed | Thu | Fri | Sat |
| | | | 1 Council Briefing 9:00am | 2 | 3 | 4 |
| 5 | 6 Council Committees: 9:00am-Economic Development 11:00am-Housing 1:00pm-Budget, Finance & Audit | 7 | 8 Council Agenda 9:00am | 9 | 10 | 11 |
| 12 | 13 Council Committees: 9:30am-Quality of Life & Government Services 11:00am-Public Safety 1:00pm-Transportation & Environment 3:00pm-Trinity River Corridor Project | 14 | 15 Council Briefing 9:00am | 16 | 17 | 18 |
| 19 | 20 Council Committee Meetings Moved Presidents' Day City Holiday | 21 Council Committees: 9:00am-Economic Development 11:00am-Housing 1:00pm-Budget, Finance & Audit 3:00pm-Arts, Culture & Libraries | 22 Council Agenda 9:00am | 23 | 24 | 25 |
| 26 | 27 Council Committees: 9:30am-Quality of Life & Government Services 11:00am-Public Safety 1:00pm-Transportation & Environment | 28 | 29 Fifth Wednesday – No City Council Meeting | | | |



| | arch | | | | | |
|--|---|---|---|----------------------|----------------|--|
| Sun | Mon | Tue | Wed | Thu | Fri | Sat |
| | | | | 1 | 2 | 3 |
| 4 | 5 Council Committees: 9:00am-Economic Development 11:00am-Housing 1:00pm-Budget, Finance & Audit | 6 | 7 Council Briefing 9:00am | 8 | 9 | 10 |
| 11 | 12 | 13 | 14 | 15 | 16 | National League of Cities Conference – Washington, D.C. 17 |
| National League of Cities Conference – Washington, D.C. | Council Committee Meetings Cancelled Council Recess National League of Cities Conference – Washington, D.C | Council Recess National League of Cities Conference – Washington, D.C | City Council Meeting Cancelled Council Recess National League of Cities Conference – Washington, D.C | Council Recess | Council Recess | 1/ |
| 18 | 19 Council Committee Meetings Cancelled Council Recess | 20 Council Recess | 21 City Council Meeting Cancelled Council Recess | 22 Council Recess | Council Recess | 24 |
| 25 | 26 Council Committees: 9:30am-Quality of Life & Government Services 11:00am-Public Safety 1:00pm-Transportation & Environment | 27 | 28 Council Agenda 9:00am Budget Public Hearing | 29 | 30 | 31 |



| | April | | | | | |
|--------------------|--|-----|---|-----|---|--|
| Sun | Mon | Tue | Wed | Thu | Fri | Sat |
| 1 | 2 Council Committees: 9:00am-Economic Development 11:00am-Housing 1:00pm-Budget, Finance & Audit | 3 | 4. Council Briefing 9:00am | 5 | 6 Good Friday Passover (Begins at Sundown) | 7 Passover Second Night Seder |
| 8 Easter | 9 Council Committees: 9:30am-Quality of Life & Government Services 11:00am-Public Safety 1:00pm-Transportation & Environment 3:00pm-Trinity River Corridor Project | 10 | 11 Council Agenda 9:00am | 12 | 13 | 14 |
| 15 | 16 Council Committees: 9:00am-Economic Development 11:00am-Housing 1:00pm-Budget, Finance & Audit 3:00pm-Arts, Culture & Libraries | 17 | 18 Council Briefing 9:00am | 19 | 20 | 21 |
| 22 | 23 Council Committees: 9:30am-Quality of Life & Government Services 11:00am-Public Safety 1:00pm-Transportation & Environment | 24 | 25 Council Agenda 9:00am | 26 | 27 | 28 |
| 29 | 30 | | | | | |



| | May | | | | | |
|-----|---|-----|---|-----|-----|-----|
| Sun | Mon | Tue | Wed | Thu | Fri | Sat |
| | | 1 | 2 Council Briefing 9:00am | 3 | 4 | 5 |
| 6 | 7 Council Committees: 9:00am-Economic Development 11:00am-Housing 1:00pm-Budget, Finance & Audit | 8 | 9 Council Agenda 9:00am | 10 | 11 | 12 |
| 13 | 14 Council Committees: 9:30am-Quality of Life & Government Services 11:00am-Public Safety 1:00pm-Transportation & Environment 3:00pm-Trinity River Corridor Project | 15 | 16 Council Briefing 9:00am Budget Workshop | 17 | 18 | 19 |
| 20 | 21 Council Committees: 9:00am-Economic Development 11:00am-Housing 1:00pm-Budget, Finance & Audit 3:00pm-Arts, Culture & Libraries | 22 | 23 Council Agenda 9:00am Budget Public Hearing | 24 | 25 | 26 |
| 27 | 28 Council Committee Meetings Cancelled Memorial Day City Holiday | 29 | 30 Fifth Wednesday – No City Council Meeting | 31 | | |



| | June | | | | | |
|-----|---|-----|--|--|--|-----|
| Sun | Mon | Tue | Wed | Thu | Fri | Sat |
| | | | | | 1 | 2 |
| 3 | 4 Council Committees: 9:00am-Economic Development 11:00am-Housing 1:00pm-Budget, Finance & Audit | 5 | 6 Council Briefing 9:00am | 7 | 8 | 9 |
| 10 | 11 Council Committees: 9:30am-Quality of Life & Government Services 11:00am-Public Safety 1:00pm-Transportation & Environment 3:00pm-Trinity River Corridor Project | 12 | 13 Council Agenda 9:00am U.S. Conference of Mayors Orlando, FL | U.S. Conference of Mayors Orlando, FL | 15 U.S. Conference of Mayors Orlando, FL | 16 |
| 17 | 18 Council Committees: 9:00am-Economic Development 11:00am-Housing 1:00pm-Budget, Finance & Audit 3:00pm-Arts, Culture & Libraries | 19 | 20 Council Briefing 9:00am Budget Workshop | 21 | 22 | 23 |
| 24 | 25 Council Committees: 9:30am-Quality of Life & Government Services 11:00am-Public Safety 1:00pm-Transportation & Environment | 26 | 27 Council Agenda 9:00am | 28 | 29 | 30 |



| | July | | | | | |
|-----|--|-----|--|-----|----------------------|-----|
| Sun | Mon | Tue | Wed | Thu | Fri | Sat |
| 1 | 2 Council Recess Per Resolution 90-2673 Passed August 22, 1990 | 3 | 4 Council Recess Per Resolution 90-2673 Passed August 22, 1990 Independence Day City Holiday | 5 | 6 | 7 |
| 8 | 9 Council Recess Per Resolution 90-2673 Passed August 22, 1990 | 10 | 11 Council Recess Per Resolution 90-2673 Passed August 22, 1990 | 12 | 13 | 14 |
| 15 | 16 Council Recess Per Resolution 90-2673 Passed August 22, 1990 | 17 | 18 Council Recess Per Resolution 90-2673 Passed August 22, 1990 | 19 | 20 Ramadan Begins | 21 |
| 22 | 23 Council Recess Per Resolution 90-2673 Passed August 22, 1990 | 24 | 25 Council Recess Per Resolution 90-2673 Passed August 22, 1990 | 26 | 27 | 28 |
| 29 | 30 | 31 | | | | |



2012

| Α | ugust | | | | | |
|-----|---|---|--|---------------------|--|-----------------|
| Sun | Mon | Tue | Wed 1 | <i>Thu</i> 2 | Fri 3 | Sat 4 |
| 5 | 6 Council Committees: 9:00am-Economic Development 11:00am-Housing 1:00pm-Budget, Finance & Audit | 7 | Council Briefing 9:00am 8 Council Agenda 9:00am | 9 | 10 | 11 |
| 12 | 13 Council Committee Meetings Moved 9:00am Council Budget Workshop Presentation of City Manager's Recommended Budget | 14 Council Committees: 9:30am-Quality of Life & Government Services 11:00am-Public Safety 1:00pm-Transportation & Environment 3:00pm-Trinity River Corridor Project | 15 Council Briefing 9:00am Budget Workshop | 16 | 17 | 18 |
| 19 | Budget Town Hall Meetings Begin – TBA 20 Council Committees: 9:00am-Economic Development 11:00am-Housing 1:00pm-Budget, Finance & Audit 3:00pm-Arts, Culture & Libraries | 21 | 22 Council Agenda 9:00am Budget Public Hearing | 23 | 24 | 25 |
| 26 | 27 Council Committee Meetings Moved 9:00am Council Budget Workshop | 28 Council Committees: 9:30am-Quality of Life & Government Services 11:00am-Public Safety 1:00pm-Transportation & Environment | 29 Fifth Wednesday – No City Council Meeting | 30 | 31 Civilian Employees Mandatory City Leave Day | |

September Tue Wed Thu Fri Sat 1

| 2 | 3 Council Committee Meetings Moved Labor Day/Cesar E. Chavez Day City Holiday | 4 Council Committees: 9:00am-Economic Development 11:00am-Housing 1:00pm-Budget, Finance & Audit 3:00pm-Arts, Culture & Libraries Budget Town Hall Meetings End | 5 Council Briefing 9:00am Vote to adopt Budget 1 st Reading | 6 | 7 | 8 |
|--------------------------------|---|---|---|---|-----|------|
| 9 | 10 Council Committee Meetings Moved 9:00am Council Budget Amendments Workshop | 11 Council Committees: 9:30am-Quality of Life & Government Services 11:00am-Public Safety 1:00pm-Transportation & Environment 3:00pm-Trinity River Corridor Project | 12 Council Agenda 9:00am | 13 | 14 | 15 |
| 16 Rosh Hashanah (Begins at | 17 Council Committees: 9:00am-Economic Development 11:00am-Housing 1:00pm-Budget, Finance & Audit Rosh Hashanah | 18 Rosh Hashanah | 19 Council Briefing 9:00am Budget Adoption 2 nd Reading | 20 | 21 | 22 |
| <u>Sundown</u>) 23 | 24 Council Committees: 9:30am-Quality of Life & Government Services 11:00am-Public Safety 1:00pm-Transportation & Environment | 25 Yom Kippur (Begins at Sundown) | 26 Council Agenda 9:00am Yom Kippur | 27 | 28 | 29 |
| 30 | | Note: Council Agenc and Council Briefing | da Meetings are held in and Committee meeting | Council Chambers gs are held in Room 6ES | · 2 | .012 |

Sun

Mon

| | ctober | | | | | |
|-----|---|-----|---|-----|-----|-----|
| Sun | Mon | Tue | Wed | Thu | Fri | Sat |
| | L Council Committees: 9:00am-Economic Development 11:00am-Housing 1:00pm-Budget, Finance & Audit | 2 | 3 Council Briefing 9:00am | 4 | 5 | 6 |
| 7 | 8 Council Committees: 9:30am-Quality of Life & Government Services 11:00am-Public Safety 1:00pm-Transportation & Environment 3:00pm-Trinity River Corridor Project | 9 | 10 Council Agenda 9:00am | 11 | 12 | 13 |
| 14 | 15 Council Committees: 9:00am-Economic Development 11:00am-Housing 1:00pm-Budget, Finance & Audit 3:00pm-Arts, Culture & Libraries | 16 | 17 Council Briefing 9:00am | 18 | 19 | 20 |
| 21 | 22 Council Committees: 9:30am-Quality of Life & Government Services 11:00am-Public Safety 1:00pm-Transportation & Environment | 23 | 24 Council Agenda 9:00am | 25 | 26 | 27 |
| 28 | 29 | 30 | 31 Fifth Wednesday – No City Council Meeting | | | |

Note: Council Agenda Meetings are held in Council Chambers and Council Briefing and Committee meetings are held in Room 6ES



| No | vember | | | | | |
|-----|--|---|---|---|--|-----------------|
| Sun | Mon | Tue | Wed | Thu 1 | Fri 2 | Sat 3 |
| | | | | 1 | 2 | 5 |
| 4 | 5 Council Committees: 9:00am-Economic Development 11:00am-Housing 1:00pm-Budget, Finance & Audit | 6 | 7 Council Briefing 9:00am | 8 | 9 | 10 |
| 11 | 12 Council Committee Meetings Cancelled | 13 | 14 City Council Agenda Meeting Moved to November 12 th | 15 | 16 | 17 |
| | Council Agenda 9:00am | Texas Municipal League Annual Conference – Grapevine, TX | Texas Municipal League Annual Conference – Grapevine, TX | Texas Municipal League Annual Conference – Grapevine, TX | Texas Municipal League Annual Conference – Grapevine, TX | |
| 18 | 19 Council Committee Meetings Cancelled | 20 | 21 City Council Meeting Cancelled | 22 Thanksgiving Day City Holiday | 23 September 11 th Remembrance Day/Day after Thanksgiving Day City Holiday | 24 |
| 25 | 26 Council Committee Meetings Cancelled | 27 | 28 City Council Agenda Meeting Moved to November 26 th | 29 | 30 | |
| | Council Agenda 9:00am | National League of Cities Conference – Boston, MA | National League of Cities Conference – Boston, MA | National League of Cities Conference – Boston, MA | National League of Cities Conference – Boston, MA | |

Note: Council Agenda Meetings are held in Council Chambers and Council Briefing and Committee meetings are held in Room 6ES



| | cember | | | | | |
|----------------------|---|----------------------------------|---|-----|-----|---|
| Sun | Mon | Tue | Wed | Thu | Fri | Sat |
| | | | | | | 1 National League of Cities Conference – Boston, MA |
| 2 | 3 Council Committees: 9:00am-Economic Development 11:00am-Housing 1:00pm-Budget, Finance & Audit | 4 | 5 Council Briefing 9:00am | 6 | 7 | 8 Eight Days of Hanukkah (Begins at Sundown) |
| 9 Hanukkah | 10 Council Committees: 9:30am-Quality of Life & Government Services 11:00am-Public Safety 1:00pm-Transportation & Environment 3:00pm-Trinity River Corridor Project | 11 | 12 Council Agenda 9:00am | 13 | 14 | 15 |
| 16 | 17 Council Committee Meetings Cancelled | 18 | 19 City Council Meeting Cancelled | 20 | 21 | 22 |
| 23 | 24 Council Committee Meetings Cancelled | 25 Christmas Day City Holiday | 26 City Council Meeting Cancelled | 27 | 28 | 29 |
| 30 | 31 | | nda Meetings are held in 6 g and Committee meeting | | S | 2012 |

ADDENDUM ITEM # 5

| nd Construction |
|-----------------|
| |
| |
| 1 |

SUBJECT

An ordinance amending Ordinance No. 28062, as amended by Ordinance No. 28171, which abandoned portions of a water main easement, a drainage easement, three storm sewer easements, Redfield Street, Lofland Street, Tex-Oak Avenue, a street easement and an alley located near the intersection of Harry Hines Boulevard and Lofland Street, to Dallas County Hospital District d/b/a Parkland Health and Hospital System, to extend the final replat and dedication requirements from 360 days to 540 days - Revenue: \$5,400 plus the \$20 ordinance publication fee

BACKGROUND

This item authorizes the amendment of Ordinance No. 28062, as amended by Ordinance No. 28171, which abandoned portions of a water main easement, a drainage easement, three storm sewer easements, Redfield Street, Lofland Street, Tex-Oak Avenue, a street easement and an alley, located near the intersection of Harry Hines Boulevard and Lofland Street, to Dallas County Hospital District d/b/a Parkland Health and Hospital System, the abutting owner. This amendment will allow for the extension of the final replat and dedication requirements from 360 days to 540 days.

PRIOR ACTION/REVIEW (COUNCIL, BOARDS, COMMISSIONS)

On April 27, 2011, City Council approved Ordinance No. 28171 which extended the final replat and dedication requirement from 180 days to 360 days.

On November 10, 2010, City Council approved Ordinance No. 28062.

FISCAL INFORMATION

Revenue: \$5,400 plus the \$20 ordinance publication fee

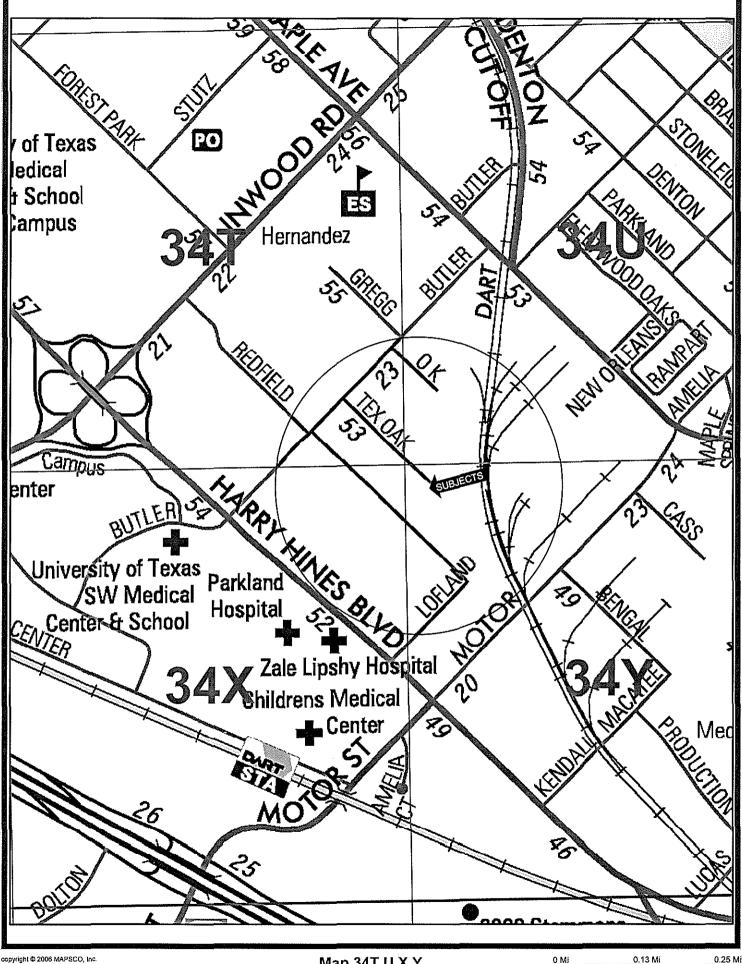
<u>OWNER</u>

Dallas County Hospital District d/b/a Parkland Health & Hospital System

John Dragovits, Chief Financial Officer

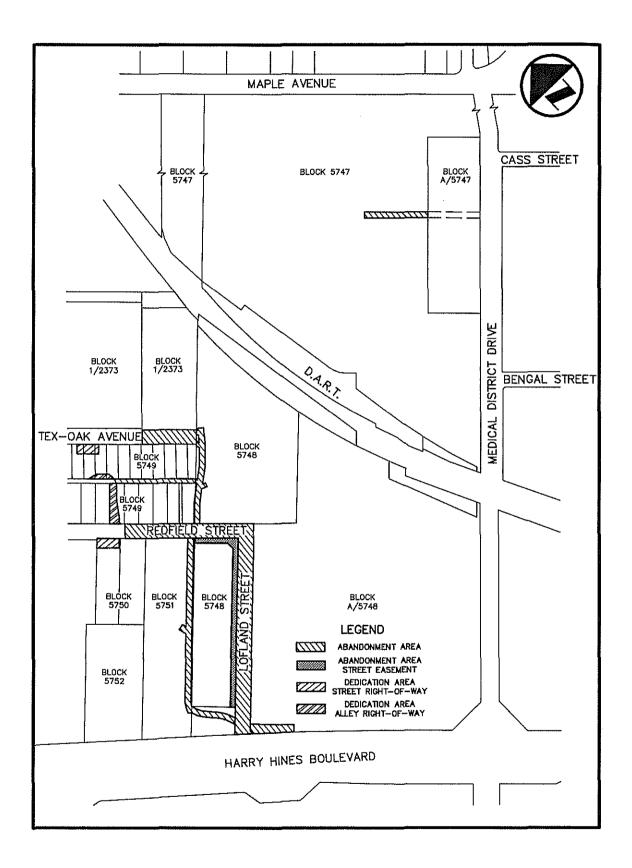
<u>MAPS</u>

Attached





Scale 1:8 166



ORDINANCE NO. _____

An ordinance amending Ordinance No. 28062, as amended by Ordinance No. 28171, by altering Sections 9 and 10 to extend the 360 day deadline to replat and dedicate needed right-of-way; providing for consideration to be paid to the City of Dallas; providing for payment of the publication fee; providing a savings clause; and providing an effective date.

0000000

BE IT ORDAINED BY THE CITY COUNCIL OF THE CITY OF DALLAS:

SECTION 1. That Ordinance No. 28062 adopted by the City Council of the City of Dallas on November 10, 2010, as amended by Ordinance No. 28171, be and the same is hereby amended by altering Sections 9 and 10 to read as follows:

"SECTION 9. That as a condition of this abandonment and as a part of the consideration for the quitclaim made herein, **GRANTEE** shall file a final replat of the adjoining properties prior to the issuance of any building permits affecting the tracts of land abandoned and quitclaimed herein within [180] [360] 540 days of the effective date of this ordinance. This final replat shall be recorded by **GRANTEE** in the official real property records of the county in which the abandoned areas are located after its approval by the City Plan Commission of the City of Dallas."

"SECTION 10. That as a condition of this abandonment and as a part of the consideration for the quitclaim made herein, GRANTEE shall convey by General Warranty Deed to the City of Dallas, within [120] [180] [360] 540 days of the effective date of this ordinance, good, indefeasible and marketable fee simple title, and insured by an owner's policy of title insurance approved as to form by the City Attorney, to certain properties located in City Blocks 5749 and 5750, containing a total of approximately 9,433 square feet of land, a description of which is attached hereto and made a part hereof as Exhibit C. This abandonment shall not be effective unless and until this dedication is completed as herein provided and failure to convey the above described property as set forth shall render this ordinance null and void and of no further effect."

SECTION 2. That, as consideration for amending Ordinance No. 28062, as amended by Ordinance No. 28171, Dallas County Hospital District d/b/a Parkland Health and Hospital System agrees to pay monetary consideration in the sum of **FIVE THOUSAND FOUR HUNDRED AND NO/100 (\$5,400.00) DOLLARS** to the City of Dallas, and, by its tender thereof, accepts the terms and conditions of this ordinance.

SECTION 3. That the City Controller is authorized to deposit the sum paid by **GRANTEE** pursuant to Section 2 above in the General Fund 0001, Department DEV, Balance Sheet 0519 and Department of Sustainable Development and Construction-Real Estate Division shall be reimbursed for the cost of obtaining the legal description, appraisal and other administrative costs incurred. The reimbursement proceeds shall be deposited in the General Fund 0001, Department DEV, Unit 1183, Object 5011 and any remaining proceeds shall be transferred to the General Capital Reserve Fund 0625, Department BMS, Unit 8888, Revenue Source 8416.

SECTION 4. That the terms and conditions of Ordinance No. 28062, as amended by Ordinance No. 28171 shall remain in full force and effect except as amended hereby.

SECTION 5. That the City Secretary is hereby authorized and directed to certify a copy of this ordinance for recordation in Deed Records of Dallas County, Texas, which certified copy shall be delivered to the Director of Sustainable Development and Construction, or her designee. Upon receipt of the monetary consideration set forth in Section 2, plus the fee for publishing this ordinance which **GRANTEE** shall likewise pay, the Director of Sustainable Development and Construction, or her designee, shall deliver to **GRANTEE** the certified copy of this ordinance. The Director of Sustainable Development and Construction, or her designee, shall be the sole source for receiving certified copies of this ordinance for one (1) year after its passage.

2

SECTION 6. That this ordinance shall take effect immediately from and after its passage and publication in accordance with the provision of the Charter of the City of Dallas, and it is accordingly so ordained.

APPROVED AS TO FORM: Thomas P. Perkins, Jr. City Attorney

THERESA O'DONNELL Director of Development Services

BY IN)ouds Assistant City Attorney

B١ Assistant Director

Passed ______.

ADDENDUM ITEM # 6

| omic Vibrancy |
|------------------------|
| per 26, 2011 |
| |
| ing/Community Services |
| S. Evans, 670-3314 |
| |
| |

SUBJECT

Authorize the City Manager to purchase deed restrictions from Central Dallas Community Development Corporation, or its wholly owned subsidiary to ensure affordable, permanent supportive housing units on the 1531 Malcolm X Boulevard property through December 31, 2027 - Not to exceed \$500,000 - Financing: 2005 Bond Funds

BACKGROUND

In June 2011, Central Dallas Community Development Corporation formally requested that the City of Dallas participate in the development of 50 single room occupancy units for permanent supportive housing to be constructed at 1531 Malcolm X Boulevard. The site is located south of I-30 freeway and east of I-45 freeway and encompasses 75,000 square feet of land.

The Cottages at Hickory Crossing will be a permanent supportive housing demonstration project serving chronically homeless involved in the criminal justice system, with mental illness, and/or with substance abuse issues. The goal of the project is to improve the well being of the people served, reduce recidivism, and realize cost savings to the taxpayers through reduced expenditures on public safety, behavioral health, and health care. Services offered on-site will include: individual case management, medication management and education, life skills training, mental health services, substance abuse services, employment assistance, and transportation as needed.

Other project partners include: W.W. Caruth, Jr. Foundation, Meadows Foundation, CitySquare, Metrocare, Dallas County, Metro Dallas Homeless Alliance, UT Southwestern, Building Community Workshop, and the Cooperation for Supportive Housing. Central Dallas Community Development Corporation or its wholly owned subsidiary has also filed an application for bond financing through the Dallas Housing Finance Corporation.

BACKGROUND (continued)

They will also separately file an application for 4% tax credit with the Texas Department of Housing & Community Affairs. The project will utilize Continuum of Care vouchers for the clients' rent.

On November 28, 2005, the City of Dallas residents approved Proposition 14 authorizing the issuance of general obligation bonds for Homeless Assistance Facilities, including housing facilities for the homeless. The City of Dallas will provide \$500,000 to Central Dallas CDC or its wholly-owned subsidiary from the Proposition 14 bond funds in exchange for deed restrictions on the property to ensure affordable, permanent supportive housing units on the property through December 31, 2027.

PRIOR ACTION/REVIEW (Council, Boards, Commissions)

On September 6, 2011, the Housing Committee was briefed on this project and approved it unanimously.

FISCAL INFORMATION

2005 Bond Funds - \$500,000

OWNER(S)

DEVELOPER

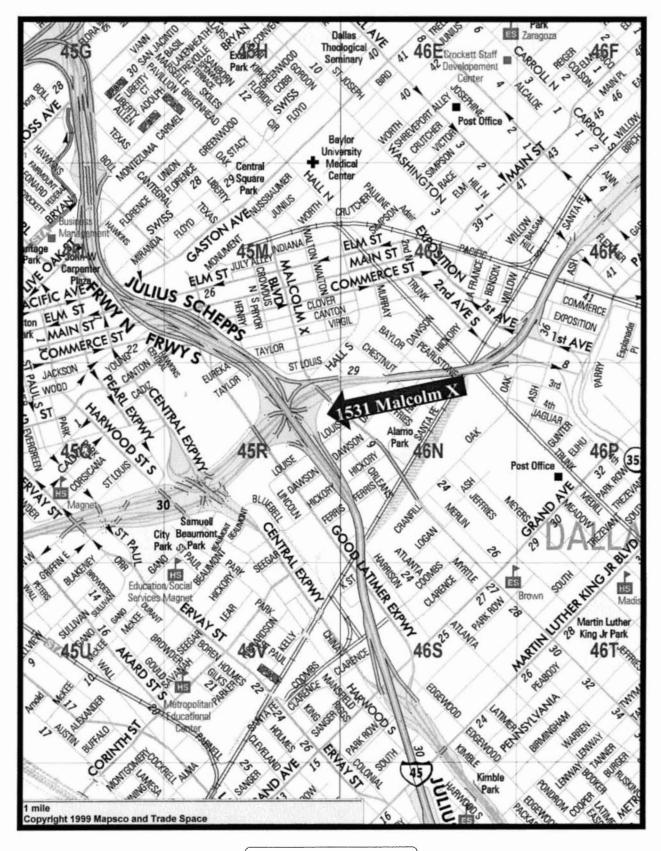
Central Dallas CDC

Central Dallas CDC

John Greenan, Executive Director John Greenan, Executive Director

<u>MAPS</u>

Attached



MAPSCO 45R

WHEREAS, the City of Dallas seeks to maintain the supply of permanent supportive housing for the Continuum of Care for homeless persons; and

WHEREAS, on November 8, 2005, the City of Dallas residents approved Proposition No. 14 authorizing the issuance of general obligation bonds in the aggregate principal amount of \$23,800,000 for Homeless Assistance Facilities, including housing facilities for the homeless; and

WHEREAS, Central Dallas Community Development Corporation wishes to improve the property located at 1531 Malcolm X Boulevard and to offer fifty (50) permanent supportive housing units at this site; and

WHEREAS, the Housing Committee was briefed on the Cottages at Hickory Crossing on September 6, 2011 and approved it unanimously; NOW, THEREFORE,

BE IT RESOLVED BY THE CITY COUNCIL OF THE CITY OF DALLAS:

SECTION 1. That the City Manager, upon approval as to form by the City Attorney, is authorized to purchase deed restrictions from Central Dallas Community Development Corporation, or its wholly owned subsidiary, in the amount of \$500,000 to ensure affordable, permanent supportive housing units on the 1531 Malcolm X Boulevard property through December 31, 2027.

SECTION 2. That any documents executed by the City will ensure that (1) all applicable 2005 Homeless Bond requirements are met, (2) Central Dallas Community Development Corporation consents to and files deed restrictions requiring 100% of the units to be rented to low income people for the period through December 31, 2027.

SECTION 3. That the City Controller be authorized to disburse funds in accordance with this Resolution as follows:

Central Dallas Community Development Corporation Vendor # 513625

Fund 6S43, Unit P446, Dept EHS, Obj 3016, CT HOUP446H556

SECTION 4. That this resolution shall take effect immediately from and after its passage in accordance with the provisions of the Charter of the City of Dallas, and it is accordingly so resolved.

AGENDA ITEMS # 29,30,31

| KEY FOCUS AREA: | Economic Vibrancy | |
|----------------------|--------------------------------|--|
| AGENDA DATE: | October 26, 2011 | |
| COUNCIL DISTRICT(S): | 4, 7 | |
| DEPARTMENT: | Public Works Department | |
| СМО: | Jill A. Jordan, P.E., 670-5299 | |
| MAPSCO: | 56C G | |
| | | |

SUBJECT

Bexar Street Phase II

- * Authorize a service agreement with ONCOR Electric Delivery for relocation of the existing overhead electric distribution lines from the parkway along Bexar Street between Budd Street and Municipal Street - Not to exceed \$486,893 - Financing: 2006 Bond Funds
- * Authorize a service agreement with AT&T Texas for relocation of the existing overhead telecommunication lines from the parkway along Bexar Street between Budd Street and Municipal Street - Not to exceed \$171,537 - Financing: 2006 Bond Funds
- * Authorize a service agreement with Time Warner Cable for relocation of the existing overhead telecommunication lines from the parkway along Bexar Street between Budd Street and Municipal Street - Not to exceed \$122,130 - Financing: 2006 Bond Funds

BACKGROUND

The City of Dallas requested ONCOR Electric Delivery, AT&T Texas and Time Warner Cable to relocate their overhead utility lines off of Bexar Street between the limits of Budd Street and Municipal Street. A design was generated by the three franchise utility companies to re-route the Bexar Street overhead lines to adjacent and parallel streets by upgrading the overhead facilities on Dorris Street, Budd Street, Jarvis Street and Rochester Street.

This action will authorize three individual service agreements with ONCOR Electric Delivery, AT&T Texas and Time Warner Cable and the necessary funding to relocate the existing overhead electric distribution and telecommunication lines from Bexar Street between Budd Street and Municipal Street to the adjacent secondary streets.

ESTIMATED SCHEDULE:

Began Design Completed Design Begin Construction Complete Construction July 2006 August 2011 March 2012 March 2013

PRIOR ACTION/REVIEW (COUNCIL, BOARDS, COMMISSION)

Authorize an engineering contract with HNTB Corporation, on April 12, 2006, by Resolution No. 06-1036.

Authorize Supplemental Agreement No. 1 to the engineering contract with HNTB Corporation, on March 28, 2007, by Resolution No. 07-0960.

FISCAL INFORMATION

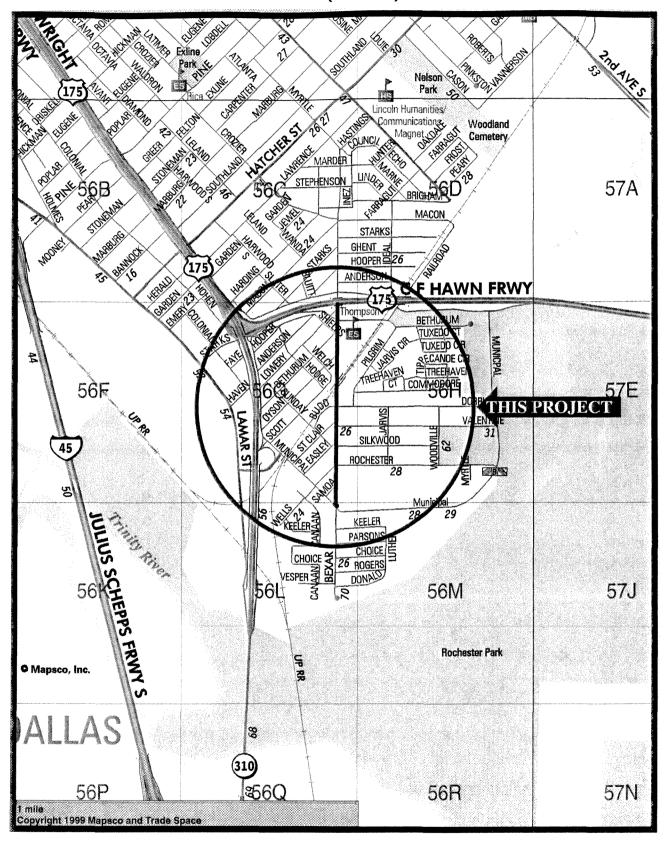
2006 Bond Funds - \$780,557.97

| Council District | <u>Amount</u> |
|------------------|--------------------------------------|
| 4 7 | \$ 78,055.80 <u>\$702,502.17</u> |
| Total | \$780,557.97 |

<u>MAP</u>

Attached.

BEXAR STREET FROM C.F. HAWN FREEWAY (US 175) TO MUNICIPAL STREET



MAPSCO 56C & 56G

WHEREAS, on April 12, 2006, Resolution No. 06-1036 authorized a professional services contract with HNTB Corporation for the design of streetscape and infrastructure, paving, resurfacing, minor drainage and water and wastewater main improvements on Bexar Street (Phase II) from C. F. Hawn Freeway (U.S. 175) to Rochester Street in the amount of \$280,187.00; and,

WHEREAS, on March 28, 2007, Resolution No. 07-0960 authorized Supplemental Agreement No. 1 with HNTB Corporation for the design of streetscape, paving, resurfacing, minor drainage, water and wastewater main improvements Bexar Street (Phase II) from Rochester Street to Municipal Street in the amount of \$33,934.00, increasing the contract from \$280,187.00 to \$314,121.00; and,

WHEREAS, on November 24, 2008, Administrative Action No. 08-3518 authorized Supplemental Agreement No. 2 for the design of additional wastewater main to accommodate the proposed development in the area on Bexar Street (Phase II) from C. F. Hawn Freeway (U.S. 175) to Municipal Street in the amount of \$17,861.00, increasing the contract from \$314,121.00 to \$331,982.00; and,

WHEREAS, on January 28, 2010, Administrative Action No. 10-0636 authorized Supplemental Agreement No. 3 for the design to upgrade a wastewater main outside the scope of the project on Bexar Street (Phase II) from C. F. Hawn Freeway (U.S. 175) to Municipal Street in the amount of \$4,520.00, increasing the contract from \$331,982.00 to \$336,502.00; and,

WHEREAS, it is now necessary to authorize a service agreement with ONCOR Electric Delivery for relocation of the existing overhead electric distribution lines from Bexar Street between Budd Street and Municipal Street in an amount not to exceed \$486,892.03.

Now, Therefore,

BE IT RESOLVED BY THE CITY COUNCIL OF THE CITY OF DALLAS:

Section 1. That the City Manager is hereby authorized to execute a service agreement with ONCOR Electric Delivery for relocation of the existing overhead electric distribution lines from Bexar Street between Budd Street and Municipal Street in an amount not to exceed \$486,892.03, after it has been approved as to form by the City Attorney.

Section 2. That the City Controller is hereby authorized to disburse funds in accordance with the terms and conditions of the agreement from:

Street and Transportation Improvements Fund Fund 7T22, Dept. PBW, Unit U774, Act. THRF Obj. 4154, Program #PB06U774, CT PBW06U774A1 Vendor 399181, in an amount not to exceed

\$486,892.03

Section 3. That this resolution shall take effect immediately from and after its passage in accordance with the provisions of the Charter of the City of Dallas and it is accordingly so resolved.

WHEREAS, on April 12, 2006, Resolution No. 06-1036 authorized a professional services contract with HNTB Corporation for the design of streetscape and infrastructure, paving, resurfacing, minor drainage and water and wastewater main improvements on Bexar Street (Phase II) from C. F. Hawn Freeway (U.S. 175) to Rochester Street in the amount of \$280,187.00; and,

WHEREAS, on March 28, 2007, Resolution No. 07-0960 authorized Supplemental Agreement No. 1 with HNTB Corporation for the design of streetscape, paving, resurfacing, minor drainage, water and wastewater main improvements Bexar Street (Phase II) from Rochester Street to Municipal Street in the amount of \$33,934.00, increasing the contract from \$280,187.00 to \$314,121.00; and,

WHEREAS, on November 24, 2008, Administrative Action No. 08-3518 authorized Supplemental Agreement No. 2 for the design of additional wastewater main to accommodate the proposed development in the area on Bexar Street (Phase II) from C. F. Hawn Freeway (U.S. 175) to Municipal Street in the amount of \$17,861.00, increasing the contract from \$314,121.00 to \$331,982.00; and,

WHEREAS, on January 28, 2010, Administrative Action No. 10-0636 authorized Supplemental Agreement No. 3 for the design to upgrade a wastewater main outside the scope of the project on Bexar Street (Phase II) from C. F. Hawn Freeway (U.S. 175) to Municipal Street in the amount of \$4,520.00, increasing the contract from \$331,982.00 to \$336,502.00; and,

WHEREAS, it is now necessary to authorize a service agreement with AT&T Texas for relocation of the existing overhead telecommunication lines from Bexar Street between Budd Street and Municipal Street in an amount not to exceed \$171,536.40.

Now, Therefore,

BE IT RESOLVED BY THE CITY COUNCIL OF THE CITY OF DALLAS:

Section 1. That the City Manager is hereby authorized to execute a service agreement with AT&T Texas for relocation of the existing overhead telecommunication lines from Bexar Street between Budd Street and Municipal Street in an amount not to exceed \$171,536.40, after it has been approved as to form by the City Attorney.

Section 2. That the City Controller is hereby authorized to disburse funds in accordance with the terms and conditions of the agreement from:

Street and Transportation Improvements Fund Fund 7T22, Dept. PBW, Unit U774, Act. THRF Obj. 4153, Program #PB06U774, CT PBW06U774A2 Vendor 202839, in an amount not to exceed \$ 81,368.94 Economic and S. Area of City Transit-Oriented Development Fund Fund 9T52, Dept. HOU, Unit T808, Act. H093 HO93 Obj. 4153, Program #PB06U774, CT PBW06U774A2 Vendor 202839, in an amount not to exceed \$ 90,167.46

Total in an amount not to exceed

\$171,536.40

Section 3. That this resolution shall take effect immediately from and after its passage in accordance with the provisions of the Charter of the City of Dallas and it is accordingly so resolved.

WHEREAS, on April 12, 2006, Resolution No. 06-1036 authorized a professional services contract with HNTB Corporation for the design of streetscape and infrastructure, paving, resurfacing, minor drainage and water and wastewater main improvements on Bexar Street (Phase II) from C. F. Hawn Freeway (U.S. 175) to Rochester Street in the amount of \$280,187.00; and,

WHEREAS, on March 28, 2007, Resolution No. 07-0960 authorized Supplemental Agreement No. 1 with HNTB Corporation for the design of streetscape, paving, resurfacing, minor drainage, water and wastewater main improvements Bexar Street (Phase II) from Rochester Street to Municipal Street in the amount of \$33,934.00, increasing the contract from \$280,187.00 to \$314,121.00; and,

WHEREAS, on November 24, 2008, Administrative Action No. 08-3518 authorized Supplemental Agreement No. 2 for the design of additional wastewater main to accommodate the proposed development in the area on Bexar Street (Phase II) from C. F. Hawn Freeway (U.S. 175) to Municipal Street in the amount of \$17,861.00, increasing the contract from \$314,121.00 to \$331,982.00; and,

WHEREAS, on January 28, 2010, Administrative Action No. 10-0636 authorized Supplemental Agreement No. 3 for the design to upgrade a wastewater main outside the scope of the project on Bexar Street (Phase II) from C. F. Hawn Freeway (U.S. 175) to Municipal Street in the amount of \$4,520.00, increasing the contract from \$331,982.00 to \$336,502.00; and,

WHEREAS, it is now necessary to authorize a service agreement with Time Warner Cable for relocation of the existing overhead telecommunication lines from Bexar Street between Budd Street and Municipal Street in an amount not to exceed \$122,129.54.

Now, Therefore,

BE IT RESOLVED BY THE CITY COUNCIL OF THE CITY OF DALLAS:

Section 1. That the City Manager is hereby authorized to execute a service agreement with Time Warner Cable for relocation of the existing overhead telecommunication lines from Bexar Street between Budd Street and Municipal Street in an amount not to exceed \$122,129.54, after it has been approved as to form by the City Attorney.

Section 2. That the City Controller is hereby authorized to disburse funds in accordance with the terms and conditions of the agreement from:

Economic and S. Area of City Transit-Oriented Development Fund Fund 9T52, Dept. HOU, Unit T808, Act. H093 HO93 Obj. 4153, Program #PB06U774, CT PBW06U774A3 Vendor VC0000001567, in an amount not to exceed \$122,129.54

Section 3. That this resolution shall take effect immediately from and after its passage in accordance with the provisions of the Charter of the City of Dallas and it is accordingly so resolved.

REVISED AGENDA ITEM # 32,33

| KEY FOCUS AREA: | Economic Vibrancy |
|----------------------|--|
| AGENDA DATE: | October 26, 2011 |
| COUNCIL DISTRICT(S): | 4 |
| DEPARTMENT: | Sustainable Development and Construction |
| CMO: | Ryan S. Evans, 670-3314 |
| MAPSCO: | 48 N P Q |

SUBJECT

Quiet Zone Along Union Pacific Rail Line Corridor

- * A resolution authorizing (1) an agreement with the Union Pacific Railroad Company for the elimination of an at-grade railroad crossing located at Urban Avenue at its intersection with the Union Pacific Railroad Tracks; (2) the receipt and deposit of funds in the amount of \$10,000 from the Union Pacific Railroad Company; and (3) establishment of appropriations in the amount of \$10,000 - Not to exceed \$10,000 -Financing: Private Funds
- * A public hearing to receive comments on the establishment of a Quiet Zone along the Union Pacific Rail Line Corridor; and at the close of the public hearing, adopt an ordinance for the An ordinance adopting closure of Urban Avenue at its intersection with the Union Pacific Railroad Tracks, a Supplemental Safety Measure required by the Federal Railroad Administration (FRA) Final Train Horn Rule 49 CFR Parts 222 and 229, with the intent to establish a Quiet Zone - Financing: No cost consideration to the City

BACKGROUND

The Federal Railroad Administration (FRA), Department of Transportation (DOT) issued a "Final Rule on the Use of Locomotive Horns at Highway-Rail Grade Crossings" effective September 18, 2006, in response to petitions for reconsideration of FRA's April 27, 2005, final rule that required that locomotive horns be sounded while trains approach and enter public highway-rail grade crossings.

Staff received a request from residents experiencing negative impacts of the routine sounding of locomotive train horns to establish a Quiet Zone in the Urbandale area of Dallas, encompassing the existing at-grade crossings of Jim Miller Road (Crossing 1), Urban Avenue (Crossing 2) and Buckner Boulevard (Crossing 3).

BACKGROUND (continued)

The establishment of a Quiet Zone is a process that includes issuing a Notice of Intent to the Federal Railroad Administration, the State Transportation Agency (Texas Department of Transportation), and to the Railroad Company by the public authority (City of Dallas), followed by the implementation of appropriate supplemental and/or alternative safety measures at the crossing, as recommended by a multi-agency diagnostic team. A Notice of Intent to create the new Quiet Zone was issued on September 24, 2008. The Diagnostic Team, consisting of representatives from the City of Dallas, Texas Department of Transportation (TxDOT), Union Pacific Railroad, and the Federal Railroad Administration, met on October 23, 2008.

The Diagnostic Team identified sufficient existing supplemental safety measures as a substitute for the sounding of the locomotive horn at Crossings 1 and 3, and recommended the complete closure of Crossing 2. The closure of Urban Avenue (Crossing 2) would allow the City of Dallas to proceed with the process of establishing the Quiet Zone. This segment of Urban Avenue is a local residential street that extends from Lanyon Drive to the North and Scyene Road to the South and will be closed at the Union Pacific Railroad Tracks. Staff conducted a study of traffic operations to understand and observe the effect of closing the local residential street. The 90-day observation period has not had a negative impact on traffic operations and has generally been supported by the neighborhood. Following this closure, staff will proceed with the final step and issue a Notice of Establishment to the Federal Railroad Administration, the State Transportation Agency (TxDOT), and to the Railroad Company (Union Pacific) will be required to stop blowing their horns.

Union Pacific has agreed to pay the City of Dallas \$10,000 for eliminating the railroad at-grade crossing at Urban Avenue. The City of Dallas will install and maintain all signage and barricades on both sides of the railroad tracks.

While the routine use of train horns approaching grade crossings will no longer be required in a Quiet Zone, the train operator will continue to utilize the horn as a warning to track workers, trespassers, and animals on the tracks or in other potentially dangerous situations.

PRIOR ACTION / REVIEW (COUNCIL, BOARDS, COMMISSIONS)

Briefed to the Council Transportation and Environment Committee on February 26, 2007.

City Council approved the Notice of Intent for establishing a Quiet Zone on September 10, 2008.

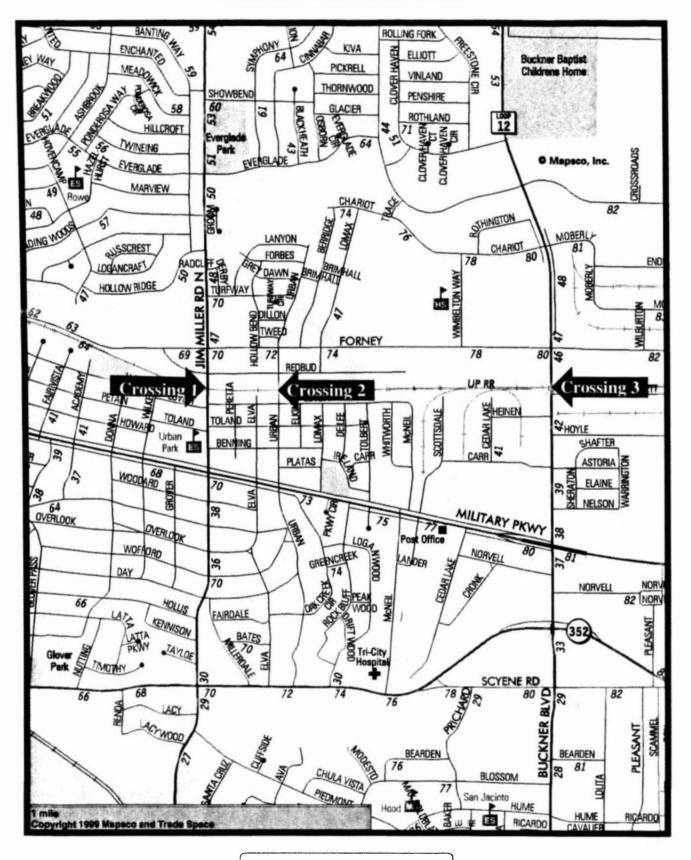
FISCAL INFORMATION

Private Funds - \$10,000

<u>MAP</u>

Attached.

Railroad Quiet Zone



Mapsco 48 N P Q

WHEREAS, the routine sounding of the locomotive train horn approaching street grade crossings has a negative effect on the quality of life for those persons living along the rail line and also for those persons in the larger general area; and

WHEREAS, the Federal Railroad Administration (FRA) has issued its Train Horn Rule that requires trains to sound their horns within a quarter-mile of a street grade crossing unless a quiet zone has been established by a public authority; and

WHEREAS, the City has provided the required notice of intention of establishing a quiet zone along the Union Pacific railroad between Jim Miller Road and Buckner Boulevard; and

WHEREAS, in order to facilitate the establishment of a quiet zone between Jim Miller Road and Buckner Boulevard, the city wishes to enter an agreement with the Union Pacific Railroad Company to close and vacate Urban Avenue at its crossing with the railroad; and

WHEREAS, the Union Pacific Railroad Company has agreed to pay the City \$10,000 upon the permanent closure and vacation of Urban Avenue.

NOW, THEREFORE,

BE IT RESOLVED BY THE CITY COUNCIL OF THE CITY OF DALLAS:

Section 1. That the City Manager is hereby authorized to execute an agreement with the Union Pacific Railroad Company on behalf of the City of Dallas for the elimination of an at-grade railroad crossing on Urban Avenue.

Section 2. That the City Controller is hereby authorized to receive funds from the Union Pacific Railroad Company in an amount not to exceed \$10,000 on behalf of the City of Dallas upon the closure and vacation of Urban Avenue and to deposit the funds in Fund P152, Dept. DEV, Unit 1485, Revenue Source 8411.

Section 3. That the City Manager be authorized to establish appropriations in the Railroad Quite Zone Fund P152, Dept. DEV, Unit 1485 in an amount not to exceed \$10,000.

Section 4. That the City Controller be authorized to disburse from Fund P152, Department DEV, Unit 1485, Object Code 3070 in an amount not to exceed \$10,000 for services relating to the establishment of a quiet zone.

Section 5. That this resolution shall take effect immediately from and after its passage in accordance with the Charter of the City of Dallas, and it is accordingly so resolved.

APPROVED AS TO FORM:

THOMAS P. PERKINS, JR., City Attorney

By ______ Assistant City Attorney

ORDINANCE NO.

An ordinance providing for the closure and vacation of a portion of Urban Avenue at its intersection with the Union Pacific railroad, said point being adjacent to City Blocks 5823, 5/5825, and 6/5825 in the City of Dallas, Dallas County, Texas; providing for the terms, provisions, and effective date of the closure and vacation made herein; and providing an effective date for this ordinance.

WHEREAS the Department of Sustainable Development and Construction has requested the closure and vacation of a portion of Urban Avenue at its intersection with the Union Pacific railroad in connection with the establishment the Urbandale quiet zone; and

WHEREAS the City Council of the City of Dallas, acting pursuant to law, is of the opinion that the best interest and welfare of the public will be served by closing and vacating a portion of Urban Avenue at its intersection with the Union Pacific railroad adjacent to City Blocks 5823, 5/5825, and 6/5825 to all vehicular and pedestrian traffic; Now, Therefore,

BE IT ORDAINED BY THE CITY COUNCIL OF THE CITY OF DALLAS:

SECTION 1. That the tract of land described in Exhibit A, which is attached hereto and made a part hereof, and the same is hereby vacated and closed insofar as the right, title, and easement of the public to use said tract for pedestrian and vehicular purposes are concerned; subject, however, to the conditions more fully set out.

SECTION 2. That the closure and vacation provided for herein are made subject to all present zoning and deed restrictions, if the latter exist, and are subject to all existing easement rights of others, if any, whether apparent or non-apparent, aerial, surface, underground, or otherwise, and are subject to existing and retained rights of the City to use the property described in Exhibit A for water, wastewater, and drainage purposes and presently existing facilities, if any, for all public utility and fiber optic franchisees, which facilities shall remain in place pursuant to the respective franchise agreements with those companies.

SECTION 3. That the City Secretary is hereby authorized and directed to certify a copy of this ordinance for recordation in the Deed Records of Dallas County, Texas which certified copy shall be delivered to the Director of Sustainable Development and Construction, or designee.

SECTION 4. That this ordinance shall take effect immediately from and after its passage and publication in accordance with the provisions of the Charter of the City of Dallas, and it is accordingly so ordained.

APPROVED AS TO FORM: THOMAS P. PERKINS, JR., City Attorney THERESA O'DONNELL Director of Sustainable Development and Construction

By_

Assistant Director

Assistant City Attorney

By___

Passed_____

| KEY FOCUS AREA: | Economic Vibrancy |
|----------------------|--|
| AGENDA DATE: | October 26, 2011 |
| COUNCIL DISTRICT(S): | 1, 2, 3, 4, 5, 6, 7, 8 |
| DEPARTMENT: | Housing/Community Services |
| CMO: | Ryan S. Evans, 670-3314 |
| MAPSCO: | 33 34 35 36 37 38 42 43 44 45 46 47 48 49 51 52 53 54 55 56 57 58 59 61 62 63 64 65 66 67 68 69 70 71 73 74 75 76 |

SUBJECT

A public hearing to receive comments on the proposed City of Dallas FY 2011-12 Urban Land Bank Demonstration Program Plan; and at the close of the public hearing, consideration of approval of the City of Dallas FY 2011-12 Urban Land Bank Demonstration Program Plan - Financing: No cost consideration to the City

BACKGROUND

Chapter 379C of the Texas Local Government Code ("Act") requires that the governing body of the municipality that adopts an Urban Land Bank Demonstration Program adopt a plan annually. The plan must include: (1) a list of parcels of real property that may become eligible for sale to the land bank for development of affordable housing on such parcels in the upcoming year, (2) the municipality's plan for affordable housing development on such parcels, (3) a list of the community housing development organizations eligible to participate in the right of first refusal provided by the Act, and (4) the sources and amounts of funding anticipated being available from the municipality for development of affordable housing. A copy of the proposed FY 2011-12 Urban Land Bank Demonstration Program Plan ("Plan") is attached as "Exhibit A" to the resolution.

Before adopting the FY 2011-12 Plan, the City of Dallas must hold a public hearing on the proposed Plan. In accordance with the Act, the City of Dallas provided notice of the hearing to all City-certified Community Housing Development Organizations (CHDOs) and to neighborhood associations identified by the City as serving the neighborhoods in which properties anticipated to be available for sale to the land bank are located. In addition, the City of Dallas made copies of the proposed Plan available to the taxing entities and to the public beginning August 24, 2011. The proposed Plan is attached to this agenda item as "Exhibit A."

PRIOR ACTION/REVIEW (COUNCIL, BOARDS COMMISSIONS)

On January 28, 2004, the City Council authorized the establishment of the Dallas Housing Acquisition and Development Corporation ("DHADC") as its land bank, authorized amendments to the Articles of Incorporation and By-Laws of the DHADC, and authorized an interlocal contract with the affected taxing jurisdictions for participation in the Dallas Urban Land Bank Demonstration Program by Resolution No. 04-0458.

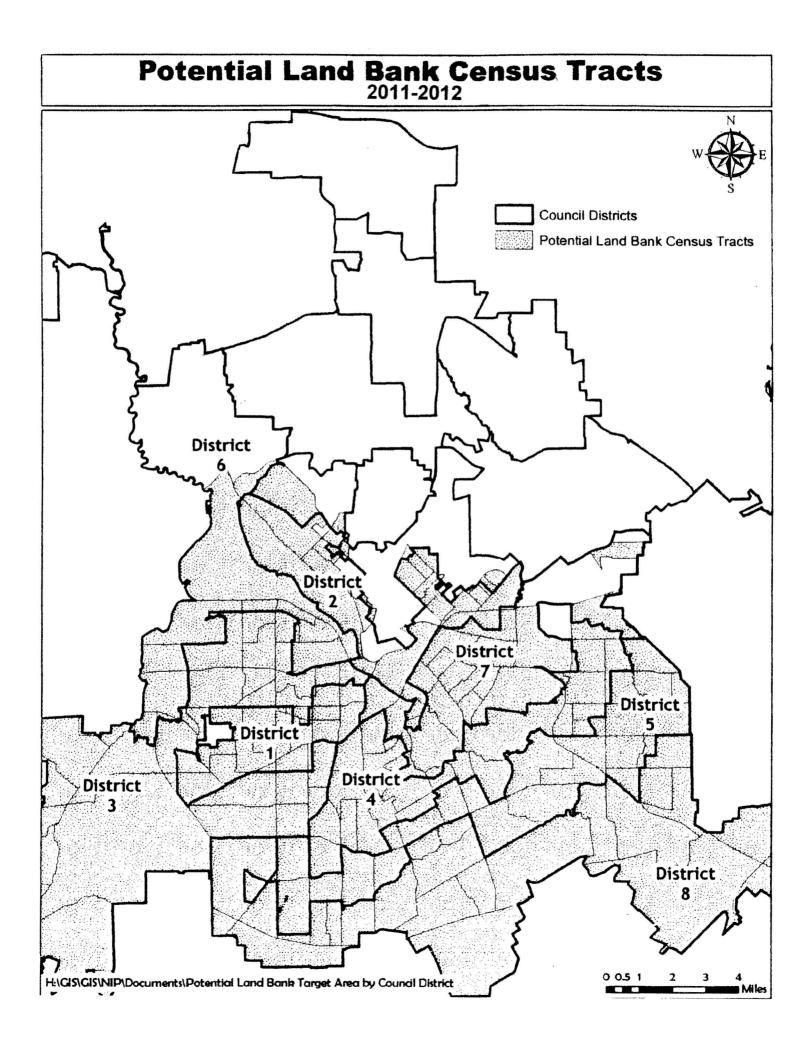
On August 24, 2011, the City Council approved the calling of a public hearing for the City of Dallas FY 2011-12 Urban Land Bank Demonstration Program Plan by Resolution No. 11-2179.

FISCAL INFORMATION

No cost consideration to the City

MAP

Attached



October 26, 2011

WHEREAS, on September 25, 2002, the City Council accepted the report of the Affordable Workforce Housing Task Force, including a recommendation to implement a land bank for affordable housing development by Resolution No. 02-2653; and

WHEREAS, on October 9, 2002, the City Council approved the legislative proposal including authorization of a land bank by Resolution No. 02-2974; and

WHEREAS, the State Legislature enacted and the Governor signed the Urban Land Bank Demonstration Program Act, Chapter 379C of the Texas Local Government Code ("Act") to enable the foreclosure of unproductive properties and sale to a land bank for the development of affordable housing; and

WHEREAS, the City of Dallas desires to operate an Urban Land Bank Demonstration Program during the Fiscal Year 2011-12, beginning October 1, 2011; and

WHEREAS, the Act requires that a municipality that has adopted an Urban Land Bank Demonstration Program hold a public hearing and adopt an Urban Land Bank Demonstration Program Plan annually; and

WHEREAS, a public hearing was held on October 26, 2011 for public comment on the proposed FY 2011-12 Urban Land Bank Demonstration Program Plan satisfying the requirements set forth in the Act;

NOW THEREFORE,

BE IT RESOLVED BY THE CITY COUNCIL OF THE CITY OF DALLAS:

Section 1. That the FY 2011-12 Urban Land Bank Demonstration Program Plan attached as Exhibit A is hereby approved.

Section 2. That this Resolution shall take effect immediately from and after its passage in accordance with the provisions of the Charter of the City of Dallas, and it is accordingly so resolved.

DISTRIBUTION:

Housing Department City Attorney's Office Office of Financial Services EXHIBIT A

Urban Land Bank Demonstration Program Plan Fiscal Year 2011-12



City of Dallas

Housing Department 1500 Marilla Street Room 6DN Dallas, Texas 75201

October 26, 2011

OVERVIEW

The 2003 Texas Urban Land Bank Demonstration Act, as amended, provides an opportunity for Dallas to address the dual needs of insufficient affordable housing and older neighborhoods at risk. The Act allows the governing body of a municipality to adopt an urban land bank demonstration program in which the officer charged with selling real property ordered sold pursuant to foreclosure of a tax lien may sell certain eligible real property by private sale for purposes of affordable housing development.

The governing body of a municipality that adopts an Urban Land Bank Demonstration Program must adopt a plan annually. The plan for fiscal year 2011-12 includes the following elements:

- 1) A list of the parcels of real property that may become eligible for sale to the land bank during the plan year,
- 2) An estimate of the total number of tax lawsuits to be filed to acquire land bank properties in the plan year.
- 3) The proposed sale price of the properties anticipated to be sold to "qualified participating developers" during the plan year.
- A list of community housing development organizations eligible to participate in the "right of first refusal" for acquisition and development of real property sold to the land bank,
- 5) The municipality's plan for affordable housing development on those parcels of real property, and
- 6) The sources and amounts of funding anticipated being available from the municipality for subsidies for development of affordable housing in the municipality, including any money specifically available for housing developed under the program, as approved by the governing body of the municipality at the time the plan is adopted.

The City of Dallas proposes to implement a local Urban Land Bank Demonstration Program and presents this plan for implementation. Before adopting the FY 2011-12 plan, the City of Dallas will hold a public hearing on the proposed plan. The City of Dallas will provide notice of the hearing to all City certified Community Housing Development Organizations (CHDOs) and to neighborhood associations identified by the City as serving the neighborhoods in which properties anticipated to be available for sale to the land bank are located. The City of Dallas will make copies of the proposed plan available to the public not later than the 60th day before the date of the public hearing.

Following the adoption of the FY 2011-12 Urban Land Bank Demonstration Program Plan, the plan will be implemented and the annual performance reports on the plan will be available through the Housing Department no later than November 1, 2012. The performance report for the FY 2010-11 Urban Land Bank Demonstration Program Plan will be available no later than November 1, 2011.

and the second s

CITY OF DALLAS' FY 2011-12 URBAN LAND BANK DEMONSTRATION PROGRAM PLAN

Parcels of Property

The objective of the City of Dallas' Urban Land Bank Demonstration Program is to acquire unproductive, vacant, and developable lots and lots improved with abandoned, vacant and uninhabitable houses to be "banked" by the Dallas Housing Acquisition and Development Corporation (the "Land Bank") for affordable housing development. The acquisition of these lots will enable new single-family homeowner development and rental housing on the lots to house low and moderate income households and stabilize distressed communities. The lots may also contain the rental housing units above a retail/commercial/office development for rent to low and moderate income tenants. This initiative will be implemented by means of the tax foreclosure process for properties with five years or more of delinquent property taxes.

The City has identified parcels of real property that may become available for sale to the land bank during the fiscal year beginning October 1, 2011 (see Attachment C). The considerations for parcel identification included vacant residential properties with at least five years or more of delinquent property taxes (reported from Dallas County). Priority is given to properties located in: 1) neighborhoods designated within the City of Dallas Neighborhood Investment Program, 2) neighborhoods with active Community Housing Development Organization projects, and 3) other neighborhoods identified by the City as being in need of new housing development. The parcels listed will follow a process of review to determine suitability for housing development before moving forward to tax foreclosure and possible land banking. This is a list of potential properties for the land bank. Up to 200 parcels from Attachment D that were previously referred for tax foreclosure will be resubmitted and at least 100 parcels of property from the attached list will be referred for tax foreclosure by the land bank during the 2011-12 fiscal year.

Notwithstanding any other right of first refusal granted under Texas Local Government Code ("Code") Chapter 379C, if the Land Bank determines that a property acquired by the Land Bank is not appropriate for residential development, the Land Bank first shall offer the property for sale to an eligible adjacent property owner for the lower of the fair market value for the property as determined by the appraisal district in which the property is located or the sales price recorded in the annual plan, i.e., the amount for which the property would be sold to a "qualified participating developer", calculated as shown on page 5 of this annual plan. An "eligible adjacent property owner" means a person who owns property located adjacent to property owner" means a person who owned the adjacent property and continuously occupied that property as a primary residence for the two-year period preceding the date of the sale, and satisfies eligibility requirements adopted by the Land Bank. An adjacent property owner that purchases property under this section may not lease, sell, or transfer that property to another person before the third anniversary of the date the

adjacent property owner purchased that property from the Land Bank, unless the Land Bank adopts a policy permitting the transfer of the property to a family member of the eligible adjacent property owner or occurs as a result of the death of the eligible adjacent property owner.

Qualified Participating Developer

In order to be designated as a Qualified Participating Developer under Section 379C.005 of the Code and participate in the urban land bank development program, a developer must: (1) have built three or more housing units within the three-year period preceding the submission of a proposal to the land bank seeking to acquire real property from the land bank; (2) have a development plan approved by the City for the land bank property; and (3) demonstrate ability to develop, within a three-year period, its inventory of residential lots acquired through City of Dallas operated or assisted programs including proposed land bank property to be acquired.

Community Housing Development Organizations

An organization which meets the definition of a Community Housing Development Organization (CHDO), under 24 CFR 92.2 and is certified by the City of Dallas as such, may be a "qualified organization" under Section 379C.011 of the Code. Only "qualified organizations" as defined in the Code may engage in the "right of first refusal" for this program.

A listing of those CHDOs that may be eligible for the "Right of First Refusal" is available as Attachment A. In order to engage in the "right of first refusal" on the acquisition of a property from the land bank, the CHDO must also have the following to be considered a "qualified organization":

- 1. Contain within its designated geographical boundaries of operation, as set forth in its application for certification filed with and approved by the City, a portion of the property that the land bank is offering for sale,
- 2. Built at least three single-family homes or duplexes or one multifamily residential dwelling of four or more units in compliance with all applicable building codes within the preceding two-year period of the date the property becomes available for purchase through the land bank and within the organization's designated geographical boundaries of operation, and
- 3. Built or rehabilitated housing units (within the preceding two-year period) within a one-half mile radius of the offered parcel.

Code Section 379C.011 explains the elements of the "Right of First Refusal" for "qualified organizations." The City of Dallas and Land Bank will apply the following points to this process:

1. Written notice will be provided to the "qualified organizations" for the offering;

- 2. The time period for "right of first refusal" will be six (6) months from the date of the deed of conveyance of the property to the land bank;
- 3. During this six-month period, the land bank may not sell the property to a qualified participating developer other than a qualified organization (If all qualified organizations eligible to exercise the right of first refusal for that property notify the land bank that they are declining to exercise their right of first refusal during the 6 month period or if an offer to purchase the property is not received from a qualified organization during the 6 month period, the land bank may sell the property to any other qualified developer at the same price that the land bank offered the property to the qualified organization);
- 4. After the period for the "right of first refusal" expires, the subject property will be offered to a "qualified participating developer" as defined in the Code (a "qualified participating developer" is defined as a developer who has built three or more housing units within the three-year period preceding the submission of a proposal to the land bank and has a development plan approved by the City for the land bank property);
- 5. At the discretion of the land bank and consistent with the City approved development plan, the subject parcel may be held for up to twelve (12) additional months by the land bank once an offer has been received and accepted from a "qualified organization or "qualified participating developer";
- If more than one "qualified organization" expresses an interest in exercising its "right of first refusal," the organization that has designated the most geographically compact area encompassing a portion of the property shall be given priority; and
- 7. There will be no requirements for the land bank to give "right of first refusal" for "qualified organizations" if the subject property has reverted to the land bank after going through this entire process.
- 8. The "right of first refusal" applies only to properties acquired under the State Code for the Urban Land Bank Demonstration Program. There is no "right of first refusal" for properties acquired by the City or its Land Bank through other City programs or initiatives. The CHDO "right of first refusal" is subject to the "right of first refusal" to an eligible adjacent property owner as provided in Code Section 379C.0106.

City of Dallas Plan for Affordable Housing Development

Based on 2000 2010 census data, the population of the City of Dallas metropolitan area has grown by 9,236 29% since 1990 2000 and continues to grow at a rate of 2% annually. With an increase of approximately 273,000 in population since 1990, The City of Dallas has identified high priority needs in the availability and affordability of housing. In fact vacancy rates for single family and multifamily housing units have dropped to 1.4% and 7% respectively. An

additional <u>One main</u> concern is the low rate of 43 <u>44.1</u>% for homeownership in Dallas compared to the national average of 67 <u>66.9</u>%. However, only 3,300 homes priced less than \$121,000 were built in Dallas between 1995 and 2000 and demolition of substandard homes may have reduced that gain.

In order to achieve a 50% homeownership rate goal, approximately <u>32,000</u> <u>27,000</u> single-family units would have to be created. The priority for the City of Dallas is not only to create single-family homes but also to make them affordable. The definition of an affordable homeownership unit is one in which a household with income of 115% or less of area median family income can obtain financing to purchase the home.

The creation of housing for families at 80% or below of median family income is a priority for the City of Dallas and this Urban Land Bank Demonstration Program. Additionally, at least 25% of the land bank properties must be deed restricted for sale to households with gross household incomes not greater than 60% of the area median family income adjusted for household size; and not more than 30% of those land bank properties may be deed restricted for sale to households with gross household incomes greater than 80% of the area median family income, adjusted for household size. In addition, a lease-purchase option may be used with the understanding that the purchaser must close on the house within twelve months from the date the lease-purchase begins. The tremendous need for housing in Dallas will also allow the City to take advantage of opportunities to leverage private and public funding for mixed income developments.

The City of Dallas intends to continue implementation of the Urban Land Bank Demonstration Program to produce affordable housing. Attachment D identifies the list of 1984 properties the Land Bank has referred for tax foreclosure under the FY 2003-04, FY 2004-05, FY 2005-06, FY 2006-07, FY 2007-08, FY 2008-09, FY 2009-10 and FY 2010-2011 Plans. In the event any properties are removed from Attachment D, an equal number of gualified lots may be substituted. The City of Dallas intends to sell up to 200 properties in FY 2011-12 to "qualified organizations" and "qualified participating developers" for affordable housing development under this program. Subject parcels will first be offered for sale in FY 2011-12 to "qualified organizations" at a price of \$3,500.00 for the first 7,500 square feet of land plus \$0.133 for each additional square foot plus any regulatory and contractual costs, including but not limited to environmental testing, maintenance, post foreclosure property taxes and replatting, required for the Land Bank to acquire and sell developable properties. In 2010, the Land Bank acquired 112 lots using Neighborhood Stabilization Program (NSP) funds. These lots were not acquired under the state statute and will fall under the applicable NSP rules and regulations. The NSP lots will be sold though a Request for Application (RFA) process to developers. The RFA is scheduled to be posted in 2010. There will be a fee of \$1,000 per lot in lieu of the sales price referenced above. Buyers will be required to submit development plans for approval along with requests to purchase available parcels. All properties will be deed restricted. Properties to be developed for homeownership will remain deed restricted until construction is complete and sale of the affordable unit occurs.

<u>Eligible</u> properties to be developed as rental units <u>on land acquired with 2006</u> <u>general obligation bond funds</u> will be deed restricted for 15 years for affordability to households with incomes not greater than sixty percent (60%) of area median family income ("AMFI"). Forty percent (40%) of the units would be occupied by households with incomes not greater than fifty percent (50%) of AMFI or twenty percent (20%) of the units would be occupied by households with incomes not greater than fifty percent (50%) of AMFI or twenty percent (30%) of AMFI and as further restricted by statute.

All parcels will be conveyed with a right of reverter so that if the "qualified participating developer" does not apply for a construction permit and close on any construction financing within the three-year period following the date of the conveyance of the property from the land bank to the "qualified participating developer," the property will revert to the land bank for subsequent resale to another "qualified participating developer" or conveyance to the taxing units who were parties to the judgment for disposition as otherwise allowed under the law. If a property is not sold within four (4) years to a "qualified organization" or a "qualified participating developer," the property will be transferred from the land bank to the taxing units who were parties allowed under the law.

The DHADC may permit a qualified participating developer to exchange a property purchased from the Land Bank with any other property owned by the developer if the developer agrees to construct on the other property affordable housing for low income households as provided in this plan and state law and the other property is located in a planned development incorporating the property originally purchased from the Land Bank or another location as approved by the Land Bank. The Land Bank shall adjust the Deed Restrictions under Texas Local Government Code Section 379C.010 for each of the properties exchanged by the developer under this section.

The Land Bank may sell two adjacent properties that are owned by the Land Bank to a "qualified participating developer" if at least one of the properties is appropriate for residential development and the developer agrees to replat the two adjacent properties as one property that is appropriate for residential development.

Supportive Funding

Attachment B reflects the sources and amounts for funding anticipated to be available from the City for subsidies for development of affordable housing in the City of Dallas, including money specifically available for housing developed under this program, as approved by the City Council of the City of Dallas at the time of adoption of this plan. ATTACHMENT A COMMUNITY HOUSING DEVELOPMENT ORGANIZATIONS RE-CERTIFICATION LIST FOR FY 2011-12 Updated – 10/26/11

| CHDO | GEOGRAPHIC BOUNDARIES | DATE CERTIFIED |
|--|--|----------------|
| 2000 Roses Foundation, Inc. 2000 W. 10 th Street Dallas, Texas 75208 Office (214) 941-1333 Fax (214) 944-5331 Kelly R. Wiley, Executive Director | IH-35 on the West; 8 th Street on the South; Corinth Street on the East; Trinity River on the North | 03/25/2009 |
| Builders of Hope CDC 333 N. Stemmons Frwy, Ste. 100 Dallas, Texas 75207 Office (214) 920-9850 Fax (214) 630-5155 Norman Henry, President Theresa Canales, Director of Housing Dee Russell, Operations Manager | West Dallas - Sylvan Avenue on the East; Trinity River on the North; IH- 30 on the South; Loop 12 (Walton Walker Blvd.) on the West | 12/15/1999 |
| City Wide Community Development Corp. 3440 South Polk, Suite B Dallas, Texas 75232 Office (214) 734-1670 Fax (214) 371-0887 Sherman Roberts, President | City-wide | 5/21/2007 |
| Dallas City Homes 729 N. Bishop Ave. Dallas, Texas 75208 Office (214) 943-9007 Fax (214) 948-4830 Karen Brooks-Crosby, President Brandy Johnson – Administrative Assistant | City-wide | 07/27/1992 |
| Dallas Neighborhood Alliance for Habitat 2800 N. Hampton Road Dallas, Texas 75212 Office (214) 678-2300 Fax (214) 678-2380 Bill Hall, Interim Executive Director Kristen Schulz, Manager of Gov't. | City-wide | 2/23/2001 |

| CHDO | GEOGRAPHIC BOUNDARIES | DATE CERTIFIED | |
|--|---|----------------|--|
| East Dallas Community Organization 4210 Junius St., Suite 5 th Floor Dallas, Texas 75246 Office (214) 515-9779 Fax (214) 826-1966 Gerald Carlton, COO Rick Guerrero, Director of Operations Jesse A. Banda, Homebuyer Consultant | City-wide | 10/09/1997 | |
| Forest Heights Neighborhood Development Corporation 3203 Holmes St. Dallas, Texas 75215 Office (214) 426-7600 Fax (214) 426-7602 Liz Head, Executive Director | IH-45 on the East at Pennsylvania Avenue to the proposed Trinity River Parkway on the South to Corinth Street on the West to Lamar Street; Sanger Avenue on the West at Lamar Street to IH-45; S M Wright Frwy. on the East to Pennsylvania Avenue back to IH-45 | 02/13/1997 | |
| South Dallas/Fair Park Innercity Community Development Corporation 4907 Spring Ave. Dallas, Texas 75210 Office (214) 915-9900 Fax (214) 915-9909 Diane Ragsdale, Director/Admin./Manager LaVette Dudley, Business Development Director | South Dallas/Fair Park including zip codes 75210 & 75215 and Census Tracts 27.01, 27.02, 28, 29, 35, 36, 37, 38, 39.01 & 39.02 | 08/17/1992 | |

SouthFair Community Development Corporation

2610 Martin Luther King Blvd Dallas, Texas 75215 Office (214) 421-1363 Fax (214) 421-1364 Annie Jones Evans, Executive Director Martin Luther King Jr. Blvd. on the South; Good-Latimer on the West; Dart Green Line on the North; Robert B. Cullum Blvd. on the East

02/03/1994

ATTACHMENT B ASSISTANCE PROGRAM

City of Dallas Housing Department Anticipated FY 2011-12 Assistance Programs

The City of Dallas is required to include in its Urban Land Bank Demonstration Program Plan the sources and amounts of funding anticipated to be available from the City for development of affordable housing in Dallas, including any money specifically available for housing developed under the program, as approved by the governing body of the municipality at the time the plan is adopted. This Plan is proposed for City Council adoption on October 10, 2011. The final FY 2011-12 budget for Housing Department Programs will not be adopted before October 10, 2011. Therefore, the program descriptions below include both the actual FY 2009-10, FY 2010-11 and proposed FY 2011-12 budget amounts.

HOME PURCHASE ASSISTANCE

Mortgage Assistance Program

| FY 2009-10 Actual | \$4,245,455 |
|---------------------|-------------|
| FY 2010-11 Actual | \$3,039,470 |
| FY 2011-12 Proposed | \$2,782,473 |

Provides deferred payment loans to low-income first-time homebuyers for down payment, closing costs and principle reduction up to \$25,000. Also provides up to \$15,000 to households displaced in the Cadillac Heights Neighborhood. (214-670-3601)

HOUSING DEVELOPMENT ASSISTANCE

Residential Development Acquisition Loan Program

| FY 2009-10 Actual | \$960,000 |
|-------------------|-------------|
| FY 2010-11 Actual | \$1,000,000 |

FY 2011-12 Proposed \$750,000

Provides funds for the acquisition of property for development of housing for low-income households. (214-670-3601)

Community Housing Development Organization Program

| FY 2009-10 Actual | \$3,365,387 |
|---------------------|-------------|
| FY 2010-11 Actual | \$3,126,556 |
| FY 2011-12 Proposed | \$1,700,000 |

Provides operating assistance grants up to \$50,000 and both pre-development and development loans to nonprofit City-certified Community Housing Development Organizations (CHDOs) developing affordable housing for lowincome households. Development funding may be used for property acquisition and housing acquisition, rehabilitation and/or new construction. (214-670-3601)

Community Based Development Organization Program

| FY 2009-10 Actual | \$700,000 |
|---------------------|-----------|
| FY 2010-11 Actual | \$700,000 |
| FY 2011-12 Proposed | \$300,000 |

Provides vertical construction loans to Community Based Development Organizations. (214-670-3601)

Economic Development GO Bond Program for Southern Dallas

| FY 2009-10 Actual | \$5,500,000 |
|---------------------|-------------|
| FY 2010-11 Actual | \$5,010,422 |
| FY 2011-12 Proposed | None |

Provides funding to promote private economic development in the southern area of the City including planning, designing, acquisition, demolition and construction for public streets and utilities. Also, provides funding for mixed-income residential or mixed-use transit oriented development in the southern sector including acquisition and demolition. (214-670-3633)

we all a consistent of gale a second second

Housing Development Loan Program

| FY 2010-11 Actual | \$2,000,000 |
|---------------------|-------------|
| FY 2011-12 Proposed | \$1,372,336 |

Provides private and non-profit organizations with loans/grants for the development of permanent supportive housing and senior housing including but not limited to pre-development costs, development costs, construction subsidies, relocation costs, demolition costs, acquisition costs, related acquisition costs and rental rehabilitation. (214-670-3601)

Dallas Housing Finance Corporation Multifamily Program

Funding subject to availability of bond proceeds

Provides financing through issuance of tax-exempt mortgage revenue bonds for new construction of multifamily housing for low- and moderate-income households. (214-671-8266)

Neighborhood Stabilization Program (NSP3)

| FY 2010-11 Actual | \$2,356,962 |
|---------------------|-------------|
| FY 2011-12 Proposed | None |

Provides funding for the establishment of financing mechanisms for the acquisition, maintenance, redevelopment and sale of foreclosed or abandoned properties for affordable housing. (214-670-3601)

ATTACHMENT C FY 2011-12 LAND BANK PLAN

and the second s

| 204 | Ε | 10TH | | 907 | AGNES | 13 | | ALTO GARDEN |
|------|---|------------|----|---------|----------|--------------|---|-------------|
| 401 | Е | 10TH | | 02 | AGNES | 1325 | | AMOS |
| 424 | W | 10TH | 18 | 323 | ALABAMA | 1333 | | AMOS |
| 912 | Е | 10TH | 21 | 19 | ALABAMA | 1340 | | AMOS |
| 1024 | Е | 10TH | 22 | 200 | ALABAMA | 2212 | | ANDERSON |
| 1027 | Е | 10TH | 22 | 206 | ALABAMA | 2223 | | ANDERSON |
| 1102 | Е | 10TH | 22 | 210 | ALABAMA | 2234 | | ANDERSON |
| 1124 | Е | 10TH | 22 | 214 | ALABAMA | 2243 | | ANDERSON |
| 1214 | Е | 10TH | 22 | 218 | ALABAMA | 2302 | | ANDERSON |
| 1221 | Е | 10TH | 22 | 222 | ALABAMA | 2414 | | ANDERSON |
| 1300 | Е | 10TH | | 226 | ALABAMA | 2710 | | ANDERSON |
| 1308 | Е | 10TH | | 104 | ALABAMA | 2017 | | ANGELINA |
| 1031 | Е | 11TH | | 12 | ALABAMA | 2914 | | ANGELINA |
| 1823 | Е | 11TH | | 23 | ALABAMA | 9414 | | ANGELUS |
| 2410 | Е | 11TH | | 22 | ALABAMA | 9422 | | ANGELUS |
| 722 | w | 12TH | | 331 | ALABAMA | 9430 | | ANGELUS |
| 901 | w | 12TH | | 335 | ALABAMA | 713 | | ANGUS |
| 917 | E | 12TH | | 847 | ALABAMA | 717 | | ANGUS |
| 911 | - | 18TH | | 900 | ALABAMA | 1514 | Е | ANN ARBOR |
| 2714 | | 1ST | |) 19 | ALABAMA | 1522 | E | ANN ARBOR |
| 4216 | | 1ST 1ST | | 926 | ALABAMA | 1719 | E | ANN ARBOR |
| 2304 | | 2ND | | 935 | ALABAMA | 2143 | E | ANN ARBOR |
| | | | |)39 | | | E | |
| 2008 | | 3RD | | | ALABAMA | 2207 2211 | E | ANN ARBOR |
| 1702 | | 4TH | |)14 | ALABAMA | | | ANN ARBOR |
| 1917 | | 4TH | |)38 | ALABAMA | 2215 | E | ANN ARBOR |
| 1921 | | 4TH | |)42 | ALABAMA | 2323 | E | ANN ARBOR |
| 2436 | | 51ST | | 02 | ALABAMA | 2516 | E | ANN ARBOR |
| 2611 | | 51ST | | 541 | ALAMAIN | 654 | | ANNAROSE |
| 2433 | | 52ND | | /15 | ALAMAIN | 710 | | ANNAROSE |
| 2436 | | 52ND | | 723 | ALAMAIN | 2111 | | ANNEX |
| 2522 | | 52ND | | 739 | ALAMAIN | 803 | | APACHE |
| 2612 | | 52ND | | 747 | ALAMAIN | 3725 | | ARANSAS |
| 2633 | | 52ND | | 514 | ALASKA | 3814 | | ARANSAS |
| 2641 | | 52ND | | 531 | ALASKA | 3826 | | ARANSAS |
| 2705 | | 52ND | | 706 | ALASKA | 3922 | | ARANSAS |
| 2727 | | 52ND | | 006 | ALASKA | 4114 | | ARANSAS |
| 618 | Е | 5TH | 24 | 102 | ALASKA | 2117 | | AREBA |
| 817 | Е | 6TH | 27 | 20 | ALASKA | 1711 | | ARIZONA |
| 918 | W | 7TH | 27 | 730 | ALASKA | 1918 | | ARIZONA |
| 115 | W | 8TH | 29 | 914 | ALASKA | 2021 | | ARIZONA |
| 406 | Е | 8TH | 29 | 927 | ALASKA | 2201 | | ARIZONA |
| 513 | Е | 8TH | 29 | 931 | ALASKA | 2209 | | ARIZONA |
| 1922 | Е | 8TH | 29 | 946 | ALASKA | 2221 | | ARIZONA |
| 1930 | Е | 8TH | 30 |)36 | ALASKA | 2227 | | ARIZONA |
| 2934 | W | 9TH | 31 | 23 | ALASKA | 2420 | | ARIZONA |
| 110 | S | ACRES | 4 | 14 | ALBRIGHT | 2430 | | ARIZONA |
| 111 | Ν | ACRES | 4 | 121 | ALCALDE | 2606 | | ARIZONA |
| 116 | Ν | ACRES | 29 | 902 | ALEX | 2609 | | ARIZONA |
| 230 | S | ACRES | 29 | 911 | ALEX | 2610 | | ARIZONA |
| 350 | Ν | ACRES | 29 | 927 | ALEX | 2618 | | ARIZONA |
| 1535 | | ADELAIDE | 20 |)55 | ALHAMBRA | 2642 | | ARIZONA |
| 1818 | | ADELAIDE | 40 | 04 | ALSBURY | 2716 | | ARIZONA |
| | | | | | | | | |

| 2814 | ARIZONA | 4311 | | AZTEC | 12402 | | BEAUFORD |
|------|----------------|------|---|-----------|-------|---|--------------------|
| 2914 | ARIZONA | 4118 | | BABCOCK | 1409 | | BEAUMONT |
| 3018 | ARIZONA | 1315 | | BADEN | 707 | Ν | BECKLEY |
| 3031 | ARIZONA | 1322 | | BADEN | 719 | Ν | BECKLEY |
| 3035 | ARIZONA | 1330 | | BADEN | 735 | Ν | BECKLEY |
| 3047 | ARIZONA | 118 | S | BAGLEY | 828 | Ν | BECKLEY |
| 3328 | ARIZONA | 400 | Ν | BAGLEY | 918 | S | BECKLEY |
| 8218 | ARLENE | 403 | Ν | BAGLEY | 1512 | S | BECKLEY |
| 5511 | ARLINGTON PARK | 1042 | N | BAGLEY | 2938 | s | BECKLEY |
| 3732 | ARMOR | 4019 | | BAKER | 3042 | S | BECKLEY |
| 3734 | ARMOR | 3916 | | BALCH | 3206 | S | BECKLEY |
| 3736 | ARMOR | 4503 | | BALDWIN | 3302 | S | BECKLEY |
| 3738 | ARMOR | 4727 | | BALDWIN | 8924 | - | BECKLEYCREST |
| 3742 | ARMOR | 4731 | | BALDWIN | 9116 | | BECKLEYCREST |
| 5 | ARMY | 4811 | | BALDWIN | 9224 | | BECKLEYVIEW |
| 20 | ARMY | 4819 | | BALDWIN | 9228 | | BECKLEYVIEW |
| 20 | ARMY | 4161 | | BALL | 209 | | BECKLEYWOOD |
| 21 | ARMY | 710 | | BANK | 336 | | BECKLEYWOOD |
| 22 | ARMY | 1114 | | BANK | 3200 | S | BELTLINE |
| | A. 50 CARL (A) | | | | 2058 | 3 | BEN HUR |
| 1614 | ARROW | 1615 | | BANNOCK | | | |
| 4504 | ASH | 1635 | | BANNOCK | 2065 | | BEN HUR |
| 4526 | ASH | 5135 | | BARBER | 2070 | | BEN HUR |
| 5407 | ASH | 2619 | | BARLOW | 2122 | | BEN HUR |
| 9566 | ASH CREEK | 2623 | | BARLOW | 2158 | | BEN HUR |
| 1 | ASHWOOD | 2709 | | BARLOW | 2164 | | BEN HUR |
| 2 | ASHWOOD | 2717 | | BARLOW | 2176 | | BEN HUR |
| 600 | ASPENDALE | 3301 | | BARNARD | 2182 | | BEN HUR |
| 3208 | ATLANTA | 5500 | | BARREE | 2222 | | BEN HUR |
| 3905 | ATLANTA | 5634 | | BARREE | 7041 | | BENNING |
| 3942 | ATLANTA | 5734 | | BARREE | 2726 | | BENROCK |
| 1833 | ATLAS | 916 | | BAYONNE | 2730 | | BENROCK |
| 5301 | AUDREY | 1115 | | BAYONNE | 2731 | | BENROCK |
| 1000 | | 1000 | | DAVOIDE | 2806 | | PENDOCK |
| 1906 | MEADOW | 1836 | | BAYSIDE | 2806 | | BENROCK BENROCK |
| 409 | | 2019 | ~ | BAYSIDE | 2807 | | |
| 415 | AVE A | 605 | S | BEACON | 2815 | | BENROCK |
| 1 | AVE D | 3313 | | BEALL | 2823 | | BENROCK |
| 423 | AVE E | 3327 | | BEALL | 2830 | | BENROCK |
| 444 | AVE E | 3330 | | BEALL | 2906 | | BENROCK |
| 319 | AVE F | 8119 | | BEARDEN | 2907 | | BENROCK |
| 351 | AVE F | 3023 | | BEAUCHAMP | 2918 | | BENROCK |
| 418 | AVE F | 3066 | | BEAUCHAMP | 2934 | | BENROCK |
| 327 | AVE G | 3300 | | BEAUCHAMP | 2938 | | BENROCK |
| 419 | AVE H | 3302 | | BEAUCHAMP | 2946 | | BENROCK |
| 516 | AVE H | 3421 | | BEAUCHAMP | 2947 | | BENROCK |
| 419 | AVE L | 1534 | | BEAUFORD | 2954 | | BENROCK |
| 405 | AVE L | 1553 | | BEAUFORD | 2955 | | BENROCK |
| 410 | AVE L | 1577 | | BEAUFORD | 2963 | | BENROCK |
| 3962 | AVOCADO | 1643 | | BEAUFORD | 9350 | | BERMUDA |
| 4202 | AZTEC | 1737 | | BEAUFORD | 3401 | | BERNAL |
| 4208 | AZTEC | 1739 | | BEAUFORD | 5518 | | BERNAL |
| 4212 | AZTEC | 1819 | | BEAUFORD | 5704 | | BERNAL |
| 4306 | AZTEC | 1821 | | BEAUFORD | 5708 | | BERNAL |
| | | | | | | | |

| 5726 | BERNAL | 1308 | | BLISS | 5140 | | BOURQUIN |
|------|-------------|------|---|-------------|------|---|-------------|
| 534 | BETHPAGE | 1314 | | BLISS | 5144 | | BOURQUIN |
| 630 | BETHPAGE | 1318 | | BLISS | 5213 | | BOURQUIN |
| 634 | BETHPAGE | 1022 | | BLUEBERRY | 5424 | | BOURQUIN |
| 707 | BETHPAGE | 9025 | | BLUECREST | 2710 | | BOYNTON |
| 714 | BETHPAGE | 9211 | | BLUECREST | 2718 | | BOYNTON |
| 2210 | BETHURUM | 5868 | | BLUFFMAN | 1044 | | BRADFIELD |
| 2743 | BETHURUM | 6006 | | BLUNTER | 4507 | | BRADSHAW |
| 845 | BETTERTON | 6007 | | BLUNTER | 3216 | | BRANDON |
| 903 | BETTERTON | 6014 | | BLUNTER | 4814 | | BRASHEAR |
| 1015 | BETTERTON | 402 | | BOBBIE | 4818 | | BRASHEAR |
| 1101 | BETTERTON | 416 | | BOBBIE | 4822 | | BRASHEAR |
| 1105 | BETTERTON | 417 | | BOBBIE | 4930 | | BRASHEAR |
| 1112 | BETTERTON | 8329 | | BOHANNON | 1429 | | BRIAR CLIFF |
| 1131 | BETTERTON | 5635 | | BON AIR | 1544 | | BRIAR CLIFF |
| 1139 | BETTERTON | 5643 | | BON AIR | 414 | | BRIDGES |
| 5414 | BEXAR | 5647 | | BON AIR | 6816 | | BRIERFIELD |
| 6018 | BEXAR | 5663 | | BON AIR | 7005 | | BRIERFIELD |
| 6022 | BEXAR | 5707 | | BON AIR | 2908 | | BRIGHAM |
| 6812 | BEXAR | 5711 | | BON AIR | 2916 | | BRIGHAM |
| 7011 | BEXAR | 5714 | | BON AIR | 2920 | | BRIGHAM |
| 7013 | BEXAR | 5731 | | BON AIR | 700 | S | BRIGHTON |
| 1711 | BICKERS | 5735 | | BON AIR | 8823 | | BRILEY |
| 1823 | BICKERS | 5739 | | BON AIR | 2330 | | BRITTON |
| 3423 | BICKERS | 1240 | Ν | BOND | 2519 | | BRITTON |
| 3642 | BICKERS | 1252 | N | BOND | 2610 | | BRITTON |
| 3706 | BICKERS | 315 | | BONNIE VIEW | 2822 | | BRITTON |
| 3724 | BICKERS | 327 | | BONNIE VIEW | 2914 | | BRITTON |
| 4006 | BIGLOW | 332 | | BONNIE VIEW | 1031 | | BROADVIEW |
| 4151 | BIGLOW | 345 | | BONNIE VIEW | 1116 | | BROCK |
| 4155 | BIGLOW | 417 | | BONNIE VIEW | 1121 | | BROCK |
| 4175 | BIGLOW | 440 | | BONNIE VIEW | 1123 | | BROCK |
| 4214 | BIGLOW | 1529 | | BONNIE VIEW | 4923 | | BRONX |
| 4218 | BIGLOW | 2202 | | BONNIE VIEW | 2119 | | BROOKHAVEN |
| 3126 | BILL HARROD | 2210 | | BONNIE VIEW | 2627 | w | BROOKLYN |
| 2615 | BIRDSONG | 2214 | | BONNIE VIEW | 2858 | W | BROOKLYN |
| 2401 | BIRMINGHAM | 2538 | | BONNIE VIEW | 823 | | BROOKWOOD |
| 2408 | BIRMINGHAM | 3815 | | BONNIE VIEW | 912 | | BROOKWOOD |
| 2501 | BIRMINGHAM | 4114 | | BONNIE VIEW | 917 | | BROOKWOOD |
| 2521 | BIRMINGHAM | 4310 | | BONNIE VIEW | 923 | | BROOKWOOD |
| 2825 | BIRMINGHAM | 4431 | | BONNIE VIEW | 929 | | BROOKWOOD |
| 2901 | BIRMINGHAM | 5603 | | BONNIE VIEW | 936 | | BROOKWOOD |
| 2909 | BIRMINGHAM | 3515 | | BOOKER | 2007 | | BROWDER |
| 2931 | BIRMINGHAM | 3516 | | BOOKER | 2009 | | BROWDER |
| 3021 | BIRMINGHAM | 3339 | | BORGER | 408 | Е | BROWNLEE |
| 3034 | BIRMINGHAM | 3434 | | BORGER | 7720 | | BROWNSVILLE |
| 3118 | BIRMINGHAM | 3603 | | BORGER | 7721 | | BROWNSVILLE |
| 3725 | BLACK OAK | 1219 | | BOSWELL | 7724 | | BROWNSVILLE |
| 1210 | BLISS | 1220 | | BOSWELL | 7727 | | BROWNSVILLE |
| 1210 | BLISS | 6623 | | BOULDER | 7732 | | BROWNSVILLE |
| 1218 | BLISS | 2020 | | BOURBON | 7735 | | BROWNSVILLE |
| 1222 | BLISS | 5011 | | BOURQUIN | 7743 | | BROWNSVILLE |
| | | | | | | | |

and the state of the second second

| 9529 | | BROWNWOOD | 2020 | | CALYPSO | 2806 | | CARTER |
|-------|---|-------------|------|---|------------|--------------|---|--------------|
| 4015 | | BRUNDRETTE | 2038 | | CALYPSO | 2818 | | CARTER |
| 4018 | | BRUNDRETTE | 2058 | | CALYPSO | 5807 | | CARY |
| 4022 | | BRUNDRETTE | 2612 | | CAMEL | 5815 | | CARY |
| 9999 | Ν | BUCKNER | 2627 | | CAMEL | 5817 | | CARY |
| 2418 | | BUDD | 2630 | | CAMEL | 10534 | | CASTLEROCK |
| 15319 | | BUDEUDY | 2631 | | CAMEL | 3706 | | CAUTHORN |
| 15323 | | BUDEUDY | 2634 | | CAMEL | 3824 | | CAUTHORN |
| 709 | | BUICK | 2706 | | CAMEL | 3907 | | CAUTHORN |
| 2606 | | BURGER | 2708 | | CAMEL | 2322 | | CEDAR CREST |
| 2610 | | BURGER | 2710 | | CAMEL | 2536 | | CEDAR CREST |
| 2626 | | BURGER | 2741 | | CAMEL | 3303 | | CEDAR LAKE |
| 2818 | | BURGER | 2743 | | CAMEL | 1421 | | CEDAR OAKS |
| 1004 | | BURLINGTON | 6218 | | CANAAN | 1427 | | CEDAR OAKS |
| 1515 | | BURLINGTON | 1505 | | CANADA | 5405 | | CEDAR RIDGE |
| 2310 | | BURLINGTON | 1902 | | CANADA | 4571 | | CEDARDALE |
| 4516 | | | 3018 | | CANADA | 4736 | | CEDARDALE |
| | | BURMA | | | | | | CEDARDALE |
| 4532 | | BURMA | 3511 | | CANADA | 4820 3711 | c | CENTRAL |
| 4536 | | BURMA | 3523 | | CANADA | | S | |
| 4540 | | BURMA | 3845 | | CANADA | 3713 | S | CENTRAL |
| 4628 | | BURMA | 3931 | | CANADA | 3717 | S | CENTRAL |
| 4640 | | BURMA | 4023 | | CANADA | 3741 | S | CENTRAL |
| 4726 | | BURMA | 4643 | | CANADA | 2103 | | CHALK HILL |
| 4741 | | BURMA | 4007 | | CANAL | 2123 | | CHALK HILL |
| 4744 | | BURMA | 4317 | | CANAL | 2623 | | CHALK HILL |
| 4745 | | BURMA | 4511 | | CANAL | 1204 | | CHARLOTTE |
| 4815 | | BURMA | 2840 | | CANARY | 1205 | | CHARLOTTE |
| 4830 | | BURNSIDE | 1829 | - | CANELO | 1302 | | CHARLOTTE |
| 4914 | | BURNSIDE | 213 | E | CANTY | 1332 | | CHARLOTTE |
| 5114 | | BURNSIDE | 1614 | | CANYON | 5910 | | CHELSEA |
| 5154 | | BURNSIDE | 2012 | | CANYON | 5918 | | CHELSEA |
| 555 | | BURRELL | 2016 | | CANYON | 5922 | | CHELSEA |
| 561 | W | BURRELL | 7724 | | CARBONDALE | 5934 | | CHELSEA |
| 9800 | | C F HAWN | 7728 | | CARBONDALE | 5935 | | CHELSEA |
| 10100 | | C F HAWN | 7824 | | CARBONDALE | 5941 | | CHELSEA |
| 13800 | | C F HAWN | 8110 | | CARBONDALE | 5945 | | CHELSEA |
| 14000 | | C F HAWN | 8450 | | CARBONDALE | 6003 | | CHELSEA |
| 4510 | | C.L. VEASEY | 4229 | | CARDINAL | 6006 | | CHELSEA |
| 4710 | | C.L. VEASEY | 4310 | | CARDINAL | 4346 | | CHERBOURG |
| 2419 | | CADILLAC | 4410 | | CARDINAL | 4514 | | CHERBOURG |
| 2422 | | CADILLAC | 3709 | | CARL | 4525 | | CHERBOURG |
| 1521 | | CALDWELL | 3802 | | CARL | 4549 | | CHERBOURG |
| 1554 | | CALDWELL | 4214 | | CARL | 4608 | | CHERBOURG |
| 1613 | | CALDWELL | 4245 | | CARL | 4612 | | CHERBOURG |
| 1615 | | CALDWELL | 2617 | | CARPENTER | 4627 | | CHERBOURG |
| 1618 | | CALDWELL | 2621 | | CARPENTER | 4636 | | CHERBOURG |
| 3332 | | CALHOUN | 2633 | | CARPENTER | 4639 | | CHERBOURG |
| 3431 | | CALHOUN | 2707 | | CARPENTER | 4643 | | CHERBOURG |
| 3502 | | CALHOUN | 3715 | | CARPENTER | 4647 | | CHERBOURG |
| 3506 | | CALHOUN | 4006 | | CARPENTER | 238 | Е | CHERRY POINT |
| 1920 | | CALYPSO | 4211 | | CARPENTER | 307 | Е | CHERRY POINT |
| 2008 | | CALYPSO | 2800 | | CARTER | 315 | Ε | CHERRY POINT |
| | | | | | | | | |

| 323 | Е | CHERRY POINT | 944 | | CLEARFIELD | 3034 | | COLUMBINE |
|--------------|---|------------------|--------------|---|----------------------|------------|--------|--------------------|
| 331 | E | CHERRY POINT | 2563 | | CLEARVIEW | 3040 | | COLUMBINE |
| 339 | E | CHERRY POINT | 419 | | CLEAVES | 3048 | | COLUMBINE |
| 2919 | - | CHERRY VALLEY | 438 | | CLEAVES | 1100 | | COMAL |
| 1335 | | CHEYENNE | 447 | | CLEAVES | 1102 | | COMAL |
| 1933 | | CHEYENNE | 3216 | | CLEVELAND | 1110 | | COMAL |
| 1939 | | CHEYENNE | 3512 | | CLEVELAND | 1204 | | COMANCHE |
| 3102 | | CHICAGO | 3642 | | CLEVELAND | 1205 | | COMANCHE |
| 3222 | | CHICAGO | 4100 | | CLEVELAND | 1208 | | COMANCHE |
| 3338 | | CHICAGO | 4521 | | CLEVELAND | 1209 | | COMANCHE |
| 3610 | | CHICAGO | 222 | S | CLIFF | 1212 | | COMANCHE |
| 3314 | | CHIHUAHUA | 612 | Ν | CLIFF | 1213 | | COMANCHE |
| 3400 | | CHIHUAHUA | 616 | Ν | CLIFF | 1216 | | COMANCHE |
| 3429 | | CHIHUAHUA | 510 | S | CLINTON | 1202 | | COMPTON |
| 3438 | | CHIHUAHUA | 818 | S | CLINTON | 1311 | | COMPTON |
| 3502 | | CHIHUAHUA | 1521 | Ν | CLINTON | 1315 | | COMPTON |
| 5308 | | CHIPPEWA | 2036 | | CLOUDCROFT | 1316 | | COMPTON |
| 2723 | | CHOICE | 7339 | | CLOVERGLEN | 1325 | | COMPTON |
| 2402 | | CHRYSLER | 2974 | | CLOVIS | 7506 | | CONCORD |
| 2411 | | CHRYSLER | 2987 | | CLOVIS | 1 | | CONCORDIA |
| 2415 | | CHRYSLER | 2203 | | CLYMER | 2403 | | CONKLIN |
| 2518 | | CHRYSLER | 2407 | | CLYMER | 2409 | | CONKLIN |
| 1027 | | CHURCH | 2411 | | CLYMER | 2411 | | CONKLIN |
| 1030 | | CHURCH | 2607 | | CLYMER | 2614 | | CONKLIN |
| 1033 | | CHURCH | 3306 | | CLYMER | 1612 | | CONNER |
| 1103 | | CHURCH | 24 | | COLDBROOK | 2046 | | COOL MIST |
| 1109 | | CHURCH | 28 | | COLDBROOK | 2058 | | COOL MIST |
| 1124 | | CHURCH | 2247 | | COLDBROOK | 2140 | | COOL MIST |
| 1136 | | CHURCH | 1216 | | COLEMAN | 2147 | | COOL MIST |
| 1403 | | CHURCH | 1220 | | COLEMAN | 2157 | | COOL MIST |
| 1410 | | CHURCH | 1307 | | COLEMAN | 2170 | | COOL MIST |
| 9 | | CIRCLEWOOD | 1314 | | COLEMAN | 2191 | | COOL MIST |
| 9538 | | CIRCLEWOOD | 6917 | | COLESHIRE | 2200 | | COOL MIST |
| 2612 | | CLARENCE | 4505 | | COLLINS | 2247 | | COOL MIST |
| 2616 | | CLARENCE | 4818 | | COLLINS | 2364 | | COOL MIST |
| 2630 | | CLARENCE | 4904 | | COLLINS | 3942 | | COOLIDGE |
| 2737 | | CLARENCE | 2815 | | COLONIAL | 2704 | | COOMBS |
| 911 | W | CLARENDON | 3600 | | COLONIAL | 2712 | | COOMBS |
| 915 | W | CLARENDON | 3613 | | COLONIAL | 2716 | | COOMBS |
| 1316 | Е | CLARENDON | 4522 | | COLONIAL | 2210 | | COOPER |
| 1403 | Е | CLARENDON | 4600 | | COLONIAL | 2216 | | COOPER |
| 914 | | CLAUDE | 4902 | | COLONIAL COLONIAL | 3918 | | COPELAND |
| 1009 | | CLAUDE | 4904 | | | 4003 | | COPELAND |
| 1102 | | CLAUDE CLAUDE | 4919 5003 | | COLONIAL COLONIAL | 4005 | | COPELAND |
| 1104 | | | | | | 4114 | | COPELAND |
| 1201 | | CLAUDE | 5012 5019 | | COLONIAL COLONIAL | 4322 | | COPELAND |
| 1204 1209 | | CLAUDE CLAUDE | | | | 4323 | | |
| 1209 | | CLAUDE | 5031 | | COLONIAL | 4335 | c | |
| 1222 | | CLAUDE | 5218 5323 | | COLONIAL COLONIAL | 224 621 | S S | CORINTH CORINTH |
| 1432 | | CLAUDIA | | N | COLSON | 800 | S S | CORINTH |
| 810 | | CLEARFIELD | 202 3020 | Ν | COLUMBINE | 1331 | 3 | CORINTH |
| 010 | | | 5020 | | SOLOMBINE | 1001 | | JORIGHT |

| 1630 | | CORINTH | 2404 | | CROSSMAN | | 632 | Ν | DENLEY |
|-------|---|---------------|------|---|------------|---|--------------|---|--------------------|
| 1910 | | CORINTH | 2415 | | CROSSMAN | | 1410 | S | DENLEY |
| 1912 | | CORINTH | 3105 | | CROSSMAN | | 1438 | S | DENLEY |
| 7440 | | CORONADO | 3438 | | CROSSMAN | | 1732 | S | DENLEY |
| 3341 | | CORONET | 9643 | | CROWNFIELD | | 2416 | S | DENLEY |
| 4515 | | CORREGIDOR | 9649 | | CROWNFIELD | | 2719 | S | DENLEY |
| 4516 | | CORREGIDOR | 4303 | | CROZIER | | 2907 | s | DENLEY |
| 4519 | | CORREGIDOR | 115 | | CUNEY | | 4019 | S | DENLEY |
| 4520 | | CORREGIDOR | 119 | | CUNEY | | 4021 | S | DENLEY |
| 4523 | | CORREGIDOR | 2018 | | CUSTER | | 4506 | S | DENLEY |
| 4524 | | CORREGIDOR | 2123 | | CUSTER | | 4718 | s | DENLEY |
| 4525 | | CORREGIDOR | 2127 | | CUSTER | | 2104 | = | DENMARK |
| 4538 | | CORREGIDOR | 2130 | | CUSTER | | 2116 | | DENMARK |
| 4552 | | CORREGIDOR | 2214 | | CUSTER | | 2122 | | DENMARK |
| 4553 | | CORREGIDOR | 2623 | | CUSTER | | 2171 | | DENMARK |
| 4556 | | CORREGIDOR | 2656 | | CUSTER | | 2317 | | DENMARK |
| 4559 | | CORREGIDOR | 1317 | | DACKI | | 1831 | | DENNISON |
| 4603 | | CORREGIDOR | 3231 | | DAHLIA | | 1966 | | DENNISON |
| | | CORREGIDOR | 917 | | DALE | | 3330 | | DETONTE |
| 4604 | | | 22 | | DALVIEW | | 3919 | | DIAMOND |
| 4607 | | CORREGIDOR | | | | | 4000 | | DIAMOND |
| 4623 | | CORREGIDOR | 1250 | | DALVIEW | | | | |
| 4627 | | CORREGIDOR | 1254 | | DALVIEW | | 1303 | | DICEMAN |
| 4631 | | CORREGIDOR | 1258 | | DALVIEW | | 1418 | | DICEMAN |
| 4639 | | CORREGIDOR | 1307 | | DALVIEW | | 1424 | | |
| 4643 | | CORREGIDOR | 1315 | | DALVIEW | | 1429 | | DICEMAN DILDOCK |
| 4644 | | CORREGIDOR | 1319 | | DALVIEW | | 3714 7830 | | |
| 4647 | | CORREGIDOR | 1428 | | DALVIEW | | | | DOAK |
| 4648 | | CORREGIDOR | 1435 | | | | 1026 | | DODD |
| 10436 | | CORY | 353 | | DANIELDALE | | 4701 | | DOLPHIN |
| 8926 | | COTTONVALLEY | 365 | | DANIELDALE | | 4705 | | DOLPHIN |
| 9008 | | COTTONVALLEY | 431 | | DANIELDALE | | 2935 | | DON |
| 2718 | | COUNCIL | 803 | | DANIELDALE | | 2939 | | DON |
| 2518 | | CRADDOCK | 2225 | | DATHE | | 2712 | | DONALD |
| 3615 | | CRANE | 2241 | | DATHE | | 2716 | | DONALD |
| 3623 | | CRANE | 2403 | | DATHE | | 8943 | | DONNYBROOK |
| 3629 | | CRANE | 2411 | | DATHE | | 1626 | | DORCHESTER |
| 3639 | | CRANE | 2610 | | DATHE | | 2608 | | DORRIS |
| 3716 | | CRANE | 2611 | | DATHE | | 2718 | | DORRIS |
| 1 | | CRANFILL | 2822 | | DAWSON | | 2902 | | DORRIS |
| 4419 | | CRANFILL | 3804 | | DE MAGGIO | | 2909 | | DORRIS |
| 4508 | | CRANFILL | 1611 | | DEAN | | 2914 | | DORRIS |
| 4517 | | CRANFILL | 7 | | DEEP GREEN | | 220 | | DOWDY FERRY |
| 4525 | | CRANFILL | 3506 | | DEL REY | | 512 | | DOWDY FERRY |
| 800 | Ν | CRAWFORD | 3534 | | DEL REY | | 708 | | DOWDY FERRY |
| 8471 | | CREEKWOOD | 3811 | | DELHI | | 710 | | DOWDY FERRY |
| 3835 | | CREPE MYRTLE | 3922 | | DELHI | | 1344 | | DOWDY FERRY |
| 2523 | | CREST | 2510 | | DELL VIEW | | 2028 | | DOWDY FERRY |
| 502 | | CRETE | 100 | S | DENLEY | | 2111 | | DOWDY FERRY |
| 1 | | CRIMNSON | 419 | Ν | DENLEY | | 1726 | | DRISKELL |
| 3670 | | CRIPPLE CREEK | 421 | Ν | DENLEY | 1 | 1570 | | DRUMMOND |
| 2311 | | CROSS | 505 | Ν | DENLEY | | 319 | | DU BOIS |
| 2710 | | CROSS | 527 | Ν | DENLEY | | 407 | | DU BOIS |
| | | | | | | | | | |

| _ 2 | | | | | | | | |
|------|---|-----------|------|---|------------------------|------|-----|-----------|
| 523 | | DU BOIS | 9999 | | EDD | 746 | | ELWAYNE |
| 2031 | | DUDLEY | 1222 | | EDGEFIELD | 747 | | ELWAYNE |
| 810 | | DULUTH | 317 | | EDGEMONT | 77(| | ELWAYNE |
| 1826 | | DULUTH | 914 | | EDGEMONT | 759 | | EMBERWOOD |
| 1926 | | DULUTH | 1316 | S | EDGEMONT | 547 | | EMBREY |
| 3512 | | DUNBAR | 1322 | | EDGEMONT | 559 |) | EMBREY |
| 8529 | | DUNLAP | 1421 | | EDGEMONT | 1303 | 3 | EMILY |
| 8730 | | DUNLAP | 1627 | | EDGEMONT | 1307 | 7 | ENGLEWOOD |
| 2613 | | DURHAM | 3117 | | EDGEWOOD | 4021 | | ESMALDA |
| 2626 | | DURHAM | 3502 | | EDGEWOOD | 4048 | 3 | ESMALDA |
| 2628 | | DURHAM | 2829 | | EISENHOWER | 410 | 7 | ESMALDA |
| 706 | Ν | DWIGHT | 3203 | | EISENHOWER | 6519 |) | ETHEL |
| 1024 | | DWIGHT | 3000 | | EL BENITO | 173 | 5 | EUGENE |
| 2334 | N | DYSON | 3506 | | EL BENITO | 1743 | 3 | EUGENE |
| 2523 | | DYSON | 2961 | | EL TOVAR | 2226 | 3 | EUGENE |
| 812 | | EADS | 2969 | | EL TOVAR | 2228 | | EUGENE |
| 816 | | EADS | 2973 | | EL TOVAR | 223 | | EUGENE |
| 818 | | EADS | 6413 | | ELAM | 2306 | | EUGENE |
| 2937 | | EAGLE | 6520 | | ELAM | 6120 | | EVERGLADE |
| 2961 | | EAGLE | 8314 | | ELAM | 604 | | |
| 4729 | | EAST SIDE | 623 | | ELI | 1202 | | |
| 4932 | | EAST SIDE | 1400 | | ELK CREEK | 120/ | | |
| | | | 1400 | | | 121 | | |
| 2724 | | EASTER | | | ELK CREEK ELK CREEK | | | |
| 2806 | | EASTER | 1425 | | | 1631 | | |
| 4114 | | EASTER | 1507 | | ELK CREEK | 182 | | |
| 4114 | | EASTER | 730 | | ELKHART | 201 | | |
| 4150 | | EASTER | 619 | | ELLA | 231 | | |
| 4162 | | EASTER | 638 | | ELLA | 2324 | | |
| 4166 | | EASTER | 746 | | ELLA | 250 | | |
| 4204 | | EASTER | 1207 | | ELLENWOOD | 261 | | |
| 4218 | | EASTER | 915 | | ELMDALE | 262 | | |
| 4219 | | EASTER | 107 | | ELMORE | 2704 | | |
| 4246 | | EASTER | 231 | E | ELMORE | 273 | | |
| 1915 | | EBBTIDE | 338 | W | ELMORE | 440 | | _ |
| 2106 | | EBBTIDE | 1618 | Е | ELMORE | 1318 | 3 | EXETER |
| 5018 | | ECHO | 1622 | Е | ELMORE | 1346 | | EXETER |
| 2054 | | ECHO LAKE | 1743 | Е | ELMORE | 1349 | | EXETER |
| 2147 | | ECHO LAKE | 1711 | W | ELMWOOD | 1414 | | EXETER |
| 2170 | | ECHO LAKE | 659 | | ELSBERRY | 1423 | | EXETER |
| 2182 | | ECHO LAKE | 726 | | ELSBETH | 1550 |) | EXETER |
| 2188 | | ECHO LAKE | 653 | | ELSTON | 2322 | 2 | EXETER |
| 2194 | | ECHO LAKE | 711 | | ELSTON | 2522 | 2 | EXETER |
| 2204 | | ECHO LAKE | 3012 | | ELVA | 2538 | 3 | EXETER |
| 2217 | | ECHO LAKE | 3108 | | ELVA | 2626 | 5 | EXETER |
| 2323 | | ECHO LAKE | 3110 | | ELVA | 263 | | EXETER |
| 2050 | | EDD | 3202 | | ELVA | 263 | | EXETER |
| 2058 | | EDD | 522 | | ELWAYNE | 2510 |) | EXLINE |
| 2111 | | EDD | 548 | | ELWAYNE | 2514 | f - | EXLINE |
| 2147 | | EDD | 631 | | ELWAYNE | 2534 | ŀ | EXLINE |
| 2341 | | EDD | 650 | | ELWAYNE | 2535 | 5 | EXLINE |
| 2347 | | EDD | 659 | | ELWAYNE | 2540 | | EXLINE |
| 3041 | | EDD | 706 | | ELWAYNE | 2722 | 2 | EXLINE |
| | | | | | | | | |

| 2726 | EXLINE | 2720 | FATIMA | 1520 | S | FITZHUGH |
|------|--|--|--|----------------------------|-----------|------------|
| 2730 | EXLINE | 2722 | FATIMA | 1625 | S | FITZHUGH |
| 2734 | EXLINE | 2723 | FATIMA | 1627 | S | FITZHUGH |
| 2735 | EXLINE | 2724 | FATIMA | 3311 | S | FITZHUGH |
| 526 | EZEKIAL | 2737 | FATIMA | 3706 | S | FITZHUGH |
| 540 | EZEKIAL | 521 | FAULK | 4222 | S | FITZHUGH |
| 610 | EZEKIAL | 531 | FAULK | 1014 | s | FIVE MILE |
| 618 | EZEKIAL | 1411 | FAYETTE | 1022 | w | FIVE MILE |
| 722 | EZEKIAL | 4629 | FELLOWS | 1531 | W | FLEETWOOD |
| 731 | EZEKIAL | 4724 | FELLOWS | 1630 | | FLEETWOOD |
| 734 | EZEKIAL | 4728 | FELLOWS | 304 | | FLEMING |
| 746 | EZEKIAL | 4732 | FELLOWS | 312 | | FLEMING |
| 747 | EZEKIAL | 4736 | FELLOWS | 1218 | | FLETCHER |
| 750 | EZEKIAL | 4752 | FELLOWS | 1300 | | FLETCHER |
| 754 | EZEKIAL | 4816 | FELLOWS | 1308 | | FLETCHER |
| 7817 | FAIRPORT | 4820 | FELLOWS | 1325 | | FLETCHER |
| 7909 | FAIRPORT | 4836 | FELLOWS | 1330 | | FLETCHER |
| 8123 | FAIRPORT | 4844 | FELLOWS | 1302 | | FOLEY |
| | FANNIE | 2414 | FELTON | 1302 | | FOLEY |
| 5306 | | | FERNWOOD | 2423 | | FONVILLE |
| 5410 | FANNIE | 806 | FERNWOOD | 12800 | | FOOTHILL |
| 5524 | FANNIE | 1527 | | | | |
| 5608 | FANNIE | 1835 | FERNWOOD | 1335 | | FORDHAM |
| 2812 | FARRAGUT | 2521 | FERNWOOD | 1526 | | FORDHAM |
| 2823 | FARRAGUT | 2526 | FERNWOOD | 1746 | | FORDHAM |
| 2825 | FARRAGUT | 2603 | FERNWOOD | 2218 | | FORDHAM |
| 2844 | FARRAGUT | 2639 | FERNWOOD | 2246 | | FORDHAM |
| 2845 | FARRAGUT | 3001 | FERNWOOD | 2522 | | FORDHAM |
| 2861 | FARRAGUT | 3217 | FERNWOOD | 2729 | | FORDHAM |
| 2870 | FARRAGUT | 3922 | FERNWOOD | 2733 | | FORDHAM |
| 2311 | FATIMA | 3930 | FERNWOOD | 2751 | | FORDHAM |
| 2319 | FATIMA | 2612 | FERRIS | 2819 | | FORDHAM |
| 2323 | FATIMA | 2620 | FERRIS | 2826 | | FORDHAM |
| 2328 | FATIMA | 301 | FIDELIS | 2839 | | FORDHAM |
| 2336 | FATIMA | 8820 | FILES | 3217 | | FORDHAM |
| 2339 | FATIMA | 8919 | FILES | 3223 | | FORDHAM |
| 2350 | FATIMA | 4008 | FINIS | 3300 | | FORDHAM |
| 2354 | FATIMA | 4011 | FINIS | 2923 | | FOREMAN |
| 2358 | FATIMA | 2402 | FINKLEA | 3423 | | FORNEY |
| 2362 | FATIMA | 2406 | FINKLEA | 3427 | | FORNEY |
| 2363 | FATIMA | 2410 | FINKLEA | 3511 | | FORNEY |
| 2366 | FATIMA | 2414 | FINKLEA | 1900 | | FORT WORTH |
| 2367 | FATIMA | 2418 | FINKLEA | 114 | | FRANCES |
| 2371 | FATIMA | 2430 | FINKLEA | 210 | Ν | FRANCES |
| 2375 | FATIMA | 4500 | FIRESIDE | 215 | Ν | FRANCES |
| 2407 | FATIMA | 9305 | FIRESIDE | 218 | Ν | FRANCES |
| 2420 | FATIMA | 9309 | FIRESIDE | 218 | Ν | FRANCES |
| 2523 | FATIMA | 1 | FISH | 315 | S | FRANCES |
| 2709 | FATIMA | 2708 | FISH TRAP | 2726 | | FRANK |
| 2714 | FATIMA | 2714 | FISH TRAP | 3714 | | FRANK |
| 2717 | FATIMA | 5124 | FITCHBURG | 3807 | | FRANK |
| 2718 | FATIMA | 5512 | FITCHBURG | 4010 | | FRANK |
| 2719 | FATIMA | 1315 | FITZHUGH | 4117 | | FRANK |
| 4328 | FRANK | 1618 | GARZA | 2339 | | GOOCH |
| | 6 1 1 10 1 10 10 10 10 10 10 10 10 10 10 | an a | na an a | a subserve where is a sub- | 100 D. D. | |

| 4504 | FRANK | 1630 | | GARZA | 2346 | | GOOCH |
|-------|--------------|------|---|----------------|-------|---|----------------|
| 4535 | FRANK | 1634 | | GARZA | 2403 | | GOOCH |
| 4602 | FRANK | 1733 | | GARZA | 2420 | | GOOCH |
| 4611 | FRANK | 1735 | | GARZA | 2503 | | GOOCH |
| 2726 | FRAZIER | 1742 | | GARZA | 2701 | | GOOCH |
| 2739 | FRAZIER | 1823 | | GARZA | 2809 | | GOOCH |
| 1321 | FRIENDSHIP | 2900 | | GAY | 2814 | | GOOCH |
| 1321 | FRIENDSHIP | 2909 | | GAY | 2820 | | GOOCH |
| 4838 | FRIO | 2910 | | GAY | 2825 | | GOOCH |
| 1000 | FRONT | 2914 | | GAY | 2412 | | GOOD LATIMER |
| 1219 | FRONT | 1238 | | GEORGIA | 2425 | S | GOOD LATIMER |
| 2817 | FROST | 1410 | | GEORGIA | 1900 | | GOULD |
| 2850 | FROST | 1514 | | GEORGIA | 2608 | | GOULD |
| 2858 | FROST | 1537 | | GEORGIA | 2700 | | GOULD |
| 2859 | FROST | 2723 | | GERTRUDE | 9700 | | GRADY |
| 2870 | FROST | 2522 | | GHENT | 10706 | | GRADY |
| 2874 | FROST | 2555 | | GHENT | 608 | | GRAHAM |
| 9351 | FROSTWOOD | 2401 | | GIBBS WILLIAMS | 702 | | GRAHAM |
| 4014 | FUREY | 2445 | | GIBBS WILLIAMS | 710 | | GRAHAM |
| 4015 | FUREY | 2521 | | GIBBS WILLIAMS | 1502 | | GRAND |
| 4031 | FUREY | 3526 | | GIBSONDELL | 1507 | | GRAND |
| 4127 | FUREY | 4513 | | GINGER | 1910 | | GRAND |
| 4130 | FUREY | 4539 | | GINGER | 2524 | | GRAND |
| 4131 | FUREY | 2434 | | GIVENDALE | 2534 | | GRAND |
| 2651 | GADBERRY | 2502 | | GIVENDALE | 2723 | | GRAND |
| 1910 | GALLAGHER | 2506 | | GIVENDALE | 4309 | | GRAND |
| 1950 | GALLAGHER | 2510 | | GIVENDALE | 1101 | Е | GRANT |
| 3404 | GALLAGHER | 9 | | GLADEWATER | 1231 | | GRANT |
| 3510 | GALLAGHER | 4116 | | GLADEWATER | 1307 | | GRANT |
| 3710 | GALLAGHER | 4126 | | GLADEWATER | 3017 | | GRAYSON |
| 0/10 | ONEENOTIEN | 4120 | | OE DE MAIER | | | GREAT TRINITY |
| 5215 | GALLAGHER | 4154 | | GLADEWATER | 1 | | FOREST |
| 2207 | GALLATIN | 4170 | | GLADEWATER | 804 | | GREEN CASTLE |
| 2254 | GARDEN | 4227 | | GLADEWATER | 804 | | GREEN CASTLE |
| 2403 | GARDEN | 4247 | | GLADEWATER | 9999 | | GREENGROVE |
| 2425 | GARDEN | 4327 | | GLADEWATER | 13101 | | GREENGROVE |
| 13600 | GARDEN GROVE | 1415 | | GLEN | 13305 | | GREENGROVE |
| 13826 | GARDEN GROVE | 5722 | | GLEN FOREST | 214 | | GREENHAVEN |
| 4600 | GARLAND | 2519 | | GLENFIELD | 234 | | GREENHAVEN |
| 4818 | GARLAND | 2524 | | GLENFIELD | 1611 | | GREENLAWN |
| 4822 | GARLAND | 2711 | | GLENFIELD | 1615 | | GREENLAWN |
| 5409 | GARLAND | 2719 | | GLENFIELD | 1619 | | GREENLAWN |
| 4516 | GARRISON | 9 | | GLIDDEN | 2218 | | GREER |
| 4520 | GARRISON | 19 | | GLIDDEN | 2325 | | GREER |
| 4601 | GARRISON | 20 | | GLIDDEN | 3126 | | GREGG |
| 4609 | GARRISON | 1331 | | GLIDDEN | 3128 | | GREGG |
| 4618 | GARRISON | 1338 | | GLIDDEN | 3141 | | GREGG |
| 4710 | GARRISON | 2919 | | GLOYD | 620 | | GRIFFITH |
| 4711 | GARRISON | 2945 | | GLOYD | 1626 | | GRINNELL |
| 4712 | GARRISON | 2310 | | GOOCH | 1630 | | GRINNELL |
| 4713 | GARRISON | 2315 | | GOOCH | 10404 | | GROVE OAKS |
| 1529 | GARZA | 2333 | | GOOCH | 2811 | | GUYMON |
| 3325 | HALLETT | 1644 | S | HASKELL | 3426 | | HIGHLAND WOODS |
| | | | | | | | |

| | | | | ~ | ~ | | 0.000 | | |
|--------------|---|-----------------------------|------|-------|---------|----------------------|------------------------------|----------|----------------|
| 3333 | | HALLETT | 321 | | S | HASKELL | 3430 | | HIGHLAND WOODS |
| 3507 | | HALLETT | 231 | | S | HASLETT | 3436 | | HIGHLAND WOODS |
| 3515 | | HALLETT | 271 | | | HASTINGS | 3440 | | HIGHLAND WOODS |
| 3306 | | HAMILTON | 163 | | | HATCHER | 3444 | | HIGHLAND WOODS |
| 3706 | | HAMILTON | 170 | | | HATCHER | 3504 | | HIGHLAND WOODS |
| 3726 | | HAMILTON | 260 | | | HATCHER | 3505 | | HIGHLAND WOODS |
| 3815 | | HAMILTON | 281 | | | HATCHER | 3510 | | HIGHLAND WOODS |
| 3909 | | HAMILTON | 311 | | | HATCHER | 3511 | | HIGHLAND WOODS |
| 3925 | | HAMILTON | 380 | | | HATCHER | 3516 | | HIGHLAND WOODS |
| 4105 | | HAMILTON | 381 | 4 | | HATCHER | 3517 | | HIGHLAND WOODS |
| 4414 | | HAMILTON | 53 | 3 | | HATTON | 3521 | | HIGHLAND WOODS |
| 4510 | | HAMILTON | 53 | | | HATTON | 3525 | | HIGHLAND WOODS |
| 1858 | | HAMLET | . 77 | 2 | | HAVENWOOD | 3526 | | HIGHLAND WOODS |
| 3303 | | HAMPTON | 92 | 9 | | HAVENWOOD | 3529 | | HIGHLAND WOODS |
| 3601 | | HANCOCK | 441 | 2 | | HAVERTY | 3533 | | HIGHLAND WOODS |
| 3617 | S | HANCOCK | 72 | 8 | | HAYMARKET | 3536 | | HIGHLAND WOODS |
| 3906 | | HANCOCK | 101 | 9 | | HAYMARKET | 3537 | | HIGHLAND WOODS |
| 3910 | | HANCOCK | 101 | 9 | | HAYMARKET | 940 | | HILLBURN |
| 3926 | | HANCOCK | 202 | 1 | | HAYMARKET | 1227 | | HILLBURN |
| 2301 | | HARDING | 204 | 5 | | HAYMARKET | 1231 | | HILLBURN |
| 1522 | | HARLANDALE | 207 | 1 | | HAYMARKET | 9999 | | HILLBURN |
| 1735 | | HARLANDALE | 210 | | | HAYMARKET | 227 | | HILLVALE |
| 2314 | | HARLANDALE | 216 | | | HAYMARKET | 917 | Е | HOBSON |
| 2318 | | HARLANDALE | 761 | | | HAZEL | 1010 | | HOBSON |
| 2431 | | HARLANDALE | 200 | | | HEARNE | 1115 | Е | HOBSON |
| 2923 | | HARLANDALE | 271 | | | HECTOR | 1144 | Е | HOBSON |
| 3135 | | HARLANDALE | 272 | | | HECTOR | 5019 | | HOHEN |
| 3105 | | HARMON | 443 | | | HEDGDON | 5023 | | HOHEN |
| 3108 | | HARMON | 451 | | | HEDGDON | 841 | | HOLCOMB |
| 3130 | | HARMON | 53 | | | HELENA | 846 | | HOLCOMB |
| 1538 | | HARRIS | 60 | | | HELENA | 851 | | HOLCOMB |
| 1550 | | HARRIS | 61 | | | HELENA | 930 | | HOLCOMB |
| 1579 | | HARRIS | 61 | | | HELENA | 942 | | HOLCOMB |
| 2605 | | HARRISON | 73 | | | HELENA | 950 | | HOLCOMB |
| 2609 | | HARRISON | 73 | | | HELENA | 1032 | Е | HOLCOMB |
| | | HARRISON | 74 | | | HELENA | 1224 | <u> </u> | HOLCOMB |
| 2611 2819 | | HARSTON | 40 | | | HENDERSON | 1224 | | HOLCOMB |
| | | | 131 | | S | HENDRICKS | 7459 | | HOLLY HILL |
| 2823 | | HARSTON | 131 | | 3 | HENDRICKS | 2703 | | HOLMES |
| 401 | | HART | | | | | 2703 | | |
| 407 | | HART | 140 | | | HENDRICKS | | | HOLMES |
| 409 | | HART | 141 | | | HENDRICKS | 2820 | | HOLMES |
| 411 | | HART | 163 | | | HERALD | 2824 | | HOLMES |
| 444 | | HART | 163 | | | HERALD | 2913 | | HOLMES |
| 457 | | HART | 163 | | | HERALD | 3012 | | HOLMES |
| 608 | | HARTSDALE | 572 | | | HIAWATHA | 3105 | | HOLMES |
| 9800 | | HARWELL | 573 | | | HIAWATHA | 3522 | | HOLMES |
| 3308 | | HARWOOD | 52 | | | HIGH | 3720 | | HOLMES |
| 3409 | S | HARWOOD | 71 | | | HIGHFALL | 3734 | | HOLMES |
| 3513 | S | HARWOOD | 196 | 0 | | HIGHLAND HIGHLAND | 3821 | | HOLMES |
| 3521 | S | HARWOOD | 342 | 0 | | WOODS HIGHLAND | 3826 | | HOLMES |
| 4926 | S | HARWOOD | 342 | | | WOODS | 3830 | | HOLMES |
| 3833 | | HOLMES | 193 | 0 | | HUNTINGDON | 2430 | | JEFF |
| | | to a construction and and a | | - 247 | 05.0 29 | an e e e e e servero | 18 2 85 62 2 (204) - 5 262 5 | 10.0 | 2.2. 2.6. 2 |

| 1722 | HOMELAND | 2002 | | HUNTINGDON | 3347 | | JEFFERSON |
|------|---------------|-------|---|------------|------|---|----------------|
| 3642 | HOMELAND | 1401 | | HUTCHINS | 1601 | W | JEFFRIES |
| 3642 | HOMELAND | 1403 | | HUTCHINS | 2414 | | JEFFRIES |
| 3730 | HOMELAND | 1403 | | HUTCHINS | 2501 | | JEFFRIES |
| 9429 | HOMEPLACE | 1404 | | HUTCHINS | 2505 | | JEFFRIES |
| 35 | HONEYSUCKLE | 1503 | | HUTCHINS | 2517 | | JEFFRIES |
| 8317 | HONEYSUCKLE | 1810 | | IDAHO | 2629 | | JEFFRIES |
| 8321 | HONEYSUCKLE | 1918 | | IDAHO | 2741 | | JENNINGS |
| 8327 | HONEYSUCKLE | 2018 | | IDAHO | 2747 | | JENNINGS |
| 8331 | HONEYSUCKLE | 2222 | | IDAHO | 2753 | | JENNINGS |
| 8521 | HONEYSUCKLE | 2223 | | IDAHO | 2759 | | JENNINGS |
| 8607 | HONEYSUCKLE | 2323 | | IDAHO | 3117 | | JESSIE BELL |
| 8611 | HONEYSUCKLE | 2630 | | IDAHO | 2406 | | JEWELL |
| 2222 | HOOPER | 3110 | | IDAHO | 2402 | | JIM |
| 2435 | HOOPER | 4023 | | IDAHO | 137 | Ν | JIM MILLER |
| 2615 | HOOPER | 4228 | | IDAHO | 307 | S | JIM MILLER |
| 2618 | HOOPER | 4407 | | IDAHO | 1021 | | JIM MILLER |
| 2629 | HOOPER | 1121 | Е | ILLINOIS | 4708 | Ν | JIM MILLER |
| 18 | HORIZON HILLS | 2716 | | ILLINOIS | 8107 | Ν | JOHN |
| 19 | HORIZON HILLS | 2720 | Е | ILLINOIS | 8111 | | JOHN |
| 2 | HORTENSE | 2100 | Е | INADALE | 8115 | | JOHN |
| 1334 | HORTENSE | 3105 | | INDIANOLA | 8116 | | JOHN |
| 1342 | HORTENSE | 1927 | | INGERSOLL | 5739 | | JOHNSON |
| 1506 | HORTENSE | 1934 | | INGERSOLL | 5921 | | JOHNSON |
| 1510 | HORTENSE | 1935 | | INGERSOLL | 9999 | | JOHNSON |
| 1511 | HORTENSE | 1938 | | INGERSOLL | 604 | | JONELLE |
| | HOUSTON | | | | | | |
| 5406 | SCHOOL | 1939 | | INGERSOLL | 627 | | JONELLE |
| 1422 | HUDSPETH | 2434 | | INGERSOLL | 632 | | JONELLE |
| 1611 | HUDSPETH | 3402 | | INGERSOLL | 648 | | JONELLE |
| 1714 | HUDSPETH | 3615 | | INGERSOLL | 660 | | JONELLE |
| 2135 | HUDSPETH | 3722 | | INGERSOLL | 711 | | JONELLE |
| 2159 | HUDSPETH | 4026 | | INGERSOLL | 715 | | JONELLE |
| 2706 | HUDSPETH | 1503 | | IOWA | 746 | | JONELLE |
| 2708 | HUDSPETH | 111 | | IRA | 4731 | | JONES |
| 2710 | HUDSPETH | 118 | Ν | IRA | 2224 | | JORDAN |
| 2733 | HUDSPETH | 10899 | Ν | IRIS | 2234 | | JORDAN |
| 2735 | HUDSPETH | 2507 | | IROQUOIS | 2235 | | JORDAN |
| 2820 | HUDSPETH | 3520 | | IROQUOIS | 2019 | | JORDAN VALLEY |
| 4702 | HUEY | 2015 | | IVANHOE | 2104 | | JORDAN VALLEY |
| 4712 | HUEY | 4010 | | IVANHOE | 429 | | JOSEPHINE |
| 4718 | HUEY | 4022 | | IVANHOE | 503 | | JOSEPHINE |
| 4806 | HUEY | 5156 | | IVY | 519 | | JOSEPHINE |
| 4807 | HUEY | 944 | | JADEWOOD | 3610 | | JULIUS SCHEPPS |
| 7740 | HULL | 3526 | | JAMAICA | 3614 | | JULIUS SCHEPPS |
| 7904 | HULL | 4018 | | JAMAICA | 315 | | JUSTIN |
| 7935 | HULL | 4202 | | JAMAICA | 2418 | Ν | KAHN |
| 7944 | HULL | 4352 | | JAMAICA | 2115 | | KATHLEEN |
| 7958 | HULL | 4518 | | JAMAICA | 2125 | | KATHLEEN |
| 8024 | HUME | 4606 | | JAMAICA | 2141 | | KATHLEEN |
| 3746 | HUMPHREY | 6616 | | JEANE | 2407 | | KATHLEEN |
| 4404 | HUMPHREY | 2430 | | JEFF | 2655 | | KATHLEEN |
| 2736 | KAVASAR | 3511 | | KEYRIDGE | 4720 | | KOLLOCH |
| | | | | | | | |

| 4222 | | 546 | E | LAURELAND | 2412 | 39 X | LENWAY |
|------|--------------|-------|---|-------------|-------|---------|------------|
| 3422 | KEYRIDGE | 4609 | | KOLLOCH | 4210 | | LANDRUM |
| 3418 | KEYRIDGE | 4308 | | KOLLOCH | 4206 | | LANDRUM |
| 700 | KESSLER LAKE | 3907 | | KOLLOCH | 4202 | | LANDRUM |
| 700 | KESSLER LAKE | 3742 | | KOLLOCH | 227 | | LANDIS |
| 3723 | KENILWORTH | 3733 | | KOLLOCH | 218 | | LANDIS |
| 3509 | KENILWORTH | 2438 | | KNIGHT | 215 | | LANDIS |
| 2811 | KENESAW | 12611 | | KLEBERG | 208 | | LANDIS |
| 6511 | KEMROCK | 12239 | | KLEBERG | 202 | | LANDIS |
| 6505 | KEMROCK | 11800 | | KLEBERG | 13122 | S | LAND |
| 6454 | KEMROCK | 12 | | KIWANIS | 7422 | S | LANCASTER |
| 6434 | KEMROCK | 5806 | | KITTY | 6620 | S | LANCASTER |
| 6427 | KEMROCK | 9030 | | KISSELL | 6326 | S | LANCASTER |
| 6419 | KEMROCK | 8112 | | KISKA | 6322 | S | LANCASTER |
| 6411 | KEMROCK | 8111 | | KISKA | 6318 | Ν | LANCASTER |
| 6311 | KEMROCK | 2627 | | KIRVEN | 4226 | | LANCASTER |
| 6222 | KEMROCK | 1800 | | KIRNWOOD | 619 | S | LANCASTER |
| 6216 | KEMROCK | 1317 | | KIRNWOOD | 2434 | person. | LANARK |
| 6131 | KEMROCK | 2503 | | KIRKLEY | 22 | | LANARK |
| 6125 | KEMROCK | 2522 | | KINGSTON | 2724 | S | LAMAR |
| 6121 | KEMROCK | 1815 | | KINGSLEY | 2118 | | LAKEVIEW |
| 6109 | KEMROCK | 1511 | | KINGSLEY | 9501 | | LAKE JUNE |
| 6107 | KEMROCK | 1507 | | KINGSLEY | 7420 | | LAKE JUNE |
| 6043 | KEMROCK | 3617 | | KINGSFORD | 421 | | LAKE CLIFF |
| 6039 | KEMROCK | 8353 | | KINGSFIELD | 8322 | | LAKE ANNA |
| 6030 | KEMROCK | 8345 | | KINGSFIELD | 2906 | | LAGOW |
| 6015 | KEMROCK | 8325 | | KINGSFIELD | 2902 | | LAGOW |
| 11 | KEMROCK | 2200 | | KINGS | 2820 | | LAGOW |
| 1 | KEMROCK | 1038 | | KINGS | 2720 | | LAGOW |
| 2466 | KEMP | 2810 | | KINGBRIDGE | 3411 | | LADD |
| 2462 | KEMP | 2606 | | KIMSEY | 4122 | | LADALE |
| 2457 | KEMP | 3819 | | KIMBALLDALE | 6816 | | LACY |
| 2419 | KEMP | 1545 | | KILLOUGH | 6810 | | LACY |
| 2732 | KELLER | 1505 | | KILLOUGH | 3304 | | KYSER |
| 5300 | KEENLAND | 1427 | | KILLOUGH | 3819 | | KYNARD |
| 2732 | KEELER | 1339 | | KILLOUGH | 3420 | Ν | KRISTEN |
| 2728 | KEELER | 1329 | | KILLOUGH | 322 | Ν | KRAMER |
| 9999 | KAVASAR | 1231 | | KILLOUGH | 302 | | KRAMER |
| 2963 | KAVASAR | 4943 | | KILDARE | 2024 | | KRAFT |
| 2962 | KAVASAR | 4926 | | KILDARE | 2012 | | KRAFT |
| 2952 | KAVASAR | 4914 | | KILDARE | 2006 | | KRAFT |
| 2942 | KAVASAR | 4833 | | KILDARE | 1928 | | KRAFT |
| 2939 | KAVASAR | 2846 | | KILBURN | 2740 | | KOOL |
| 2936 | KAVASAR | 2615 | | KILBURN | 2726 | | KOOL |
| 2935 | KAVASAR | 2606 | | KILBURN | 2719 | | KOOL |
| 2919 | KAVASAR | 2503 | Е | KILBURN | 2717 | | KOOL |
| 2918 | KAVASAR | 2720 | Е | KIEST | 2708 | | KOOL |
| 2906 | KAVASAR | 1805 | Е | KIEST | 2635 | | KOOL |
| 2831 | KAVASAR | 1713 | Е | KIEST | 2626 | | KOOL |
| 2818 | KAVASAR | 1700 | Е | KIEST | 2622 | | KOOL |
| 2814 | KAVASAR | 1409 | Е | KIEST | 2611 | | KOOL |
| 2807 | KAVASAR | 3515 | | KEYRIDGE | 4726 | | KOLLOCH |
| | | | | | | | |

| 4224 | LANDRUM | 2422 | | LAWRENCE | 2601 | | LENWAY |
|--------------|--|-------|----------|----------------|------|-----|------------------------|
| 4227 | LANDRUM | 2601 | | LAWRENCE | 1922 | | LEROY |
| 4233 | LANDRUM | 2710 | | LAWRENCE | 2042 | | LEROY |
| 4300 | LANDRUM | 336 | | LAWSON | 2904 | | LEWISTON |
| 4304 | LANDRUM | 3818 | | LE FORGE | 1619 | | LIFE |
| 4402 | LANDRUM | 3902 | | LE FORGE | 2023 | | LIFE |
| 9212 | LANEYVALE | 1905 | | LEACREST | 1816 | | LINCOLN |
| 9219 | LANEYVALE | 2132 | | LEACREST | 7436 | | LINDA |
| 9426 | LANEYVALE | 6315 | | LEANA | 7507 | | LINDA |
| 2507 | LANGDON | 6413 | | LEANA | 5035 | | LINDER |
| 8502 | LAPANTO | 1819 | | LEATH | 4702 | | LINDSLEY |
| 2202 | LAPSLEY | 2035 | | LEATH | 5319 | | LINDSLEY |
| 3123 | LAPSLEY | 2711 | | LEBROCK | 2816 | | LINFIELD |
| 3203 | LAPSLEY | 2718 | | LEBROCK | 3023 | | LINFIELD |
| 3203 | LAPSLEY | 2710 | | LEBROCK | 3514 | | LINFIELD |
| 3211 | LAPSLEY | 2720 | | LEBROCK | 3518 | | LINFIELD |
| 3215 | LAPSLEY | 2724 | | LEBROCK | 4816 | | LINFIELD |
| 3219 | LAPSLEY | 2728 | | LEBROCK | 4532 | | LIVE OAK |
| 3302 | LAPSLEY | 2720 | | LEBROCK | 2631 | | LOBDELL |
| 3306 | LAPSLEY | 2736 | | LEBROCK | 2638 | | LOBDELL |
| 3310 | LAPSLEY | 2730 | | LEBROCK | 3300 | | LOCKETT |
| 3314 | LAPSLEY | 2745 | | LEBROCK | 3523 | | LOCKETT |
| 3315 | LAPSLEY | 2749 | | LEBROCK | 3527 | | LOCKETT |
| 3315 | LAPSLEY | 2807 | | LEBROCK | 6806 | | LOCKHEED |
| | LAPSLEY | 2807 | | LEBROCK | 2266 | | LOLITA |
| 3319 3322 | LAPSLEY | 2813 | | LEBROCK | 2740 | | LOLITA |
| | | 2823 | | LEBROCK | 2914 | | LOLITA |
| 3323 | LAPSLEY LAPSLEY | 2826 | | LEBROCK | 2914 | | LOLITA |
| 3326 | | 2820 | | LEBROCK | 850 | | LONG ACRE |
| 3327 | LAPSLEY LAPSLEY | 2838 | | LEBROCK | 319 | | LONGRIDGE |
| 3330 3331 | LAPSLEY | 2843 | | LEBROCK | 1220 | | LONSDALE |
| 3334 | LAPSLEY | 2854 | | LEBROCK | 1233 | | LONSDALE |
| 3335 | LAPSLEY | 2855 | | LEBROCK | 1200 | | LOOP 12 |
| 3338 | LAPSLEY | 1048 | | LEDBETTER | 13 | | LOOP 12 |
| 3339 | LAPSLEY | 1040 | Е | LEDBETTER | 13 | | LOOP 12 |
| 3342 | LAPSLEY | 2003 | E | LEDBETTER | 15 | | LOOP 12 |
| 3342 3345 | LAPSLEY | 2003 | E | LEDBETTER | 7455 | | LOOP 12 |
| 3345 3346 | LAPSLEY | 2346 | E | LEDBETTER | 1617 | S | LORIS |
| 3349 | LAPSLEY | 2615 | E | LEDBETTER | 1300 | 0 | LOTUS |
| 3350 | LAPSLEY | 3307 | E | LEDBETTER | 1302 | | LOTUS |
| 3354 | LAPSLEY | 3311 | E | LEDBETTER | 1302 | | LOTUS |
| 3356 | LAPSLEY | 3427 | E | LEDBETTER | 1313 | | LOTUS |
| 3350 4727 | LARUE | 3540 | E | LEDBETTER | 2214 | | LOTUS |
| 910 | LASALLE | 5538 | S | LEEWOOD | 2226 | | LOTUS |
| 3015 | LATIMER | 4417 | 0 | LELAND | 210 | Е | LOUISIANA |
| 3414 | LATIMER | 3823 | | LEMAY | 210 | E | LOUISIANA |
| 3504 | LATIMER | 3903 | | LEMAY | 300 | W | LOUISIANA |
| 3521 | LATIMER | 3915 | | LEMAY | 319 | w | LOUISIANA |
| 3730 | LATIMER | 13328 | | LENOSA | 1423 | E | LOUISIANA |
| 3922 | LATIMER | 1708 | | LENWAY | 1420 | - | LOUISIANA |
| 3922 10 | LAURELAND | 1708 | | LENWAY | 7012 | W | LOVETT |
| 10 | LAUNELAND | 1710 | | | 7012 | • • | |
| 3716 | LOVINGOOD | 2730 | | MARBURG | 507 | | MARLBOROUGH |
| 0110 | 201110000 | 2100 | | | 001 | | |
| and to a | a service result of the service state of the | | where is | 34 0 100 (CDF) | | | Sec. As in the sec. of |

| 0040 | | | 0704 | | 000 | ~ | |
|------|----|------------|------|-----------|------|--------|--------------------|
| 3810 | | LOVINGOOD | 2731 | MARBURG | 902 | S S | MARLBOROUGH |
| 2302 | | LOWERY | 2735 | MARBURG | 5001 | 3 | MARNE |
| 2308 | | LOWERY | 2738 | MARBURG | 5007 | | MARNE |
| 2331 | | LOWERY | 2739 | MARBURG | 5026 | | MARNE |
| 2406 | | LOWERY | 3001 | MARBURG | 5039 | - | MARNE |
| 2605 | | LOWERY | 3010 | MARBURG | 825 | S | MARSALIS |
| 6623 | | LUCY | 4538 | MARCELL | 1331 | | MARSALIS |
| 6627 | | LUCY | 3301 | MARCOLE | 1342 | S | MARSALIS |
| 4504 | | LUZON | 3307 | MARCOLE | 1703 | S | MARSALIS |
| 4531 | | LUZON | 3311 | MARCOLE | 1903 | S | MARSALIS |
| 4623 | | LUZON | 3312 | MARCOLE | 2002 | S | MARSALIS |
| 4640 | | LUZON | 3315 | MARCOLE | 2415 | S | MARSALIS |
| 4644 | | LUZON | 3316 | MARCOLE | 2818 | S | MARSALIS |
| 4647 | | LUZON | 3319 | MARCOLE | 2823 | S | MARSALIS |
| 1410 | | LYNN HAVEN | 3320 | MARCOLE | 2830 | S | MARSALIS |
| 2426 | | LYOLA | 3323 | MARCOLE | 2911 | S | MARSALIS |
| 2433 | | LYOLA | 3324 | MARCOLE | 2915 | S | MARSALIS |
| 2441 | | LYOLA | 3327 | MARCOLE | 2923 | S | MARSALIS |
| 2716 | | LYOLA | 3328 | MARCOLE | 2935 | S | MARSALIS |
| 2726 | | LYOLA | 3331 | MARCOLE | 3107 | S | MARSALIS |
| 2804 | | LYOLA | 3332 | MARCOLE | 4915 | S | MARSALIS |
| 2808 | | LYOLA | 3335 | MARCOLE | 3709 | • | MARSHALL |
| 2814 | | LYOLA | 3342 | MARCOLE | 4002 | | MARSHALL |
| 2821 | | LYOLA | 2802 | MARDER | 4103 | | MARSHALL |
| 2838 | | LYOLA | 1212 | MARFA | 4220 | | MARSHALL |
| 2845 | | LYOLA | 1236 | MARFA | 4315 | | MARSHALL |
| 2045 | | | 1250 | | 4010 | | MARTIN LUTHER KING |
| 2849 | | LYOLA | 1242 | MARFA | 2633 | | JR |
| 2853 | | LYOLA | 1415 | MARFA | 5700 | | MARTINEZ |
| 2854 | | LYOLA | 1502 | MARFA | 515 | | MARTINIQUE |
| 2141 | | MACK | 1514 | MARFA | 811 | | MARTINIQUE |
| 2249 | | MACON | 1527 | MARFA | 3402 | | MARVIN D LOVE |
| 2338 | | MACON | 18 | MARGEWOOD | 7446 | | MARY DAN |
| 2622 | | MACON | 20 | MARGEWOOD | 1704 | | MARY ELLEN |
| 2633 | | MACON | 5714 | MARGEWOOD | 1726 | | MARYLAND |
| 2731 | | MACON | 2900 | MARIDEEN | 2418 | | MARYLAND |
| 8233 | | MADDOX | 2934 | MARIDEEN | 2419 | | MARYLAND |
| 2139 | | MAIL | 2938 | MARIDEEN | 2635 | | MARYLAND |
| 2143 | | MAIL | 8619 | MARIGOLD | 2915 | | MARYLAND |
| 245 | | MAIN | 8701 | MARIGOLD | 4129 | | MARYLAND |
| 266 | W | MAIN | 9 | MARINE | 200 | | MASTERS |
| 2014 | •• | MAIN | 10 | MARINE | 322 | S | MASTERS |
| 3014 | S | MALLORY | 2431 | MARJORIE | 1608 | N | MATAGORDA |
| 3122 | 0 | MALLORY | 2515 | MARJORIE | 1608 | 14 | MATAGORDA |
| 2703 | | MANILA | 2513 | MARJORIE | 3315 | | MAYBETH |
| | | | 2747 | MARJORIE | 3806 | | MAYBETH |
| 6718 | | | | | 3930 | | |
| 1610 | | MARBURG | 2804 | MARJORIE | | | MAYBETH |
| 2231 | | MARBURG | 3021 | MARJORIE | 1509 | | MAYWOOD |
| 2318 | | MARBURG | 3115 | MARJORIE | 1515 | | MAYWOOD |
| 2539 | | MARBURG | 140 | MARKS | 1413 | | MCBROOM |
| 2618 | | MARBURG | 150 | MARKS | 1414 | | MCBROOM |
| 2727 | | MARBURG | 208 | MARKS | 1721 | | MCBROOM |
| 1729 | | MCBROOM | 9120 | METZ | 2415 | | MOFFATT |
| | | | | | | | |

| 1834 | | MCBROOM | | 211 | | METZ | 2422 | | MOFFATT |
|------|---|--------------|---|-----|----|-----------------|----------------|---|-----------------|
| 1906 | | MCBROOM | | 825 | | MEXICANA | 2431 | | MOFFATT |
| 1939 | | MCBROOM | | 911 | | MEXICANA | 2656 | | MOJAVE |
| 2012 | | MCBROOM | | 934 | | MEXICANA | 2724 | | MOJAVE |
| 2029 | | MCBROOM | 5 | 015 | | MEXICANA | 2839 | | MOJAVE |
| 3402 | | MCBROOM | 2 | 423 | | MEYERS | 2906 | | MOJAVE |
| 3610 | | MCBROOM | 2 | 506 | | MEYERS | 2921 | | MOJAVE |
| 3615 | | MCBROOM | 2 | 515 | | MEYERS | 4542 | | MOLER |
| 3705 | | MCBROOM | 2 | 526 | | MEYERS | 345 | | MONTANA |
| 3734 | | MCBROOM | 2 | 612 | | MEYERS | 1122 | Е | MONTCLAIR |
| 3143 | | MCDERMOTT | 2 | 641 | | MEYERS | 1220 | S | MONTCLAIR |
| 739 | | MCDOWELL | 3 | 314 | | MEYERS | 2021 | S | MONTCLAIR |
| 1509 | | MCKEE | | 630 | | MEYERS | 4311 | | MONTIE |
| 1315 | | MCKENZIE | | 251 | | MICHIGAN | 106 | Ν | MOORE |
| 1325 | | MCKENZIE | | 610 | | MICHIGAN | 110 | S | MOORE |
| 1332 | | MCKENZIE | | 632 | | MICHIGAN | 114 | S | MOORE |
| 1334 | | MCKENZIE | | 735 | | MICHIGAN | 118 | s | MOORE |
| | | MCKENZIE | | 642 | | MICHIGAN | 122 | s | MOORE |
| 1336 | | | | | | MICHIGAN | 338 | N | MOORE |
| 1338 | | MCKENZIE | | 710 | | 55 55 5 5 5 5 5 | | | |
| 1428 | | MCKENZIE | | 926 | | MICHIGAN | 340 | N | MOORE |
| 3018 | | MCNEIL | | 938 | | MICHIGAN | 402 | Ν | MOORE |
| 3333 | | MCNEIL | | 011 | | MICHIGAN | 420 | Ν | MOORE |
| 2800 | | MEADOW | | 051 | | MICHIGAN | 423 | Ν | MOORE |
| 2816 | | MEADOW | | 055 | | MICHIGAN | 424 | Ν | MOORE |
| 3410 | | MEADOW | | 302 | | MICHIGAN | 426 | Ν | MOORE |
| 4618 | | MEADOW | 4 | 715 | | MILITARY | 427 | Ν | MOORE |
| 2742 | | MEADOW DAWN | 4 | 727 | | MILITARY | 428 | Ν | MOORE |
| 428 | | MELBA | 4 | 819 | | MILITARY | 506 | Ν | MOORE |
| 4220 | | MEMORY LANE | 5 | 625 | | MILLAR | 507 | Ν | MOORE |
| 4234 | | MEMORY LANE | | 623 | | MILLARD | 508 | Ν | MOORE |
| 4400 | | MEMORY LANE | | 808 | | MILLARD | 509 | Ν | MOORE |
| 4414 | | MEMORY LANE | | 813 | | MILLARD | 511 | Ν | MOORE |
| 4520 | | MEMORY LANE | | 825 | | MILLARD | 513 | Ν | MOORE |
| 1600 | | MENTOR | | 807 | | MILLBROOK | 515 | Ν | MOORE |
| 1610 | | MENTOR | | 502 | | MINGO | 602 | Ν | MOORE |
| 2405 | | MERLIN | | 510 | | MINGO | 607 | N | MOORE |
| 2406 | | MERLIN | | 531 | | MINGO | 2554 | N | MORGAN |
| 2435 | | MERLIN | | 539 | | MINGO | 2728 | | MORGAN |
| 2400 | | MERRIFIELD | | 547 | | MINGO | 3046 | | MORGAN |
| 5535 | | MESA | | 143 | | MISSOURI | 3115 | | MORGAN |
| | c | | | 718 | Е | MITCHELL | 3210 | | MORGAN |
| 4230 | S | MESA GLEN | | | E. | | 3902 | | MORNING SPRINGS |
| 2237 | | METROPOLITAN | | 728 | | MITCHELL | | | MOROCCO |
| 3514 | | METROPOLITAN | | 106 | | MOFFATT | 1018 | | |
| 3526 | | METROPOLITAN | | 110 | | MOFFATT | 1210 | N | MOROCCO |
| 3803 | | METROPOLITAN | | 111 | | MOFFATT | 1250 | N | MOROCCO |
| 3905 | | METROPOLITAN | | 222 | | MOFFATT | 1420 | Ν | MORRELL |
| 3926 | | METROPOLITAN | | 235 | | MOFFATT | 1735 | | MORRELL |
| 4015 | | METROPOLITAN | | 246 | | MOFFATT | 1802 | | MORRELL |
| 4213 | | METROPOLITAN | | 302 | | MOFFATT | 1516 | | MORRIS |
| 4507 | | METROPOLITAN | 2 | 319 | | MOFFATT | 1912 | | MORRIS |
| 4522 | | METROPOLITAN | 2 | 327 | | MOFFATT | 1925 | | MORRIS |
| 1929 | | MORRIS | 7 | 934 | | NASSAU | 5521 | | NOMAS |
| 2011 | | MORRIS | 8 | 002 | S | NASSAU | 5703 | | NOMAS |
| | | | | | | | a norma ra | | |

| 2017 | | MORRIS | 3343 | S | NAVAJO | 5707 | NOMAS |
|------|---|--------------------|------|---|--------------|------|-------------|
| 2020 | | MORRIS | 3314 | | NAVARO | 5711 | NOMAS |
| 2030 | | MORRIS | 3321 | | NAVARO | 5715 | NOMAS |
| 3500 | | MORRIS | 3503 | | NAVARO | 5719 | NOMAS |
| 3506 | | MORRIS | 5 | | NAVY | 5723 | NOMAS |
| 3510 | | MORRIS | 15 | | NAVY | 4705 | NOME |
| 3542 | | MORRIS | 221 | | NAVY | 4711 | NOME |
| 3602 | | MORRIS | 1909 | | NEAL | 4716 | NOME |
| 3639 | | MORRIS | 111 | | NECHES | 4720 | NOME |
| 3701 | | MORRIS | 654 | | NEELY | 4723 | NOME |
| 3722 | | MORRIS | 631 | w | NEOMI | 4736 | NOME |
| 3741 | | MORRIS | 722 | | NEOMI | 4748 | NOME |
| 1222 | | MOUNTAIN LAKE | 726 | | NEOMI | 4812 | NOME |
| 1405 | | MOUNTAIN LAKE | 9999 | | NEW BEDFORD | 4820 | NOME |
| 1405 | | MOUNTAIN | 3333 | | NEW BEDI OND | 4020 | NOME |
| 1 | | SHORES | 9325 | | NEWHALL | 4832 | NOME |
| | | MOUNTAIN | | | | | |
| 2 | | SHORES | 9407 | | NEWHALL | 4836 | NOME |
| 3 | | MOUNTAIN SHORES | 3115 | | NICHOLSON | 4843 | NOME |
| 3 | | MOUNTAIN | 3115 | | NICHOLSON | 4043 | NOME |
| 4 | | SHORES | 5 | | NO NAME | 4851 | NOME |
| | | MOUNTAIN | | | | | |
| 5 | | SHORES | 8 | | NO NAME | 4123 | NORCO |
| 10 | | MOUNTAIN | 202 | | | 1001 | NODTU |
| 16 | | SHORES | 363 | | | 1201 | NORTH |
| 3616 | | MT EVEREST | 999 | | | 1207 | NORTH |
| 3726 | | MT RANIER | 1219 | | | 1215 | NORTH |
| 3623 | | MT ROYAL | 3515 | | NO NAME | 1310 | NORTH |
| 804 | | MUNCIE | 5839 | | NO NAME | 239 | NORTH SHORE |
| 908 | | MUNCIE | 6036 | | NO NAME | 851 | OAK FOREST |
| 910 | | MUNCIE | 6500 | | NO NAME | 714 | OAK PARK |
| 913 | | MUNCIE | 6524 | | NO NAME | 2328 | OAK PLAZA |
| 1812 | | MUNCIE | 6532 | | NO NAME | 2404 | OAK PLAZA |
| 1911 | | MUNCIE | 6534 | | NO NAME | 2419 | OAK PLAZA |
| 1927 | | MUNCIE | 9011 | | NO NAME | 2364 | OAKDALE |
| 5800 | | MUNICIPAL | 1224 | | NOAH | 2370 | OAKDALE |
| 6306 | | MUNICIPAL | 1100 | | NOKOMIS | 2428 | OAKDALE |
| 119 | | MURDEAUX | 1131 | | NOLTE | 2510 | OAKDALE |
| 547 | | MURDOCK | 1415 | | NOMAS | 2514 | OAKDALE |
| 605 | | MURDOCK | 1525 | | NOMAS | 2519 | OAKDALE |
| 609 | | MURDOCK | 1735 | | NOMAS | 2521 | OAKDALE |
| 720 | | MURDOCK | 1842 | | NOMAS | 2542 | OAKDALE |
| 824 | | MURDOCK | 1846 | | NOMAS | 2543 | OAKDALE |
| 1624 | Ν | MURDOCK | 1955 | | NOMAS | 2547 | OAKDALE |
| 3511 | | MYRTLE | 1966 | | NOMAS | 1306 | OAKLEY |
| 6310 | | MYRTLE | 3316 | | NOMAS | 1308 | OAKLEY |
| 6318 | | MYRTLE | 3320 | | NOMAS | 1406 | OAKLEY |
| 123 | | NACHITA | 3326 | | NOMAS | 1506 | OAKLEY |
| 2810 | | NAMUR | 3407 | | NOMAS | 9999 | OAKWOOD |
| 2825 | S | NAMUR | 3431 | | NOMAS | 4 | ODESSA |
| 3145 | 5 | NANDINA | 3529 | | NOMAS | 3421 | ODESSA |
| 3244 | | NANDINA | 3615 | | NOMAS | 4103 | ODESSA |
| | | NANTUCKET | 0010 | | | | a a = 6 7.1 |
| 9999 | | VILLAGE | 3630 | | NOMAS | 8621 | ODOM |
| | | | | | | | |

| | | NANTUCKET | | | | | |
|-------|----|----------------------|------|----------------|------|-----|--------------|
| 10311 | | NANTUCKET VILLAGE | 3720 | NOMAS | 114 | | OHIO |
| 2506 | | NAOMA | 5518 | NOMAS | 119 | W | OHIO |
| 318 | Е | OHIO | 721 | PARKVIEW | 3606 | ••• | PENELOPE |
| 1238 | w | OHIO | 509 | PARKWOOD | 3702 | | PENELOPE |
| 1230 | E | оню | 516 | PARKWOOD | 3704 | | PENELOPE |
| 1567 | E | оню | 605 | PARKWOOD | 3707 | | PENELOPE |
| 219 | W | OKLAUNION | 611 | PARKWOOD | 3719 | | PENELOPE |
| 3708 | vv | OPAL | 617 | PARKWOOD | 3819 | | PENELOPE |
| | | | 623 | PARKWOOD | 3922 | | PENELOPE |
| 3923 | | OPAL | 629 | PARKWOOD | 1313 | | PENNSYLVANIA |
| 4234 | | OPAL | 740 | PARKWOOD | 1313 | | PENNSYLVANIA |
| 829 | | OSLO | | | | | PENNSYLVANIA |
| 1427 | - | OVERTON | 1211 | PARLAY | 1415 | | |
| 1607 | E | OVERTON | 1212 | PARLAY | 2414 | | PENNSYLVANIA |
| 1623 | E | OVERTON | 1215 | PARLAY | 2504 | | PENNSYLVANIA |
| 1651 | E | OVERTON | 1216 | PARLAY | 2525 | | PENNSYLVANIA |
| 2307 | Е | OVERTON | 1219 | PARLAY | 2710 | | PENNSYLVANIA |
| 2730 | Е | OVERTON | 1222 | PARLAY | 2722 | | PENNSYLVANIA |
| 2803 | Е | OVERTON | 1223 | PARLAY | 2812 | | PENNSYLVANIA |
| 1446 | | OWEGA | 2724 | PARNELL | 2822 | | PENNSYLVANIA |
| 4818 | | OWENWOOD | 2732 | PARNELL | 2834 | | PENNSYLVANIA |
| 4838 | | OWENWOOD | 2901 | PARNELL | 2908 | | PENNSYLVANIA |
| 1179 | | OXBOW | 2708 | PARSONS | 3105 | | PENNSYLVANIA |
| 1183 | | OXBOW | 2712 | PARSONS | 3110 | | PENNSYLVANIA |
| 4907 | | PACIFIC | 3343 | PARVIA | 3117 | | PENNSYLVANIA |
| 704 | | PACKARD | 5168 | PATONIA | 3423 | | PEORIA |
| 705 | | PACKARD | 1319 | PEABODY | 3717 | | PEORIA |
| 713 | | PACKARD | 1812 | PEABODY | 3738 | | PEORIA |
| 717 | | PACKARD | 2311 | PEABODY | 3838 | | PEORIA |
| 721 | | PACKARD | 2408 | PEABODY | 3842 | | PEORIA |
| 1011 | S | PACKARD | 2413 | PEABODY | 2 | | PERSIMMON |
| 417 | | PAGE | 2509 | PEABODY | 2906 | | PERSIMMON |
| 4022 | W | PALACIOS | 2524 | PEABODY | 2918 | | PERSIMMON |
| 2322 | | PALL MALL | 2525 | PEABODY | 2937 | | PERSIMMON |
| 2620 | | PALL MALL | 2529 | PEABODY | 3038 | | PERSIMMON |
| 2660 | | PALL MALL | 2610 | PEABODY | 3045 | | PERSIMMON |
| 2715 | | PALL MALL | 2612 | PEABODY | 3049 | | PERSIMMON |
| 2750 | | PALL MALL | 1712 | PEAR | 3053 | | PERSIMMON |
| 2808 | | PALL MALL | 2819 | PEARY | 3129 | | PERSIMMON |
| 2814 | | PALL MALL | 2823 | PEARY | 3156 | | PERSIMMON |
| 2815 | | PALL MALL | 2859 | PEARY | 3203 | | PERSIMMON |
| 2820 | | PALL MALL | 2875 | PEARY | 4520 | | PHILIP |
| 2824 | | PALL MALL | 999 | PEBBLE VALLEY | 4524 | | PHILIP |
| 557 | | PALMETTO | 401 | PECAN | 1600 | | PINE |
| 3155 | | PALO ALTO | 402 | PECAN | 1725 | | PINE |
| 9302 | | PARAMOUNT | 407 | PECAN | 2506 | | PINE |
| 9502 | | PARAMOUNT | 408 | PECAN | 3622 | | PINE |
| 1805 | | PARK ROW | 413 | PECAN | 3639 | | PINE |
| 1805 | | PARK ROW | 416 | PECAN | 3642 | | PINE |
| 2532 | | PARK ROW | 423 | PECAN | 3714 | | PINE |
| 2532 | | PARK ROW | 431 | PECAN | 4002 | | PINE |
| 6903 | | PARKDALE | 606 | PEMBERTON HILL | 2002 | | PLAINCREEK |
| | | PARKDALE | 648 | PEMBERTON HILL | 2002 | | PLAINCREEK |
| 6927 | | | 040 | | 2010 | | |

| 6938 | | PARKDALE | 1031 | PEMBERTON HILL | 2016 | PLAINCREEK |
|------------------------|-------|---------------------|--------|----------------|------|------------------|
| 5008 | | PARKLAND | 3533 | PENELOPE | 8334 | PLAINVIEW |
| 8344 | | PLAINVIEW | 800 | PONTIAC | 5637 | PUEBLO |
| 8351 | | PLAINVIEW | 801 | PONTIAC | 5638 | PUEBLO |
| 8401 | | PLAINVIEW | 903 | PONTIAC | 5641 | PUEBLO |
| 8430 | | PLAINVIEW | 1023 | PONTIAC | 5642 | PUEBLO |
| 604 | | PLEASANT | 1624 | POPLAR | 5645 | PUEBLO |
| 1038 | | PLEASANT | 1715 | POPLAR | 5646 | PUEBLO |
| 1813 | | PLEASANT | 2207 | POPLAR | 5649 | PUEBLO |
| 2267 | | PLEASANT | 2307 | POPLAR | 5650 | PUEBLO |
| 2271 | | PLEASANT | 2206 | PORTERFIELD | 5654 | PUEBLO |
| 2851 | | PLEASANT | 2210 | PORTERFIELD | 5658 | PUEBLO |
| 3105 | | PLEASANT | 2213 | PORTERFIELD | 5702 | PUEBLO |
| | | PLEASANT | | | | |
| 134 | | MEADOWS | 2214 | PORTERFIELD | 5703 | PUEBLO |
| 204 | | PLEASANT MEADOWS | 2218 | PORTERFIELD | 5706 | PUEBLO |
| 20 4 612 | | PLEASANT VISTA | 2218 | PORTERFIELD | 5707 | PUEBLO |
| | | PLEASANT VISTA | 800 | PRAIRIE CREEK | 5802 | PUEBLO |
| 613 | | PLEASANT | 800 | FRAIRIE GREEK | 5002 | FUEBLU |
| 619 | | WOODS | 1 | PRAIRIE FLOWER | 5805 | PUEBLO |
| | | PLEASANT | | | | |
| 627 | | WOODS | 900009 | PRATER | 5806 | PUEBLO |
| 1420 | Ν | PLUM | 1432 | PRESIDIO | 5809 | PUEBLO |
| 5734 | Ν | PLUM DALE | 1613 | PRESIDIO | 5810 | PUEBLO |
| 5739 | | PLUM DALE | 2727 | PROSPERITY | 5813 | PUEBLO |
| 5744 | | PLUM DALE | 2753 | PROSPERITY | 5814 | PUEBLO |
| 5800 | | PLUM DALE | 2761 | PROSPERITY | 5817 | PUEBLO |
| 5801 | | PLUM DALE | 2763 | PROSPERITY | 5818 | PUEBLO |
| 5818 | | PLUM DALE | 2769 | PROSPERITY | 5821 | PUEBLO |
| 5906 | | PLUM DALE | 2781 | PROSPERITY | 5822 | PUEBLO |
| 5908 | | PLUM DALE | 2801 | PROSPERITY | 5825 | PUEBLO |
| 6018 | | PLUM DALE | 2910 | PROSPERITY | 5826 | PUEBLO |
| 6022 | | PLUM DALE | 2918 | PROSPERITY | 5829 | PUEBLO |
| 6023 | | PLUM DALE | 2931 | PROSPERITY | 5830 | PUEBLO |
| 6031 | | PLUM DALE | 3018 | PROSPERITY | 5900 | PUEBLO |
| 6035 | | PLUM DALE | 3019 | PROSPERITY | 3107 | PUGET |
| 6039 | | PLUM DALE | 1403 | PUEBLO | 1201 | PURITAN |
| 6051 | | PLUM DALE | 1903 | PUEBLO | 1205 | PURITAN |
| 6055 | | PLUM DALE | 1922 | PUEBLO | 1208 | PURITAN |
| 6059 | | PLUM DALE | 3318 | PUEBLO | 1209 | PURITAN |
| 6067 | | PLUM DALE | 3329 | PUEBLO | 1212 | PURITAN |
| 6071 | | PLUM DALE | 3434 | PUEBLO | 8724 | QUINN |
| 6072 | | PLUM DALE | 3521 | PUEBLO | 9039 | QUINN |
| 800 | | PLYMOUTH | 3525 | PUEBLO | 6606 | RACINE |
| 4114 | | POINSETTIA | 3541 | PUEBLO | 4219 | RAMONA |
| 4105 | S | POINTER | 3543 | PUEBLO | 15 | RAMSEY |
| 925 | 0.000 | POLK | 3552 | PUEBLO | 1609 | RAMSEY |
| 9330 | | POLK | 3622 | PUEBLO | 1931 | RAMSEY |
| 9408 | S | POLK | 3623 | PUEBLO | 2019 | RAMSEY |
| 1818 | S | POLLARD | 3624 | PUEBLO | 2431 | RAMSEY |
| 1842 | 5 | POLLARD | 3700 | PUEBLO | 2614 | RAMSEY |
| 1919 | S | POLLARD | 5618 | PUEBLO | 2615 | RAMSEY |
| 3924 | 5 | POLLY | 5622 | PUEBLO | 2716 | RAMSEY |
| OUL- | | | | | | o an ea comh 🗖 😳 |

| 3933 | | POLLY | 5626 | PUEBLO | 2742 | | RAMSEY |
|------|---|-----------------------|-------|-------------|-------|---|------------|
| 3425 | | PONDROM | 5630 | PUEBLO | 2743 | | RAMSEY |
| 3509 | | PONDROM | 5633 | PUEBLO | 2819 | | RAMSEY |
| 708 | | PONTIAC | 5634 | PUEBLO | 3038 | | RAMSEY |
| 3051 | | RAMSEY | 3002 | ROCHESTER | 2611 | | SANTA FE |
| 3106 | | RAMSEY | 3016 | ROCHESTER | 4934 | | SANTA FE |
| 5700 | | RANCHERO | 10726 | ROCKINGHAM | 6221 | | SARAH LEE |
| 4020 | | RANGER | 709 | ROCKWOOD | 6227 | | SARAH LEE |
| 4024 | | RANGER | 713 | ROCKWOOD | 2731 | | SCAMMEL |
| 1411 | | RANIER | 717 | ROCKWOOD | 15 | | SCARSDALE |
| 110 | | RAVINIA | 725 | ROCKWOOD | 3902 | | SCHOFIELD |
| 202 | | RAVINIA | 2731 | ROGERS | 3918 | | SCHOFIELD |
| 502 | S | RAYENELL | 2227 | ROMINE | 3607 | | SCHUSTER |
| 563 | S | RAYENELL | 2526 | ROMINE | 2323 | | SCOTLAND |
| 607 | 0 | RAYENELL | 2530 | ROMINE | 2414 | | SCOTLAND |
| 623 | | RAYENELL | 3409 | ROSELAND | 2754 | | SCOTLAND |
| 643 | | RAYENELL | 4407 | ROSELAND | 2329 | | SCOTT |
| 650 | | RAYENELL | 5 | ROSEMONT | 4401 | | SCYENE |
| | | RAYENELL | 7512 | ROSEMONT | 4403 | | SCYENE |
| 766 | | RAYENELL | 5120 | ROSINE | 7225 | | SCYENE |
| 802 | | | 8003 | ROTHINGTON | 7223 | | SCYENE |
| 821 | | RAYENELL | | | | | SCYENE |
| 2538 | | RAYMOND | 8005 | ROTHINGTON | 7339 | | |
| 319 | | RED WING | 1401 | ROWAN | 7800 | | SCYENE |
| 334 | | RED WING | 1424 | ROWAN | 8000 | | SCYENE |
| 7012 | | REDBUD | 5700 | ROYAL | 131 | | SEAGOVILLE |
| 7202 | | REDBUD | 2100 | ROYAL OAKS | 134 | | SEAGOVILLE |
| 4625 | | REIGER | 2200 | ROYAL OAKS | 141 | N | SEAGOVILLE |
| 4825 | | REIGER | 10110 | ROYCE | 235 | Ν | SEAGOVILLE |
| 5533 | | REIGER | 10117 | ROYCE | 340 | | SEAGOVILLE |
| 1200 | | RENNER | 4334 | RUSK | 9622 | | SEAGOVILLE |
| 1315 | | RENNER | 4411 | RUSK | 10115 | | SEAGOVILLE |
| 3107 | | REYNOLDS | 4414 | RUSK | 14100 | _ | SEAGOVILLE |
| 3119 | | REYNOLDS | 3702 | RUSKIN | 2845 | S | SEATON |
| 3306 | | RICH ACRES | 3709 | RUSKIN | 2924 | | SEATON |
| 3312 | | RICH ACRES | 3724 | RUSKIN | 4427 | | SEAY |
| 2623 | | RIPPLE | 3238 | RUTLEDGE | 6516 | | SEBRING |
| 2627 | | RIPPLE | 3238 | RUTLEDGE | 6546 | | SEBRING |
| 2631 | | RIPPLE | 3300 | RUTLEDGE | 8906 | | SEDGEMOOR |
| 2637 | | RIPPLE | 3315 | RUTLEDGE | 9310 | | SEDGEMOOR |
| 2641 | | RIPPLE | 3322 | RUTLEDGE | 1508 | | SEEGAR |
| 2919 | | RIPPLE | 3323 | RUTLEDGE | 1516 | | SEEVERS |
| 2935 | | RIPPLE | 3327 | RUTLEDGE | 1615 | | SEEVERS |
| 718 | | RIVERWOOD ROBERT B | 3441 | RUTZ | 1723 | | SEEVERS |
| 2506 | | CULLUM | 8143 | RYLIE | 1912 | | SEEVERS |
| 2734 | | ROBERTA | 10708 | RYLIE CREST | 1918 | | SEEVERS |
| 2803 | | ROBERTA | 506 | SABINE | 2118 | | SEEVERS |
| 2807 | | ROBERTA | 1020 | SABINE | 2502 | | SEEVERS |
| 2811 | | ROBERTA | 1031 | SABINE | 2518 | | SEEVERS |
| 3516 | | ROBERTS | 7920 | SAIPAN | 2522 | | SEEVERS |
| 4006 | | ROBERTS | 3100 | SAMUELL | 2624 | | SEEVERS |
| 4010 | | ROBERTS | 7534 | SAN JOSE | 2714 | | SEEVERS |
| 4014 | | ROBERTS | 2812 | SANDERSON | 2930 | | SEEVERS |
| | | | | | | | |

| 2711 | | ROCHESTER | 1518 | SANGER | 3054 | | SEEVERS |
|--------------|---------|--------------------------|------|-------------|----------------|--------|------------------------------|
| 2910 | | ROCHESTER | 1808 | SANGER | 4111 | | SHADRACK |
| 2915 | | ROCHESTER | 1822 | SANGER | 2512 | | SHARON |
| 2922 | | ROCHESTER | 2703 | SANTA CRUZ | 2758 | | SHARON |
| 1716 | | SHAW | 1514 | SMOKE TREE | 6145 | | SPORTSMANS |
| 1846 | | SHAW | 1703 | SMOKE TREE | 6151 | | SPORTSMANS |
| 1910 | | SHAW | 1707 | SMOKE TREE | 6155 | | SPORTSMANS |
| 1917 | | SHAW | 1711 | SMOKE TREE | 6165 | | SPORTSMANS |
| 1964 | | SHAW | 1717 | SMOKE TREE | 6171 | | SPORTSMANS |
| 1968 | | SHAW | 1852 | SMOKE TREE | 6181 | | SPORTSMANS |
| 2028 | | SHAW | 1903 | SMOKE TREE | 6211 | | SPORTSMANS |
| 7 | | SHAYNA | 1940 | SMOKE TREE | 6221 | | SPORTSMANS |
| 1222 | | SHEFFIELD | 1948 | SMOKE TREE | 6231 | | SPORTSMANS |
| 1402 | | SHEFFIELD | 3760 | SOFT WIND | 6241 | | SPORTSMANS |
| 1408 | | SHEFFIELD | 3623 | SOFTCLOUD | 3303 | | SPRING |
| 3436 | | SHELDON | 4534 | SOLAR | 3304 | | SPRING |
| 3444 | | SHELDON | 4535 | SOLAR | 3319 | | SPRING |
| 3932 | | SHELLEY | 4542 | SOLAR | 3331 | | SPRING |
| 2113 | | SHELLHORSE | 4543 | SOLAR | 3804 | | SPRING |
| 2123 | | SHELLHORSE | 4550 | SOLAR | 3808 | | SPRING |
| 2120 | | SHELLHORSE | 4553 | SOLAR | 3900 | | SPRING |
| 2140 | | SHELLHORSE | 4557 | SOLAR | 4326 | | SPRING |
| 2206 | | SHELLHORSE | 4600 | SOLAR | 4334 | | SPRING |
| 2200 | | SHELLHORSE | 4603 | SOLAR | 4335 | | SPRING |
| 2212 | | SHELLHORSE | 4624 | SOLAR | 3021 | | SPRINGVIEW |
| 2210 | | SHEPHERD | 4019 | SOLOMAN | 3026 | | SPRINGVIEW |
| 1711 | | SHORE | 4102 | SOLOMAN | 3211 | | SPRINGVIEW |
| 1715 | | SHORE | 4135 | SOLOMAN | 3327 | | SPRINGVIEW |
| 1719 | Е | SHORE | 3703 | SONORA | 3337 | | SPRINGVIEW |
| 1619 | E | SICILY | 3935 | SONORA | 3347 | | SPRINGVIEW |
| 1702 | Е | SICILY | 1802 | SOUTH | 3350 | | SPRINGVIEW |
| 3527 | E | SIDNEY | 1802 | SOUTH | 3361 | | SPRINGVIEW |
| | | | 1901 | SOUTH | 2865 | | SPRUCE VALLEY |
| 3527 3533 | | SIDNEY | 2516 | SOUTH | 2805 348 | S | ST AUGUSTINE |
| | | SIDNEY | 2524 | SOUTH | 1101 | 0 | ST AUGUSTINE |
| 3601 | | SIDNEY SIDNEY | | SOUTH | 1337 | | ST AUGUSTINE |
| 3607 | | | 2934 | | | c | |
| 3926 | | SIDNEY | 222 | SOUTH SHORE | 1619 | S | ST AUGUSTINE |
| 2614 | | SILKWOOD | 625 | SOUTHEAST | 1925 | S | ST AUGUSTINE |
| 2618 | | SILKWOOD | 1717 | SOUTHERLAND | 2237 | N S | ST AUGUSTINE ST AUGUSTINE |
| 2620 | | SILKWOOD | 2319 | SOUTHLAND | 2945 | 3 | |
| 2819 | | SILKWOOD | 2631 | SOUTHLAND | 2411 | c | ST CLAIR ST CLAIR |
| 4635 | | SILVER | 2838 | SOUTHLAND | 2415 | S | ST CLAIR |
| 4655 | | SILVER | 405 | SPARKS | 2416 | | |
| 4807 | | SILVER | 418 | SPARKS | 2425 | | ST CLAIR |
| 4820 | | SILVER | 433 | SPARKS | 2434 | | ST CLAIR |
| 9406 | | SILVER FALLS | 505 | SPARKS | 2437 | | ST CLAIR |
| 4020 | | SILVERHILL | 6530 | SPEIGHT | 2439 | | ST CLAIR |
| 2411 | | SIMPSON STUART | 4006 | SPENCE | 407 | | ST MARY |
| 2417 | | SIMPSON STUART | 6105 | SPORTSMANS | 3914 | | STANLEY SMITH |
| 2955 | | SIMPSON STUART | 6111 | SPORTSMANS | 3919 | | STANLEY SMITH |
| 5711 | | SINGLETON | 6115 | SPORTSMANS | 6625 | | STARKEY |
| 14000 | | SKYFROST | 6121 | SPORTSMANS | 2315 | | STARKS |
| 14300 | | SKYFROST | 6125 | SPORTSMANS | 2336 | | STARKS |
| | <u></u> | on Land Bank Domanstrati | | | là consiste ma | | |

FY 2011-12 Urban Land Bank Demonstration Program Plan – Page 34

| 14515 | SKYFROST | 6131 | | SPORTSMANS | 2412 | STARKS |
|--------------|---|-------|--------|--|------|--------------|
| 8746 | SLAY | 6135 | | SPORTSMANS | 2424 | STARKS |
| 8752 | SLAY | 6141 | | SPORTSMANS | 2425 | STARKS |
| 2441 | STARKS | 2407 | | TALLYHO | 3321 | TOKAY |
| 2510 | STARKS | 2410 | | TALLYHO | 3324 | TOKAY |
| 2511 | STARKS | 2411 | | TALLYHO | 3325 | TOKAY |
| 2707 | STARKS | 2415 | | TALLYHO | 3328 | TOKAY |
| 319 | STARR | 2419 | | TALLYHO | 3329 | TOKAY |
| 1315 | STELLA | 2430 | | TALLYHO | 3332 | TOKAY |
| 1406 | STELLA | 2435 | | TALLYHO | 3333 | TOKAY |
| 1451 | STELLA | 503 | | TAMA | 3336 | TOKAY |
| 4 | STILLWELL | 524 | | TAMA | 3337 | TOKAY |
| 5 | STILLWELL | 100 | | TAMALPAIS | 3341 | TOKAY |
| 1425 | STIRLING | 99999 | | TAMALPAIS | 3342 | TOKAY |
| 4611 | STOKES | 2603 | | TANNER | 3345 | TOKAY |
| 4616 | STOKES | 2636 | | TANNER | 3346 | TOKAY |
| 4640 | STOKES | 2643 | | TANNER | 3349 | TOKAY |
| 4646 4646 | STOKES | 812 | | TARRYALL | 3352 | TOKAY |
| | | 818 | | TARRYALL | 12 | TOLUCA |
| 4648 | STOKES STOKES | 925 | | TARRYALL | 1710 | TOLUCA |
| 4708 | | | | | 1720 | TOLUCA |
| 4716 | STOKES | 101 | | TATUM | | |
| 4719 | STOKES | 703 | 0 | TATUM | 1731 | TORONTO |
| 4720 | STOKES | 6907 | S | TAYLOE | 1835 | TORONTO |
| 4723 | STOKES | 8773 | Ν | TEAGARDEN | 1836 | TORONTO |
| 4729 | STOKES | 6309 | | TEAGUE | 1848 | TORONTO |
| 4735 | STOKES | 6311 | | TEAGUE | 3403 | TORONTO |
| 4743 | STOKES | 6317 | | TEAGUE | 3407 | TORONTO |
| 4748 | STOKES | 6418 | | TEAGUE | 3519 | TORONTO |
| 4751 | STOKES | 6419 | | TEAGUE | 3548 | TORONTO |
| 4752 | STOKES | 6530 | | TEAGUE | 3632 | TORONTO |
| 4803 | STOKES | 3906 | | TELEPHONE | 5803 | TORONTO |
| 4804 | STOKES | 1302 | | TEMPEST | 6030 | TRACY |
| 8123 | STONEHURST | 1306 | | TEMPEST | 6034 | TRACY |
| 1741 | STONEMAN | 1454 | | TEMPEST | 6102 | TRACY |
| 1402 | STRICKLAND | 2940 | | TERMINAL | 6214 | TRACY |
| 1404 | STRICKLAND | 116 | | TERRACE | 6314 | TRACY |
| 4500 | STROBEL | 239 | | TERRACE | 6316 | TRACY |
| 4907 | STROBEL | 3431 | | TERRELL | 6342 | TRACY |
| 4919 | STROBEL | 4801 | | TERRY | 9711 | TRAVIS |
| 4 | STRONG | 5102 | | TERRY | 9715 | TRAVIS |
| 2416 | SUE | 5232 | | TERRY | 9719 | TRAVIS |
| 8116 | SUETELLE | 5232 | | TERRY | 9723 | TRAVIS |
| 1861 | SUMMIT | 2049 | | THEDFORD | 9727 | TRAVIS |
| 3814 | SUNNYVALE | 909 | | THELMA | 9731 | TRAVIS |
| 237 | SUNSET | 3209 | | THOMAS | 4709 | TREMONT |
| 2807 | SUTTON | 2431 | | THROCKMORTON | 3300 | TRINITY GATE |
| 2819 | SUTTON | 218 | Ν | TILLERY | 3400 | TRINITY GATE |
| 3354 | SYLVAN | 802 | Ν | TILLERY | 7903 | TROJAN |
| 4244 | SYLVESTER | 1116 | | TILLERY | 7912 | TROJAN |
| 2404 | SYLVIA | 1120 | | TILLERY | 7928 | TROJAN |
| 2412 | SYLVIA | 3502 | S | TIOGA | 7931 | TROJAN |
| 2517 | SYLVIA | 3312 | N | TOKAY | 7936 | TROJAN |
| 2210 | TALLYHO | 3316 | | ΤΟΚΑΥ | 7955 | TROJAN |
| | 101 102 1022010.001 - 1023 - 40 12 - 1020001-40 | | 100000 | والمستحدقية ويرورون والمروان والمستروح والمسار | | |

FY 2011-12 Urban Land Bank Demonstration Program Plan – Page 35

| 2214 | | TALLYHO | 3317 | TOKAY | 7959 | | TROJAN |
|------|---|------------------------------|-------|------------|------|---------------------|-------------------------------|
| 2403 | | TALLYHO | 3320 | ΤΟΚΑΥ | 7960 | | TROJAN |
| 2813 | | TROY | 9999 | VIDA | 1009 | | WAVERLY |
| 2819 | | TROY | 13000 | VIDA | 1703 | | WAVERLY |
| 1708 | | TRUNK | 2726 | VILBIG | 373 | Ν | WEAVER |
| 4011 | | TRUNK | 3106 | VILBIG | 3122 | S | WEISENBERGER |
| 4042 | | TUMALO | 3110 | VILBIG | 3519 | | WEISENBERGER |
| 21 | | TURFWAY | 3118 | VILBIG | 3916 | | WEISENBERGER |
| 3107 | | TUSKEGEE | 3205 | VILBIG | 2521 | | WELLS |
| 3112 | | TUSKEGEE | 3510 | VILBIG | 2527 | | WELLS |
| 3114 | | TUSKEGEE | 3705 | VILBIG | 2531 | | WELLS |
| 3208 | | TUSKEGEE | 3722 | VILBIG | 2533 | | WELLS |
| 3217 | | TUSKEGEE | 3831 | VINEYARD | 3217 | | WENDELKIN |
| 3224 | | TUSKEGEE | 3922 | VINEYARD | 3317 | | WENDELKIN |
| 3226 | | TUSKEGEE | 4006 | VINEYARD | 3401 | | WENDELKIN |
| 3228 | | TUSKEGEE | 4011 | VINEYARD | 3417 | | WENDELKIN |
| 1110 | | TYLER | 1335 | WACO | 3624 | | WENDELKIN |
| 2526 | | TYLER | 1415 | WACO | 3741 | | WENDELKIN |
| 9 | S | UNKNOWN | 1522 | WACO | 8103 | | WES HODGES |
| 3107 | S | URBAN | 1611 | WACO | 8107 | | WES HODGES |
| 3115 | 0 | URBAN | 1614 | WACO | 8111 | | WES HODGES |
| 2611 | | VALENTINE | 8822 | WADLINGTON | 8119 | | WES HODGES |
| 2726 | | VALENTINE | 5006 | WADSWORTH | 8120 | | WES HODGES |
| 2811 | | VALENTINE | 4503 | WAHOO | 8123 | | WES HODGES |
| 2822 | | VALENTINE | 4515 | WAHOO | 8124 | | WES HODGES |
| 2022 | | VALENTINE | 4519 | WAHOO | 8124 | | WES HODGES |
| 2926 | | VALENTINE | 4523 | WAHOO | 8128 | | WES HODGES |
| 3027 | | VALENTINE | 4535 | WAHOO | 8131 | | WES HODGES |
| 3027 | | VALENTINE | 3808 | WALDRON | 8132 | | WES HODGES |
| 1301 | | VALLEY | 3918 | WALDRON | 24 | | WESTERHAM |
| 1303 | | VALLEY | 4039 | WALKER | 24 | | WESTERHAM |
| 1305 | | | 907 | WALKWAY | 33 | | WESTERHAM |
| 1307 | | VALLEY VALLEY | 1012 | WALKWAY | 34 | | WESTERHAM |
| 1307 | | VALLEY | 1621 | WALMSLEY | 34 | | WESTERHAM |
| | | VALLEY | | WARREN | 36 | | WESTERHAM |
| 1316 | | | 1715 | | | | |
| 1335 | | VALLEY | 2409 | WARREN | 4105 | | WESTMORELAND |
| 40 | | VALLEY MILLS VALLEY MILLS | 2413 | WARREN | 1294 | NI | WHISPERING WHISPERING OAKS |
| 42 | | | 2614 | WARREN | 1 | Ν | WHISPERING OARS |
| 45 | | VALLEY MILLS | 2617 | WARREN | 1507 | | |
| 47 | | VALLEY MILLS | 2625 | WARREN | 8916 | | WHITEHALL |
| 9652 | | VALLEY MILLS | 2631 | WARREN | 9216 | | WHITEHALL |
| 820 | | | 2701 | WARREN | 9222 | | WHITEHALL |
| 5611 | | | 3021 | WARREN | 9428 | | WHITEHALL |
| 3716 | Ν | VANDERVOORT | 1627 | WARSAW | 2837 | | WHITEWOOD |
| 3914 | | VANDERVOORT | 1337 | WASCO | 1110 | | WHITLEY |
| 3129 | | VANNERSON | 1345 | WASCO | 1000 | | |
| 3141 | | VANNERSON | 1346 | WASCO | 3806 | | WILDER |
| 7342 | | VECINO | 1349 | WASCO | 2235 | | WILHURT |
| 114 | | VENTURA | 1365 | WASCO | 2246 | | WILHURT |
| 2 | | VERDE | 1438 | WASCO | 2247 | | WILHURT |
| 4 | | VERDE | 5043 | WATSON | 2251 | | WILHURT |
| 4610 | | VERDUN | 5102 | WATSON | 2414 | | WILHURT |
| 4213 | | VICTOR | 235 S | WAVERLY | 2607 | | WILHURT |
| | | | | | | | |

ÿ

| | | | | | | | | ward water war the all the second |
|------|---|------------|------|---|----------------|---|------|-----------------------------------|
| 4616 | | VICTOR | 902 | S | WAVERLY | | 2631 | WILHURT |
| 2921 | | WILHURT | 905 | | WOODACRE | | 8357 | YUKON |
| 2926 | | WILHURT | 508 | | WOODBINE |) | 8360 | YUKON |
| 3400 | | WILHURT | 559 | | WOODBINE | | 708 | ZANG |
| 3529 | | WILHURT | 623 | | WOODBINE | | 4705 | ZEALAND |
| 9025 | | WILLOUGHBY | 26 | | WOODED GATE | | 4745 | ZEALAND |
| 9031 | | WILLOUGHBY | 603 | Е | WOODIN | | 4807 | ZEALAND |
| 5522 | | WILSON | 822 | Е | WOODIN |) | 4812 | ZEALAND |
| 5526 | | WILSON | 907 | Е | WOODIN | | 4816 | ZEALAND |
| 5530 | | WILSON | 915 | Е | WOODIN | | 4820 | ZEALAND |
| 5534 | | WILSON | 1125 | | WOODIN | | 4828 | ZEALAND |
| 5703 | | WILSON | 1227 | | WOODIN | | 3331 | ZELMA |
| 5707 | | WILSON | 1229 | Е | WOODIN | | | |
| 5711 | | WILSON | 1531 | Е | WOODIN | | | |
| 5805 | | WILSON | 1615 | Е | WOODIN | | | |
| 5809 | | WILSON | 1619 | Е | WOODIN | | | |
| 5813 | | WILSON | 1623 | Е | WOODIN | | | |
| 5903 | | WILSON | 1627 | Е | WOODIN | | | |
| 5907 | | WILSON | 9999 | E | WOODLEAF | | | |
| 5919 | | WILSON | 5316 | E | WOODSBORO | | | |
| 6105 | | WIN ONLY | 1931 | _ | WOODY | | | |
| 6106 | | WIN ONLY | 500 | | WORTH | | | |
| 6110 | | WIN ONLY | 9011 | | WORTH | | | |
| 6111 | | WIN ONLY | 5115 | | WYNELL | | | |
| 6115 | | WIN ONLY | 5117 | | WYNELL | | | |
| 6116 | | WIN ONLY | 5119 | | WYNELL | | | |
| 6121 | | WIN ONLY | 4511 | | YANCY | | | |
| 6121 | | WIN ONLY | 4531 | | YANCY | | | |
| 6122 | | WIN ONLY | 4536 | | YANCY | | | |
| | | WIN ONLY | 4543 | | YANCY | | | |
| 6130 | | | | | | | | |
| 6131 | | | 4544 | | YANCY | | | |
| 6131 | | | 4548 | | YANCY | | | |
| 6135 | | | 4709 | | YANCY YANCY | | | |
| 6140 | | | 4739 | | | | | |
| 6141 | | WIN ONLY | 4749 | | YANCY | | | |
| 6146 | | WIN ONLY | 4754 | | YANCY | | | |
| 6150 | | WIN ONLY | 4758 | | YANCY | | | |
| 6156 | | WIN ONLY | 4766 | | YANCY | | | |
| 6160 | | WIN ONLY | 4808 | | YANCY | | | |
| 6161 | | WIN ONLY | 4226 | | YORK | | | |
| 6164 | | WIN ONLY | 434 | | YOUNGSTOWN | | | |
| 6165 | | WIN ONLY | 525 | | YOUNGSTOWN | | | |
| 6170 | | WIN ONLY | 8316 | | YUKON | | | |
| 6171 | | WIN ONLY | 8320 | | YUKON | | | |
| 1 | | WINNETKA | 8324 | | YUKON | | | |
| 1614 | | WINNETKA | 8325 | | YUKON | | | |
| 1618 | Ν | WINNETKA | 8328 | | YUKON | | | |
| 2411 | Ν | WINNETKA | 8332 | | YUKON | | | |
| 2509 | Ν | WINNETKA | 8338 | | YUKON | | | |
| 904 | Ν | WINSTON | 8339 | | YUKON | | | |
| 4835 | Ν | WISTERIA | 8343 | | YUKON | | | |
| 820 | | WIXOM | 8344 | | YUKON | | | |
| 830 | | WIXOM | 8350 | | YUKON | | | |
| | | | | | | | | |

an a gran a second to a second se

ATTACHMENT D 1984 POTENTIAL LAND BANK LOTS SUBMITTED FY 2003-04 TO FY 2010-11

| 4210 | 1 ST AVE | 2037 | ANGELINA | 418 | AVE H |
|------|-----------|------|-----------|------|----------|
| 4215 | 1 ST AVE | 2059 | ANGELINA | 419 | AVE H |
| 4226 | 1 ST AVE | 1503 | ANN ARBOR | 516 | AVE H |
| 1709 | 4 TH | 1514 | ANN ARBOR | 523 | AVE H |
| 1916 | 4 TH | 1522 | ANN ARBOR | 402 | AVE J |
| 618 | 5 TH, E. | 1955 | ANN ARBOR | 402 | AVE J |
| 316 | 6 TH, E. | 1959 | ANN ARBOR | 403 | AVE J |
| 401 | 8 TH, E. | 1961 | ANN ARBOR | 431 | AVE J |
| 521 | 8 TH, E. | 1965 | ANN ARBOR | 316 | AVE L |
| 424 | 9 TH, W. | 2107 | ANN ARBOR | 323 | AVE L |
| 701 | 9 TH, W. | 2251 | ANN ARBOR | 506 | AVE L |
| 731 | 9 TH, W. | 2528 | ANN ARBOR | 510 | AVE L |
| 329 | 10 TH, E. | 2723 | ANN ARBOR | 518 | AVE L |
| 405 | 10 TH, E. | 2773 | ANN ARBOR | 4202 | AZTEC |
| 627 | 10 TH, W. | 3827 | ARANSAS | 4249 | AZTEC |
| 2436 | 51 ST | 4103 | ARANSAS | 3914 | BALCH |
| 2506 | 51 ST | 4114 | ARANSAS | 4422 | BALDWIN |
| 2627 | 52ND | 2111 | ARDEN | 4423 | BALDWIN |
| 3217 | 52ND | 2119 | AREBA | 4507 | BALDWIN |
| 2516 | 56TH | 4510 | ASH | 4518 | BALDWIN |
| 1439 | ADELAIDE | 5407 | ASH | 4701 | BALDWIN |
| 3907 | AGNES | 3604 | ATLANTA | 4707 | BALDWIN |
| 4002 | AGNES | 3604 | ATLANTA | 4712 | BALDWIN |
| 1631 | ALASKA | 3619 | ATLANTA | 4715 | BALDWIN |
| 403 | ALBRIGHT | 5301 | AUDREY | 4723 | BALDWIN |
| 405 | ALBRIGHT | 229 | AVE A | 4735 | BALDWIN |
| 410 | ALBRIGHT | 315 | AVE A | 4803 | BALDWIN |
| 415 | ALBRIGHT | 323 | AVE A | 4806 | BALDWIN |
| 2221 | ANDERSON | 331 | AVE A | 4823 | BALDWIN |
| 2245 | ANDERSON | 426 | AVE A | 4863 | BALDWIN |
| 2402 | ANDERSON | 427 | AVE A | 4869 | BALDWIN |
| 2663 | ANDERSON | 430 | AVE A | 4134 | BALL |
| 2715 | ANDERSON | 431 | AVE A | 4161 | BALL |
| 1815 | ANGELINA | 441 | AVE A | 1118 | BALLARD |
| 1832 | ANGELINA | 1703 | AVE B | 1401 | BANK |
| 1834 | ANGELINA | 1721 | AVE B | 1420 | BANK |
| 1838 | ANGELINA | 1727 | AVE B | 1429 | BANK |
| 1855 | ANGELINA | 1731 | AVE B | 1641 | BANNOCK |
| 1922 | ANGELINA | 1742 | AVE B | 1407 | BARRY |
| 1941 | ANGELINA | 1806 | AVE B | 1437 | BARRY |
| 1955 | ANGELINA | 324 | AVE E | 1449 | BARRY |
| 1962 | ANGELINA | 355 | AVEE | 1501 | BARRY |
| 1966 | ANGELINA | 402 | AVEE | 4844 | BARTLETT |
| 1967 | ANGELINA | 414 | AVEE | 805 | BAYONNE |
| 1974 | ANGELINA | 419 | AVEE | 811 | BAYONNE |
| 2005 | ANGELINA | 426 | AVEE | 818 | BAYONNE |
| 2003 | ANGELINA | 435 | AVEE | 916 | BAYONNE |
| 2017 | ANGELINA | 444 | AVEE | 1610 | BAYSIDE |
| 2024 | ANGELINA | 418 | AVE E | 1619 | BAYSIDE |
| 2027 | ANGELINA | 323 | AVE G | 1623 | BAYSIDE |
| 2020 | ANGELINA | 607 | AVE G | 1702 | BAYSIDE |
| 2002 | | 001 | | | 2 |

| 1711 | BAYSIDE | 1910 | BICKERS | 3320 | BRANTLEY |
|------|--|---------|-------------|------|--------------|
| 1715 | BAYSIDE | 1918 | BICKERS | 4826 | BRASHEAR |
| 1834 | BAYSIDE | 1930 | BICKERS | 2702 | BRIGHAM |
| 1836 | BAYSIDE | 1956 | BICKERS | 2708 | BRIGHAM |
| 1843 | BAYSIDE | 3634 | BICKERS | 2806 | BRIGHAM |
| 1847 | BAYSIDE | 3638 | BICKERS | 2807 | BRIGHAM |
| 1909 | BAYSIDE | 3642 | BICKERS | 2838 | BRIGHAM |
| 1911 | BAYSIDE | 3702 | BICKERS | 2906 | BRIGHAM |
| 1918 | BAYSIDE | 3734 | BICKERS | 2918 | BRIGHAM |
| 2019 | BAYSIDE | 3738 | BICKERS | 2924 | BRIGHAM |
| 3326 | BEALL | 3317 | BIGLOW | 1137 | BRIGHTON |
| 3435 | BEALL | 3907 | BIGLOW | 2114 | BRITTON |
| 3023 | BEAUCHAMP | 4151 | BIGLOW | 2416 | BRITTON |
| 3067 | BEAUCHAMP | 4159 | BIGLOW | 2519 | BRITTON |
| 3427 | BERNAL | 4175 | BIGLOW | 2522 | BRITTON |
| 724 | BECKLEY, N. | 4207 | BIGLOW | 2526 | BRITTON |
| 728 | BECKLEY, N. | 4208 | BIGLOW | 2715 | BRITTON |
| 3712 | BEDFORD | 4231 | BIGLOW | 2814 | BRITTON |
| 3439 | BERNAL | 2408 | BIRMINGHAM | 2822 | BRITTON |
| 4302 | BERTRAND | 2521 | BIRMINGHAM | 2903 | BRITTON |
| 4306 | BERTRAND | 2825 | BIRMINGHAM | 3106 | BRITTON |
| 4318 | BERTRAND | 2931 | BIRMINGHAM | 1120 | BROCK |
| 4322 | BERTRAND | 3020 | BIRMINGHAM | 118 | BROOKLYN, E. |
| 4322 | BERTRAND | 3025 | BIRMINGHAM | 122 | BROOKLYN, E. |
| 3508 | BERTRAND | 3836 | BLACK OAK | 7720 | BROWNSVILLE |
| 3520 | BERTRAND | 400 | BOBBIE | 7724 | BROWNSVILLE |
| 3614 | BERTRAND | 403 | BOBBIE | 7727 | BROWNSVILLE |
| 3723 | BERTRAND | 406 | BOBBIE | 7736 | BROWNSVILLE |
| 634 | BETHPAGE | 412 | BOBBIE | 7807 | BROWNSVILLE |
| 2208 | BETHURUM | 5662 | BON AIR | 7820 | BROWNSVILLE |
| 2218 | BETHURUM | 315 | BONNIE VIEW | 4018 | BRUNDRETTE |
| 2311 | BETHURUM | 345 | BONNIE VIEW | 2313 | BUDD |
| 2313 | BETHURUM | 349 | BONNIE VIEW | 2711 | BURGER |
| 2313 | BETHURUM | 405 | BONNIE VIEW | 4635 | BURMA |
| 2336 | BETHURUM | 406 | BONNIE VIEW | 4635 | BURMA |
| 903 | BETTERTON | 426 | BONNIE VIEW | 4704 | BURMA |
| 6520 | BEXAR | 431 | BONNIE VIEW | 4914 | BURNSIDE |
| 6526 | BEXAR | 434 | BONNIE VIEW | 4710 | C.L. VEASEY |
| 6702 | BEXAR | 438 | BONNIE VIEW | 1217 | CALDWELL |
| 6812 | BEXAR | 443 | BONNIE VIEW | 1231 | CALDWELL |
| 1518 | BICKERS | 1011 | BONNIE VIEW | 1403 | CALDWELL |
| 1526 | BICKERS | 1235 | BONNIE VIEW | 1419 | CALDWELL |
| 1531 | BICKERS | 3515 | BOOKER | 1423 | CALDWELL |
| 1606 | BICKERS | 3426 | BORGER | 1425 | CALDWELL |
| 1615 | BICKERS | 3607 | BORGER | 1534 | CALDWELL |
| 1623 | BICKERS | 3623 | BORGER | 1536 | CALDWELL |
| 1626 | BICKERS | 3627 | BORGER | 1614 | CALDWELL |
| 1719 | BICKERS | 5011 | BOURQUIN | 1614 | CALDWELL |
| 1822 | BICKERS | 5104 | BOURQUIN | 1814 | CALYPSO |
| 1831 | BICKERS | 5424 | BOURQUIN | 2022 | CALYPSO |
| 1906 | BICKERS | 4711 | BOWLING | 2054 | CALYPSO |
| | and and the second seco | 200 B B | ~ 7 | | |

| 1000000 8 10 | | | | | |
|--------------|---------------------|------|-------------|------|-----------|
| 2510 | CAMEL | 2819 | CARPENTER | 1422 | CLAUDE |
| 2611 | CAMEL | 3205 | CARPENTER | 401 | CLEAVES |
| 2614 | CAMEL | 3303 | CARPENTER | 402 | CLEAVES |
| 2732 | CAMEL | 3531 | CARPENTER | 412 | CLEAVES |
| 2736 | CAMEL | 3715 | CARPENTER | 435 | CLEAVES |
| 6218 | CANAAN | 4007 | CARPENTER | 437 | CLEAVES |
| 6906 | CANAAN | 4211 | CARPENTER | 439 | CLEAVES |
| 6910 | CANAAN | 4229 | CARPENTER | 2706 | CLEVELAND |
| 1615 | CANADA | 4233 | CARPENTER | 2712 | CLEVELAND |
| 1622 | CANADA | 4514 | CHERBOURG | 3216 | CLEVELAND |
| 1923 | CANADA | 4534 | CHERBOURG | 3224 | CLEVELAND |
| 1923 | CANADA | 1446 | CARSON | 3512 | CLEVELAND |
| 3343 | CANADA | 1506 | CARSON | 3605 | CLEVELAND |
| 3611 | CANADA | 1527 | CARSON | 3634 | CLEVELAND |
| 3837 | CANADA | 2806 | CARTER | 3310 | CLYMER |
| 4007 | CANAL | 2810 | CARTER | 1212 | COLEMAN |
| 4215 | CANAL | 2818 | CARTER | 4708 | COLLINS |
| 4235 | CANAL | 2818 | CARTER | 2731 | COLONIAL |
| 4319 | CANAL | 2818 | CASEY | 2807 | COLONIAL |
| 4322 | CANAL | 3510 | CAUTHORN | 2815 | COLONIAL |
| 4328 | CANAL | 3614 | CAUTHORN | 3613 | COLONIAL |
| 4338 | CANAL | 3718 | CAUTHORN | 3815 | COLONIAL |
| 4556 | CANAL | 1321 | CEDAR HAVEN | 4102 | COLONIAL |
| 4615 | CANAL | 2707 | CHARBA | 4102 | COLONIAL |
| 2016 | CANYON | 2711 | CHARBA | 4109 | COLONIAL |
| 2010 | CANYON | 4514 | CHERBOURG | 4114 | COLONIAL |
| | CANYON | 4514 | CHERBOURG | 4224 | COLONIAL |
| 2018 | | 4515 | CHERBOURG | 4224 | COLONIAL |
| 5127 4201 | CARDIFF CARDINAL | 4525 | CHERBOURG | 4310 | COLONIAL |
| | CARDINAL | | | 4410 | COLONIAL |
| 4205 | | 4538 | CHERBOURG | | COLONIAL |
| 4221 | CARDINAL | 4545 | CHERBOURG | 4522 | |
| 4221 | CARDINAL | 4549 | CHERBOURG | 4902 | COLONIAL |
| 3204 | CARL | 4608 | CHERBOURG | 4919 | COLONIAL |
| 3208 | CARL | 4631 | CHERBOURG | 5012 | COLONIAL |
| 3605 | CARL | 4636 | CHERBOURG | 5031 | COLONIAL |
| 3607 | CARL | 4639 | CHERBOURG | 1118 | COMPTON |
| 3614 | CARL | 4640 | CHERBOURG | 1228 | COMPTON |
| 3709 | CARL | 3610 | CHICAGO | 1231 | COMPTON |
| 3724 | CARL | 3523 | CHIHUAHUA | 1232 | COMPTON |
| 3802 | CARL | 5426 | CHIPPEWA | 1522 | COMPTON |
| 3814 | CARL | 2724 | CHOICE | 1530 | COMPTON |
| 4211 | CARL | 939 | CHURCH | 2411 | CONKLIN |
| 4214 | CARL | 1415 | CHURCH | 2614 | CONKLIN |
| 4215 | CARL | 2700 | CLARENCE | 3907 | COOLIDGE |
| 4215 | CARL | 2704 | CLARENCE | 3918 | COOLIDGE |
| 4218 | CARL | 919 | CLAUDE | 3938 | COOLIDGE |
| 4230 | CARL | 1010 | CLAUDE | 3943 | COOLIDGE |
| 4245 | CARL | 1201 | CLAUDE | 4006 | COOLIDGE |
| 4245 | CARL | 1217 | CLAUDE | 2214 | COOPER |
| 2719 | CARPENTER | 1314 | CLAUDE | 3819 | COPELAND |
| 2731 | CARPENTER | 1339 | CLAUDE | 3910 | COPELAND |
| | | | | | |

| 3918 | COPELAND | 2627 | CUSTER | 1911 | DENNISON |
|------|------------|------|------------|------|----------|
| 3918 | COPELAND | 2656 | CUSTER | 1954 | DENNISON |
| 3918 | COPELAND | 3231 | DAHLIA | 1962 | DENNISON |
| 4003 | COPELAND | 3634 | DARIEN | 1966 | DENNISON |
| 4114 | COPELAND | 2238 | DATHE | 2014 | DENNISON |
| 4227 | COPELAND | 2326 | DATHE | 2023 | DENNISON |
| 4302 | COPELAND | 2810 | DATHE | 2029 | DENNISON |
| 615 | CORINTH | 3804 | DE MAGGIO | 3310 | DETONTE |
| 618 | CORINTH | 3804 | DE MAGGIO | 3315 | DETONTE |
| 3329 | CORONET | 3808 | DE MAGGIO | 3322 | DETONTE |
| 4523 | CORREGIDOR | 3811 | DE MAGGIO | 3330 | DETONTE |
| 4524 | CORREGIDOR | 6283 | DENHAM | 3411 | DETONTE |
| 4538 | CORREGIDOR | 421 | DENLEY, N. | 4709 | DOLPHIN |
| 4539 | CORREGIDOR | 425 | DENLEY, N. | 4815 | DOLPHIN |
| 4540 | CORREGIDOR | 427 | DENLEY, N. | 4819 | DOLPHIN |
| 4548 | CORREGIDOR | 527 | DENLEY, N. | 2623 | DONALD |
| 4551 | CORREGIDOR | 527 | DENLEY, N. | 2627 | DONALD |
| 4632 | CORREGIDOR | 603 | DENLEY, N. | 2714 | DORRIS |
| 4636 | CORREGIDOR | 607 | DENLEY, N. | 2813 | DORRIS |
| 4644 | CORREGIDOR | 610 | DENLEY, N. | 2825 | DORRIS |
| 4817 | CORRIGAN | 614 | DENLEY, N. | 2902 | DORRIS |
| 2710 | COUNCIL | 628 | DENLEY, N. | 2909 | DORRIS |
| 2710 | COUNCIL | 1408 | DENLEY | 2909 | DORRIS |
| 2718 | COUNCIL | 1412 | DENLEY | 2914 | DORRIS |
| 2723 | COUNCIL | 1414 | DENLEY | 2918 | DORRIS |
| 2729 | COUNCIL | 1502 | DENLEY | 2922 | DORRIS |
| 2731 | COUNCIL | 1508 | DENLEY | 3017 | DORRIS |
| 4525 | CRANFILL | 1527 | DENLEY | 3023 | DORRIS |
| 2319 | CREST | 2404 | DENLEY, S. | 3026 | DORRIS |
| 2523 | CREST | 2416 | DENLEY S. | 3028 | DORRIS |
| 518 | CRETE | 2629 | DENLEY, S. | 3029 | DORRIS |
| 535 | CRETE | 2907 | DENLEY S. | 3030 | DORRIS |
| 539 | CRETE | 2930 | DENLEY, S. | 1406 | DOYLE |
| 2710 | CROSS | 3011 | DENLEY, S. | 1409 | DOYLE |
| 2603 | CROSSMAN | 3910 | DENLEY, S. | 1419 | DOYLE |
| 2615 | CROSSMAN | 3930 | DENLEY, S. | 1502 | DOYLE |
| 3404 | CROSSMAN | 4021 | DENLEY, S. | 1503 | DOYLE |
| 4922 | CROZIER | 4030 | DENLEY, S. | 1506 | DOYLE |
| 4930 | CROZIER | 4101 | DENLEY, S. | 1507 | DOYLE |
| 4934 | CROZIER | 4215 | DENLEY, S. | 1510 | DOYLE |
| 216 | CUMBERLAND | 4403 | DENLEY, S. | 1515 | DOYLE |
| 2018 | CUSTER | 4502 | DENLEY S. | 1521 | DOYLE |
| 2022 | CUSTER | 4506 | DENLEY S. | 1525 | DOYLE |
| 2031 | CUSTER | 4515 | DENLEY, S. | 319 | DU BOIS |
| 2202 | CUSTER | 4631 | DENLEY, S. | 1110 | DULUTH |
| 2402 | CUSTER | 1703 | DENNISON | 1910 | DULUTH |
| 2502 | CUSTER | 1729 | DENNISON | 1912 | DULUTH |
| 2543 | CUSTER | 1813 | DENNISON | 1915 | DULUTH |
| 2607 | CUSTER | 1822 | DENNISON | 3634 | DUNBAR |
| 2623 | CUSTER | 1823 | DENNISON | 3738 | DUNBAR |
| 2623 | CUSTER | 1831 | DENNISON | 2218 | DYSON |
| | | | | | |

| 2311 | DYSON | 2603 | EXLINE | 301 | FIDELIS |
|------|-----------|------|----------|--------------|----------------|
| 2437 | EASLEY | 2607 | EXLINE | 1311 | FITZHUGH, S. |
| 2441 | EASLEY | 2622 | EXLINE | 1331 | FITZHUGH, S. |
| 4930 | ECHO | 2722 | EXLINE | 1625 | FITZHUGH, S. |
| 5015 | ECHO | 2725 | EXLINE | 3706 | FITZHUGH S. |
| 5018 | ECHO | 2726 | EXLINE | 1527 | FLEETWOOD |
| 5107 | ECHO | 2730 | EXLINE | 1625 | FLEETWOOD |
| 5118 | ECHO | 2731 | EXLINE | 1634 | FLEETWOOD |
| 1400 | EDGEMONT | 2734 | EXLINE | 1336 | FLETCHER |
| 1627 | EDGEMONT | 526 | EZEKIAL | 1322 | FOLEY |
| 3218 | EL BENITO | 618 | EZEKIAL | 1526 | FORDHAM |
| 3218 | EL BENITO | 731 | EZEKIAL | 1531 | FORDHAM |
| 3227 | EL BENITO | 746 | EZEKIAL | 1554 | FORDHAM |
| 6419 | ELAM | 747 | EZEKIAL | 1555 | FORDHAM |
| 4311 | ELECTRA | 750 | EZEKIAL | 2110 | FORDHAM |
| 4503 | ELECTRA | 754 | EZEKIAL | 2118 | FORDHAM |
| 638 | ELLA | 1339 | FAIRVIEW | 2246 | FORDHAM |
| 738 | ELLA | 1510 | FAIRVIEW | 2302 | FORDHAM |
| 1542 | ELMORE E. | 5403 | FANNIE | 2406 | FORDHAM |
| 659 | ELSBERRY | 5406 | FANNIE | 2806 | FORDHAM |
| 522 | ELWAYNE | 5524 | FANNIE | 2807 | FORDHAM |
| 610 | ELWAYNE | 2810 | FARRAGUT | 1223 | FORESTER |
| 650 | ELWAYNE | 2315 | FATIMA | 3510 | FRANK |
| 734 | ELWAYNE | 2323 | FATIMA | 3604 | FRANK |
| | | 2323 | FATIMA | 3714 | FRANK |
| 1323 | EMILY | 2639 | FATIMA | 4117 | FRANK |
| 2226 | EUGENE | 424 | FAULK | 4303 | FRANK |
| 2228 | EUGENE | | FAULK | 4303 | FRANK |
| 2235 | | 508 | | 4314 | FRANK |
| 609 | EWING, N. | 532 | FAULK | 4320 4343 | FRANK |
| 619 | EWING, N. | 540 | FAULK | | |
| 906 | EWING, N. | 544 | FAULK | 4343 | FRANK FRANK |
| 1216 | EWING S. | 545 | FAULK | 4347 | |
| 2324 | EWING, S. | 1407 | FAYETTE | 4409 | FRANK |
| 4407 | EWING S. | 1415 | FAYETTE | 4415 | FRANK |
| 1318 | EXETER | 4533 | FELLOWS | 4418 | FRANK |
| 1349 | EXETER | 4752 | FELLOWS | 4431 | FRANK |
| 1414 | EXETER | 4812 | FELLOWS | 4435 | FRANK |
| 1423 | EXETER | 4816 | FELLOWS | 4602 | FRANK |
| 2314 | EXETER | 4820 | FELLOWS | 4726 | FRANK |
| 2319 | EXETER | 4820 | FELLOWS | 2719 | FRAZIER |
| 2322 | EXETER | 4832 | FELLOWS | 2726 | FRAZIER |
| 2327 | EXETER | 2415 | FELTON | 2915 | FRAZIER |
| 2510 | EXETER | 728 | FERNWOOD | 3507 | FUREY |
| 2530 | EXETER | 2521 | FERNWOOD | 4002 | FUREY |
| 2538 | EXETER | 2638 | FERNWOOD | 4010 | FUREY |
| 2602 | EXETER | 2709 | FERNWOOD | 4015 | FUREY |
| 2610 | EXETER | 2712 | FERNWOOD | 4103 | FUREY |
| 2614 | EXETER | 2719 | FERNWOOD | 4109 | FUREY |
| 2626 | EXETER | 2900 | FERNWOOD | 1723 | GALLAGHER |
| 2515 | EXLINE | 3001 | FERNWOOD | 1823 | GALLAGHER |
| 2534 | EXLINE | 3217 | FERNWOOD | 1835 | GALLAGHER |
| | | | | | |

| 1843 | GALLAGHER | 3211 | GOLDSPIER | 2344 | HARDING |
|------|-------------|------|-----------|------|----------------|
| 1908 | GALLAGHER | 2701 | GOOCH | 2414 | HARDING |
| 1911 | GALLAGHER | 2825 | GOOCH | 1423 | HARLANDALE |
| 1913 | GALLAGHER | 2723 | GOODWILL | 1907 | HARLANDALE |
| 1955 | GALLAGHER | 2700 | GOULD | 2314 | HARLANDALE |
| 1961 | GALLAGHER | 2710 | GOULD | 2431 | HARLANDALE |
| 1967 | GALLAGHER | 2712 | GOULD | 2915 | HARLANDALE |
| 3739 | GALLAGHER | 2716 | GOULD | 3014 | HARLANDALE |
| 1107 | GALLOWAY | 2724 | GOULD | 3328 | HARLANDALE |
| 2223 | GARDEN | 2727 | GOULD | 3714 | HARLINGEN |
| 2238 | GARDEN | 2733 | GOULD | 3803 | HARLINGEN |
| 2246 | GARDEN | 2703 | GRAFTON | 3130 | HARMON |
| 2403 | GARDEN | 608 | GRAHAM | 3130 | HARMON |
| 2407 | GARDEN | 702 | GRAHAM | 3130 | HARMON |
| 2407 | GARDEN | 710 | GRAHAM | 2122 | HARRELL |
| | | 1822 | GRAND | 409 | HART |
| 2425 | GARDEN | | | 409 | HART |
| 4529 | GARDEN | 2524 | GRAND | | |
| 4531 | GARDEN | 1215 | GRANT | 445 | HART |
| 4611 | GARDEN | 1309 | GRANT | 449 | HART |
| 5409 | GARLAND | 1313 | GRANT | 452 | HART |
| 4513 | GARRISON | 1326 | GRANT | 455 | HART |
| 4602 | GARRISON | 1345 | GRANT | 3521 | HARWOOD, S. |
| 1523 | GARZA | 1361 | GRANT | 3513 | HARWOOD, S. |
| 1525 | GARZA | 3224 | GUNTER | 3212 | HASKELL, S. |
| 1529 | GARZA | 4538 | GURLEY | 3311 | HASKELL, S. |
| 1618 | GARZA | 3306 | HAMILTON | 2701 | HASTINGS |
| 1635 | GARZA | 3702 | HAMILTON | 2718 | HASTINGS |
| 1719 | GARZA | 3706 | HAMILTON | 2727 | HASTINGS |
| 1723 | GARZA | 3726 | HAMILTON | 2506 | HATCHER |
| 1739 | GARZA | 3912 | HAMILTON | 3515 | HATCHER |
| 1751 | GARZA | 3925 | HAMILTON | 2703 | HECTOR |
| 1815 | GARZA | 4105 | HAMILTON | 2715 | HECTOR |
| 2911 | GAY | 4226 | HAMILTON | 542 | HELENA |
| 1238 | GEORGIA | 4309 | HAMILTON | 734 | HELENA |
| 1410 | GEORGIA | 4314 | HAMILTON | 1331 | HENDRICKS |
| 1537 | GEORGIA | 4343 | HAMILTON | 1352 | HENDRICKS |
| 2711 | GERTRUDE | 4403 | HAMILTON | 1405 | HENDRICKS |
| 2515 | GHENT | 4410 | HAMILTON | 1612 | HERALD |
| 2519 | GHENT | 4418 | HAMILTON | 1621 | HERALD |
| 2526 | GHENT | 3123 | HAMMERLY | 3819 | HERRLING |
| | | 3408 | HAMMERLY | 602 | HIGH |
| 2542 | GHENT | 4013 | HAMMERLY | 3536 | HIGHLAND WOODS |
| 2622 | GHENT | 4013 | HAMMERLY | | HOBSON E. |
| 4116 | GLADEWATER | | | 1115 | HOLMES |
| 4126 | GLADWATER | 4033 | HAMMERLY | 3016 | |
| 4154 | GLADEWATER | 4123 | HAMMERLY | 2703 | HOLMES |
| 4170 | GLADWATER | 4143 | HAMMERLY | 2708 | HOLMES |
| 4227 | GLADWATER | 3601 | HANCOCK | 2716 | HOLMES |
| 5722 | GLEN FOREST | 3811 | HANCOCK | 2814 | HOLMES |
| 1306 | GLIDDEN | 3926 | HANCOCK | 2820 | HOLMES |
| 1327 | GLIDDEN | 2327 | HARDING | 2824 | HOLMES |
| 3206 | GOLDSPIER | 2340 | HARDING | 2828 | HOLMES |
| | | | | | |

| 2902 | HOLMES | 2135 | HUDSPETH | 2405 | JEFFRIES |
|--------------|----------|-------|---------------|------|---|
| 2913 | HOLMES | 2159 | HUDSPETH | 2414 | JEFFRIES |
| 3221 | HOLMES | 7904 | HULL | 2426 | JEFFRIES |
| 3412 | HOLMES | 7905 | HULL | 2431 | JEFFRIES |
| 3522 | HOLMES | 7911 | HULL | 2502 | JEFFRIES |
| 3526 | HOLMES | 3607 | HUMPHREY | 2505 | JEFFRIES |
| 3734 | HOLMES | 3727 | HUMPHREY | 2506 | JEFFRIES |
| 3833 | HOLMES | 3731 | HUMPHREY | 2514 | JEFFRIES |
| 1510 | HOMELAND | 3735 | HUMPHREY | 2517 | JEFFRIES |
| 1527 | HOMELAND | 3746 | HUMPHREY | 2518 | JEFFRIES |
| 1631 | HOMELAND | 1930 | HUNTINGDON | 2602 | JEFFRIES |
| 1716 | HOMELAND | 2002 | HUNTINGDON | 2636 | JEFFRIES |
| 1722 | HOMELAND | 2006 | HUNTINGDON | 3406 | JEFFRIES |
| 1811 | HOMELAND | 2006 | HUNTINGDON | 604 | JONELLE |
| 1815 | HOMELAND | 832 | HUTCHINS | 627 | JONELLE |
| 1831 | HOMELAND | 836 | HUTCHINS | 648 | JONELLE |
| 1835 | HOMELAND | 910 | HUTCHINS | 4614 | JONES |
| | HOMELAND | 1230 | HUTCHINS | 4731 | JONES |
| 1850 1854 | HOMELAND | | INGERSOLL | 2215 | JORDAN |
| | HOMELAND | 1938 | | | |
| 1918 | | 2622 | INGERSOLL | 2224 | JORDAN |
| 1927 | HOMELAND | 4010 | INGERSOLL | 2225 | JORDAN |
| 3702 | HOMELAND | 4527 | IMPERIAL | 2115 | KATHLEEN |
| 2230 | HOOPER | 4622 | IMPERIAL | 2141 | KATHLEEN |
| 2246 | HOOPER | 4630 | IMPERIAL | 2407 | KATHLEEN |
| 2403 | HOOPER | 2622 | IROQUOIS | 2607 | KATHLEEN |
| 2431 | HOOPER | 2807 | IROQUOIS | 2716 | KEELER |
| 2434 | HOOPER | 4003 | IVANHOE | 2728 | KEELER |
| 2439 | HOOPER | 4014 | IVANHOE | 2732 | KEELER |
| 2445 | HOOPER | 4018 | IVANHOE | 2732 | KEELER |
| 2510 | HOOPER | 4026 | IVANHOE | 2732 | KEELER |
| 2514 | HOOPER | 7915 | IVORY | 6019 | KEMROCK |
| 2530 | HOOPER | 7924 | IVORY | 6434 | KEMROCK |
| 2531 | HOOPER | 7927 | IVORY | 6435 | KEMROCK |
| 2532 | HOOPER | 7944 | IVORY | 6505 | KEMROCK |
| 2535 | HOOPER | 3711 | JAMAICA | 6511 | KEMROCK |
| 2555 | HOOPER | 3715 | JAMAICA | 3509 | KENILWORTH |
| 2563 | HOOPER | 3803 | JAMAICA | 3623 | KENILWORTH |
| 2607 | HOOPER | 3807 | JAMAICA | 3706 | KENILWORTH |
| 2615 | HOOPER | 4114 | JAMAICA | 3723 | KENILWORTH |
| 2622 | HOOPER | 4343 | JAMAICA | 3916 | KENILWORTH |
| 1314 | HUDSPETH | 4346 | JAMAICA | 3432 | KEYRIDGE |
| 1323 | HUDSPETH | 4352 | JAMAICA | 3504 | KEYRIDGE |
| 1326 | HUDSPETH | 4352 | JAMAICA | 3508 | KEYRIDGE |
| 1415 | HUDSPETH | 4406 | JAMAICA | 3515 | KEYRIDGE |
| 1438 | HUDSPETH | 4427 | JAMAICA | 3516 | KEYRIDGE |
| 1527 | HUDSPETH | 4431 | JAMAICA | 1306 | KIEST |
| 1606 | HUDSPETH | 4518 | JAMAICA | 2606 | KILBURN |
| 1607 | HUDSPETH | 4526 | JAMAICA | 2607 | KILBURN |
| 1642 | HUDSPETH | 4705 | JAMAICA | 2623 | KILBURN |
| 1710 | HUDSPETH | 1323 | JEFFERSON, E. | 2639 | KILBURN |
| 2003 | HUDSPETH | 2401 | JEFFRIES | 2836 | KILBURN |
| 2000 | | _ (0) | | | a 1997 - Tana ang ang ang ang ang ang ang ang ang |

| 4833 | KILDARE | 2719 | LAWRENCE | 2310 | MACON |
|------|---------------|------|---------------|------|---------------|
| 4914 | KILDARE | 2806 | LE CLERC | 2310 | MACON |
| 4926 | KILDARE | 2810 | LE CLERC | 2337 | MACON |
| 4943 | KILDARE | 2818 | LE CLERC | 2338 | MACON |
| 1507 | KINGSLEY | 2822 | LE CLERC | 2338 | MACON |
| 1511 | KINGSLEY | 1905 | LEACREST | 2451 | MACON |
| 2522 | KINGSTON | 2000 | LEACREST | 2455 | MACON |
| 1610 | KINMORE | 6610 | LEANA | 2459 | MACON |
| 1632 | KINMORE | 1846 | LEATH | 2518 | MACON |
| 2517 | KIRKLEY | 1847 | LEATH | 2637 | MACON |
| 7919 | KISKA | 2003 | LEATH | 2641 | MACON |
| 4310 | KOLLOCH | 2006 | LEATH | 2702 | MACON |
| 2517 | KOOL | 2034 | LEATH | 2718 | MACON |
| 2631 | KOOL | 2046 | LEATH | 2731 | MACON |
| 1826 | KRAFT | 2050 | LEATH | 2732 | MACON |
| 1834 | KRAFT | 2605 | LEDBETTER | 2807 | MACON |
| 1842 | KRAFT | 4502 | LELAND | 2810 | MACON |
| 1933 | KRAFT | 4506 | LELAND | 2826 | MACON |
| 1938 | KRAFT | 4911 | LELAND | 2833 | MACON |
| 2031 | KRAFT | 4918 | LELAND | 2835 | MACON |
| 318 | KRAMER | 1610 | LIFE | 2837 | MACON |
| 322 | KRAMER | 1619 | LIFE | 5007 | MALCOLM X |
| | KYNARD | 1923 | LIFE | 5023 | MALCOLM X |
| 3819 | | 1925 | LIFE | 5023 | MALCOLM X, S. |
| 3432 | | 1941 | LIFE | | |
| 2403 | LAGOW | 1949 | LIFE | 5041 | MALCOLM X, S. |
| 2628 | | | | 3122 | MALLORY |
| 421 | | 1967 | | 3429 | MALLORY |
| 826 | | 5002 | | 2319 | MARBURG |
| 2118 | | 5006 | | 2524 | MARBURG |
| 421 | LANCASTER, N. | 4702 | LINDSLEY | 2539 | MARBURG |
| 601 | LANCASTER, N. | 4718 | LINDSLEY | 2706 | MARBURG |
| 609 | LANCASTER, N. | 2820 | LINFIELD | 2735 | MARBURG |
| 618 | LANCASTER, N. | 2210 | LOCUST | 3010 | MARBURG |
| 4220 | LANDRUM | 2214 | LOCUST | 3010 | MARBURG |
| 4301 | LANDRUM | 2214 | LOCUST | 2618 | MARDER |
| 4309 | LANDRUM | 2226 | LOCUST | 1242 | MARFA |
| 4317 | LANDRUM | 1203 | LOUISIANA, E. | 1247 | MARFA |
| 2626 | LAPSLEY | 1226 | LOUISIANA, E. | 1313 | MARFA |
| 3513 | LATIMER | 1415 | LOUISIANA, E. | 1415 | MARFA |
| 3922 | LATIMER | 1423 | LOUISIANA E. | 1419 | MARFA |
| 2218 | LAWRENCE | 1426 | LOUISIANA, E. | 1503 | MARFA |
| 2227 | LAWRENCE | 2334 | LOWERY | 1530 | MARFA |
| 2227 | LAWRENCE | 2509 | LOWERY | 1531 | MARFA |
| 2318 | LAWRENCE | 2510 | LOWERY | 1610 | MARFA |
| 2410 | LAWRENCE | 4535 | LUZON | 1634 | MARFA |
| 2446 | LAWRENCE | 4611 | LUZON | 1642 | MARFA |
| 2454 | LAWRENCE | 1325 | LYNN HAVEN | 2134 | MARFA |
| 2503 | LAWRENCE | 1410 | LYNN HAVEN | 2603 | MARJORIE |
| 2530 | LAWRENCE | 2441 | LYOLA | 2736 | MARJORIE |
| 2700 | LAWRENCE | 2225 | MACON | 2747 | MARJORIE |
| 2710 | LAWRENCE | 2254 | MACON | 2747 | MARJORIE |
| | | | | | |

| | | | | Internet and | the second se |
|--------------|-----------------|------|------------------|--------------|---|
| 2981 | MARJORIE | 1410 | MCKENZIE | 2728 | MITCHELL |
| 507 | MARLBOROUGH, S. | 1414 | MCKENZIE | 2211 | MOFFATT |
| 5006 | MARNE | 2816 | MEADOW | 2226 | MOFFATT |
| 5012 | MARNE | 2820 | MEADOW | 2230 | MOFFATT |
| 5021 | MARNE | 3604 | MEADOW | 2303 | MOFFATT |
| 5027 | MARNE | 3622 | MEADOW | 2322 | MOFFATT |
| 5034 | MARNE | 3624 | MEADOW | 2410 | MOFFATT |
| 5039 | MARNE | 4921 | MEADOW VIEW | 2427 | MOFFATT |
| 5102 | MARNE | 1610 | MENTOR | 1403 | MONTAGUE |
| 3709 | MARSHALL | 1610 | MENTOR | 2017 | MONTCLAIR N. |
| 3919 | MARSHALL | 1734 | MENTOR | 4018 | MONTIE |
| 4002 | MARSHALL | 2405 | MERLIN | 4022 | MONTIE |
| 4103 | MARSHALL | 2418 | MERLIN | 4311 | MONTIE |
| 4302 | MARSHALL | 2510 | MERLIN | 329 | MOORE |
| 4302 | MARSHALL | 2514 | MERLIN | 333 | MOORE |
| 4334 | MARSHALL | 2518 | MERLIN | 406 | MOORE |
| 4335 | MARSHALL | 2237 | METROPOLITAN | 410 | MOORE |
| 4338 | MARSHALL | 2240 | METROPOLITAN | 413 | MOORE |
| 4136 | MART | 3142 | METROPOLITAN | 501 | MOORE |
| 1704 | MARY ELLEN | 3614 | METROPOLITAN | 503 | MOORE |
| 3921 | MARYLAND | 3615 | METROPOLITAN | 523 | MOORE |
| 4030 | MARYLAND | 3622 | METROPOLITAN | 603 | MOORE |
| 4250 | MARYLAND | 3715 | METROPOLITAN | 612 | MOORE |
| 1407 | MAYWOOD | 3715 | METROPOLITAN | 613 | MOORE |
| 1610 | MAYWOOD | 3803 | METROPOLITAN | 614 | MOORE |
| 1715 | MCBROOM | 3803 | METROPOLITAN | 734 | MOORE |
| 1729 | MCBROOM | 3905 | METROPOLITAN | 743 | MOORE |
| 1835 | MCBROOM | 4000 | METROPOLITAN | 1722 | MORRELL |
| 1838 | MCBROOM | 4011 | METROPOLITAN | 1726 | MORRELL |
| 1930 | MCBROOM | 4106 | METROPOLITAN | 1506 | MORRIS |
| 1934 | MCBROOM | 4223 | METROPOLITAN | 1512 | MORRIS |
| 1948 | MCBROOM | 4415 | METROPOLITAN | 1710 | MORRIS |
| 1946 | MCBROOM | 4422 | METROPOLITAN | 1714 | MORRIS |
| 2015 | MCBROOM | 4427 | METROPOLITAN | 1838 | MORRIS |
| 2015 | MCBROOM | 4515 | METROPOLITAN | 1847 | MORRIS |
| | MCBROOM | 4517 | METROPOLITAN | 1901 | MORRIS |
| 2017 2022 | MCBROOM | 4523 | METROPOLITAN | 1912 | MORRIS |
| | MCBROOM | 4606 | METROPOLITAN | 1912 | MORRIS |
| 2027 | | 4618 | METROPOLITAN | 2020 | MORRIS |
| 2028 | MCBROOM | | MEYERS | 2020 | MORRIS |
| 3430 | MCBROOM | 2414 | | | MORRIS |
| 3431 | MCBROOM | 2422 | MEYERS MEYERS | 3420 | |
| 3615 | MCBROOM | 2423 | MEYERS | 3606 | MORRIS |
| 3618 | MCBROOM | 2505 | MEYERS | 3610 | MORRIS |
| 3630 | MCBROOM | 2506 | MEYERS | 3701 | MORRIS |
| 3723 | MCBROOM | 2509 | MEYERS | 3741 | MORRIS |
| 3723 | MCBROOM | 2522 | | 4731 | MORRIS |
| 3723 | MCBROOM | 2602 | MEYERS MEYERS | 4853 | MORRIS |
| 3724 | MCBROOM | 2612 | | 1809 | MUNCIE |
| 3734 | MCBROOM | 2641 | MEYERS | 1922 | MUNCIE |
| 1210 | MCKENZIE | 3523 | MEYERS | 1923 | |
| 1304 | MCKENZIE | 1643 | MISSOURI E. | 5814 | MUNICIPAL |
| | | | | | |

| 5902 | MUNICIPAL | 1539 | E OHIO | 9999 | PARSONS |
|------|-----------|------|-----------|------|--------------|
| 5908 | MUNICIPAL | 1547 | E OHIO | 2708 | PARSONS |
| 5914 | MUNICIPAL | 3708 | OPAL | 3333 | PARVIA |
| 6205 | MUNICIPAL | 3710 | OPAL | 1812 | PEABODY |
| 6207 | MUNICIPAL | 3714 | OPAL | 1307 | PEABODY |
| 6212 | MUNICIPAL | 3723 | OPAL | 1313 | PEABODY |
| 6307 | MUNICIPAL | 3801 | OPAL | 1325 | PEABODY |
| 6310 | MUNICIPAL | 3810 | OPAL | 1404 | PEABODY |
| 4316 | MYRTLE | 3816 | OPAL | 1709 | PEABODY |
| 6318 | MYRTLE | 3822 | OPAL | 2300 | PEABODY |
| 2446 | NAOMA | 3831 | OPAL | 2408 | PEABODY |
| 3116 | NAVARO | 4117 | OPAL | 2413 | PEABODY |
| 3226 | NAVARO | 4207 | OPAL | 2525 | PEABODY |
| 3226 | NAVARO | 4214 | OPAL | 2529 | PEABODY |
| 3234 | NAVARO | 4243 | OPAL | 1637 | PEAR |
| | | | | 1713 | PEAR |
| 3406 | NAVARO | 4507 | N OTTAWA | | |
| 731 | NEOMI | 1623 | OVERTON | 400 | PECAN |
| 1 | NO NAME | 2307 | OVERTON | 410 | PECAN |
| 531 | NOMAS | 2730 | OVERTON | 411 | PECAN |
| 1418 | NOMAS | 2835 | OVERTON | 413 | PECAN |
| 1710 | NOMAS | 3418 | OVERTON | 416 | PECAN |
| 1714 | NOMAS | 1418 | OWEGA | 606 | PEMBERTON |
| 1730 | NOMAS | 1442 | OWEGA | 3602 | PENELOPE |
| 1816 | NOMAS | 1510 | OWEGA | 3627 | PENELOPE |
| 1970 | NOMAS | 4617 | OWENWOOD | 3631 | PENELOPE |
| 2010 | NOMAS | 4705 | OWENWOOD | 3718 | PENELOPE |
| 2014 | NOMAS | 4818 | OWENWOOD | 3815 | PENELOPE |
| 2021 | NOMAS | 4822 | OWENWOOD | 3819 | PENELOPE |
| 3316 | NOMAS | 1414 | PADGITT | 3922 | PENELOPE |
| 3321 | NOMAS | 1534 | PADGITT | 4337 | PENELOPE |
| 3321 | NOMAS | 3612 | PALACIOS | 1308 | PENNSYLVANIA |
| 3324 | NOMAS | 3719 | PALACIOS | 1313 | PENNSYLVANIA |
| 3431 | NOMAS | 4003 | PALACIOS | 1317 | PENNSYLVANIA |
| 3528 | NOMAS | 2652 | PALL MALL | 1317 | PENNSYLVANIA |
| 3529 | NOMAS | 2656 | PALL MALL | 1325 | PENNSYLVANIA |
| 3715 | NOMAS | 2719 | PALL MALL | 2710 | PENNSYLVANIA |
| 3718 | NOMAS | 2723 | PALL MALL | 2722 | PENNSYLVANIA |
| 4711 | NOME | 2723 | PARK ROW | 2812 | PENNSYLVANIA |
| 4711 | NOME | 2723 | PARNELL | 2822 | PENNSYLVANIA |
| | | 2708 | PARNELL | | |
| 4748 | NOME | | PARNELL | 2836 | PENNSYLVANIA |
| 4836 | NOME | 2724 | | 3105 | PENNSYLVANIA |
| 4843 | NOME | 2820 | | 4508 | PHILIP |
| 1326 | OAKLEY | 3510 | PARNELL | 4515 | PHILIP |
| 1330 | OAKLEY | 4831 | PARRY | 4523 | PHILIP |
| 1406 | OAKLEY | 4907 | PARRY | 4530 | PHILIP |
| 3021 | OBENCHAIN | 4910 | PARRY | 4531 | PHILIP |
| 3713 | ODESSA | 2611 | PARSONS | 4603 | PHILIP |
| 3719 | ODESSA | 2703 | PARSONS | 4717 | PHILIP |
| 4103 | ODESSA | 2712 | PARSONS | 4911 | PHILIP |
| 4142 | ODESSA | 2715 | PARSONS | 5119 | PHILIP |
| 1242 | OHIO E. | 2723 | PARSONS | 1617 | PINE |
| | | | | | |

| 2233 | PINE | 3525 | PUEBLO | 2918 | ROCHESTER |
|------|------------|------|-----------|------|-----------|
| 2522 | PINE | 3623 | PUEBLO | 2932 | ROCHESTER |
| 3218 | PINE | 3626 | PUEBLO | 3000 | ROCHESTER |
| 3335 | PINE | 4727 | PUEBLO | 3002 | ROCHESTER |
| 3335 | PINE | 3112 | PUGET | 3006 | ROCHESTER |
| 3635 | PINE | 3116 | PUGET | 3014 | ROCHESTER |
| 3642 | PINE | 3118 | PUGET | 612 | ROCKWOOD |
| 3714 | PINE | 3535 | PUGET | 709 | ROCKWOOD |
| 3714 | PINE | 4011 | PUGET | 713 | ROCKWOOD |
| 3802 | PINE | 4802 | RAMONA | 717 | ROCKWOOD |
| 3802 | PINE | 2453 | RANDOLPH | 725 | ROCKWOOD |
| 3817 | PINE | 2519 | RANDOLPH | 2715 | ROGERS |
| 3902 | PINE | 2531 | RANDOLPH | 2719 | ROGERS |
| 3906 | PINE | 2551 | RANDOLPH | 2731 | ROGERS |
| 4002 | PINE | 4016 | RANGER | 5120 | ROSINE |
| 4010 | PINE | 563 | RAYNELL | 5132 | ROSINE |
| 5918 | PLUM DALE | 607 | RAYNELL | 1423 | ROWAN |
| 6043 | PLUM DALE | 650 | RAYNELL | 1448 | ROWAN |
| 6047 | PLUM DALE | 2835 | REED | 1520 | ROWAN |
| 4116 | PLUTO | 2923 | REED | 1530 | ROWAN |
| 3915 | POLLY | 3014 | REED | 3709 | RUSKIN |
| 3919 | POLLY | 3018 | REED | 3314 | RUTLEDGE |
| 3927 | POLLY | 3022 | REED | 3315 | RUTLEDGE |
| 3425 | PONDROM | 3215 | REED | 3323 | RUTLEDGE |
| | POPLAR | 3215 | REED | 3122 | RUTZ |
| 1619 | | 3220 | REED | 3524 | RUTZ |
| 1717 | POPLAR | | | 2515 | SAMOA |
| 1610 | PRESIDIO | 3231 | REED | 2517 | SAMOA |
| 1651 | PRESIDIO | 3327 | REED | 2519 | SAMOA |
| 2759 | PROSPERITY | 3335 | REED | | SANTA FE |
| 2771 | PROSPERITY | 3600 | REESE | 5424 | |
| 2802 | PROSPERITY | 3706 | REESE | 4807 | SAPPHIRE |
| 3022 | PROSPERITY | 1403 | RENNER | 4811 | SAPPHIRE |
| 3706 | PROSPERITY | 1505 | RENNER | 2203 | SCOTLAND |
| 3710 | PROSPERITY | 2906 | REYNOLDS | 2211 | SCOTLAND |
| 1403 | PUEBLO | 3006 | REYNOLDS | 2410 | SCOTLAND |
| 1403 | PUEBLO | 730 | RIDGE | 2775 | SCOTLAND |
| 1414 | PUEBLO | 1221 | RING | 2341 | SCOTT |
| 1414 | PUEBLO | 2640 | RIPPLE | 2343 | SCOTT |
| 1515 | PUEBLO | 3501 | ROBERTS | 2930 | SEATON |
| 1515 | PUEBLO | 3516 | ROBERTS | 1331 | SELKIRK |
| 1720 | PUEBLO | 3927 | ROBERTS | 1702 | SHAW |
| 1726 | PUEBLO | 4003 | ROBERTS | 1707 | SHAW |
| 1815 | PUEBLO | 4006 | ROBERTS | 1811 | SHAW |
| 1818 | PUEBLO | 4010 | ROBERTS | 1818 | SHAW |
| 1822 | PUEBLO | 4014 | ROBERTS | 1826 | SHAW |
| 1903 | PUEBLO | 2617 | ROCHESTER | 1917 | SHAW |
| 1947 | PUEBLO | 2803 | ROCHESTER | 1927 | SHAW |
| 1973 | PUEBLO | 2815 | ROCHESTER | 1940 | SHAW |
| 2024 | PUEBLO | 2827 | ROCHESTER | 1942 | SHAW |
| 3423 | PUEBLO | 2910 | ROCHESTER | 1943 | SHAW |
| 3521 | PUEBLO | 2915 | ROCHESTER | 1976 | SHAW |
| | | | | | |

| 0040 | 011010 | | 0.011711 | | |
|------|------------|------|---------------|------|------------|
| 2013 | SHAW | 3116 | SOUTH | 319 | STARR |
| 2020 | SHAW | 1526 | SOUTHERLAND | 1439 | STELLA |
| 2124 | SHELLHORSE | 2646 | SOUTHLAND | 1627 | STELLA |
| 2130 | SHELLHORSE | 2714 | SOUTHLAND | 2522 | STEPHENSON |
| 2140 | SHELLHORSE | 2826 | SOUTHLAND | 2529 | STEPHENSON |
| 1619 | SICILY | 441 | SPARKS | 2544 | STEPHENSON |
| 1623 | SICILY | 442 | SPARKS | 2714 | STEPHENSON |
| 1627 | SICILY | 443 | SPARKS | 1444 | STIRLING |
| 1631 | SICILY | 615 | SPARKS | 4611 | STOKES |
| 1707 | SICILY | 617 | SPARKS | 4720 | STOKES |
| 3517 | SIDNEY | 622 | SPARKS | 4723 | STOKES |
| 3521 | SIDNEY | 624 | SPARKS | 1728 | STONEMAN |
| | | 3707 | SPENCE | 1741 | STONEMAN |
| 3529 | SIDNEY | | | | |
| 3533 | SIDNEY | 3809 | SPENCE | 605 | STOREY S. |
| 3603 | SIDNEY | 3835 | SPENCE | 2450 | STOVALL |
| 3621 | SIDNEY | 3905 | SPENCE | 1035 | STRICKLAND |
| 3622 | SIDNEY | 4006 | SPENCE | 1038 | STRICKLAND |
| 1002 | SIGNET | 3303 | SPRING | 1223 | STRICKLAND |
| 1006 | SIGNET | 3304 | SPRING | 1418 | STRICKLAND |
| 2727 | SILKWOOD | 3331 | SPRING | 4915 | STROBEL |
| 2727 | SILKWOOD | 3905 | SPRING | 2427 | SUE |
| 2802 | SILKWOOD | 4304 | SPRING | 2703 | SWANSON |
| 2802 | SILKWOOD | 4326 | SPRING | 2728 | SWANSON |
| 2814 | SILKWOOD | 4334 | SPRING | 2432 | SYLVIA |
| 2819 | SILKWOOD | 4335 | SPRING | 4720 | TACOMA |
| 2820 | SILKWOOD | 2714 | SPRINGDALE | 2429 | TALCO |
| 2906 | SILKWOOD | 4603 | SPRING GARDEN | 10 | TAMA |
| 2922 | SILKWOOD | 3027 | SPRINGVIEW | 2643 | TANNER |
| 4600 | SILVER | 3103 | SPRINGVIEW | 6214 | TEAGUE |
| 4604 | SILVER | 3347 | SPRINGVIEW | 6510 | TEAGUE |
| 4604 | SILVER | 3350 | SPRINGVIEW | 3535 | TERRELL |
| 4609 | SILVER | 3360 | SPRINGVIEW | 5102 | TERRY |
| | SILVER | 3367 | SPRINGVIEW | 5420 | TERRY |
| 4612 | | | | | |
| 4631 | SILVER | 2421 | ST CLAIR | 3230 | TOPEKA |
| 4701 | SILVER | 2506 | ST CLAIR | 3234 | TOPEKA |
| 4800 | SILVER | 2521 | ST CLAIR | 1718 | TORONTO |
| 4806 | SILVER | 3814 | STANLEY SMITH | 1731 | TORONTO |
| 4812 | SILVER | 3820 | STANLEY SMITH | 1733 | TORONTO |
| 4831 | SILVER | 2344 | STARKS | 1737 | TORONTO |
| 4835 | SILVER | 2404 | STARKS | 1741 | TORONTO |
| 4838 | SILVER | 2410 | STARKS | 1804 | TORONTO |
| 2403 | SKYLARK | 2415 | STARKS | 1818 | TORONTO |
| 4002 | SOLOMAN | 2430 | STARKS | 1839 | TORONTO |
| 4006 | SOLOMAN | 2441 | STARKS | 1950 | TORONTO |
| 4102 | SOLOMAN | 2441 | STARKS | 2009 | TORONTO |
| 4013 | SONNY | 2543 | STARKS | 2009 | TORONTO |
| 3703 | SONORA | 2555 | STARKS | 2014 | TORONTO |
| 3835 | SONORA | 2559 | STARKS | 2014 | TORONTO |
| 3843 | SONORA | 2563 | STARKS | 2026 | TORONTO |
| 3934 | SONORA | 2627 | STARKS | 3332 | TORONTO |
| 3935 | SONORA | 2702 | STARKS | 3402 | TORONTO |
| 0000 | 00110101 | 2.02 | | | |

ĩ

| 3402 | TORONTO | 3810 | VANDERVOORT | 2235 | WILHURT |
|--------------|-------------|--------------|--------------|------|--------------------------|
| 3403 | TORONTO | 3917 | VANDERVOORT | 2243 | WILHURT |
| 3411 | TORONTO | 3923 | VANDERVOORT | 2247 | WILHURT |
| 3415 | TORONTO | 4635 | VERDUN | 2314 | WILHURT |
| 3423 | TORONTO | 1126 | VERMONT | 2318 | WILHURT |
| 3519 | TORONTO | 1226 | VERMONT | 2326 | WILHURT |
| 3548 | TORONTO | 1230 | VERMONT | 2410 | WILHURT |
| 3561 | TORONTO | 5029 | VETERANS | 2414 | WILHURT |
| 3618 | TORONTO | 5143 | VETERANS | 2418 | WILHURT |
| 3619 | TORONTO | 2 | VILBIG | 2535 | WILHURT |
| 3624 | TORONTO | 1730 | VILBIG | 2603 | WILHURT |
| 3628 | TORONTO | 3203 | VILBIG | 2606 | WILHURT |
| 3711 | TORONTO | 3220 | VILBIG | 2619 | WILHURT |
| 3719 | TORONTO | 3401 | VILBIG | 2635 | WILHURT |
| 3719 | TORONTO | 3502 | VILBIG | 3611 | WINNETK N. |
| 3725 | TORONTO | 3514 | VILBIG | 511 | WOODBINE |
| 7912 | TROJAN | 3540 | VILBIG | 515 | WOODBINE |
| 7928 | TROJAN | 3614 | VILBIG | 520 | WOODBINE |
| 7931 | TROJAN | 3714 | VILBIG | 530 | WOODBINE |
| 7936 | TROJAN | 3722 | VILBIG | 555 | WOODBINE |
| 7955 | TROJAN | 3721 | VINEYARD | 635 | WOODBINE |
| 7960 | TROJAN | 3806 | VINEYARD | 709 | WOODBINE |
| 2813 | TROY | 3826 | VINEYARD | 1226 | WOODIN, E. |
| 2813 | TROY | 3906 | VINEYARD | 1239 | WOODIN, E. |
| 1818 | TRUNK | 2015 | VOLGA | 1554 | WOODIN, E. |
| 1822 | TRUNK | 2013 | VOLGA | 1619 | WOODIN, E. WOODIN, E. |
| | TRUNK | 1438 | WACO | 3510 | YORK |
| 4011 4015 | TUMALO | 1430 | WACO | 3510 | YORK |
| | | | WACO | | YORK |
| 3131 | TUSKEGEE | 1727 3809 | | 3531 | |
| 2611 | | | | 3615 | YORK |
| 2619 | | 2625 | WARREN | 3618 | YORK |
| 2625 | VALENTINE | 2631 | WARREN | 3622 | YORK |
| 2722 | VALENTINE | 3004 | WARREN | 3624 | YORK |
| 2726 | VALENTINE | 5127 | WATSON | 3719 | YORK |
| 2727 | VALENTINE | 5131 | WATSON | 3807 | YORK |
| 2810 | VALENTINE | 5139 | WATSON | 4226 | YORK |
| 2813 | VALENTINE | 1338 | WAWEENOC | 4705 | ZEALAND |
| 2814 | VALENTINE | 3322 | WEISENBERGER | 4737 | ZEALAND |
| 2814 | VALENTINE | 3813 | WEISENBERGER | 4741 | ZEALAND |
| 2814 | VALENTINE | 4016 | WEISENBERGER | 4742 | ZEALAND |
| 2822 | VALENTINE | 4026 | WEISENBERGER | 4745 | ZEALAND |
| 2825 | VALENTINE | 2517 | WELLS | 4812 | ZEALAND |
| 2907 | VALENTINE | 2519 | WELLS | 4812 | ZEALAND |
| 2914 | VALENTINE | 2527 | WELLS | 4816 | ZEALAND |
| 2926 | VALENTINE | 3417 | WENDELKIN | 4820 | ZEALAND |
| 3015 | VALENTINE | 3514 | WENDELKIN | 4824 | ZEALAND |
| 3027 | VALENTINE | 3518 | WENDELKIN | | |
| 3035 | VALENTINE | 3636 | WENDELKIN | | |
| 3041 | VALENTINE | 3722 | WENDELKIN | | |
| 3720 | VANDERVOORT | 1503 | WHITAKER | | |
| 3806 | VANDERVOORT | 1538 | WHITAKER | | |
| | | | | | |