#### Memorandum



DATE 15 May 2015

- The Honorable Members of the Transportation and Trinity River Project Committee: Vonciel Jones Hill (Chair), Lee Kleinman (Vice Chair), Deputy Mayor Pro Tem Monica Alonzo, Mayor Pro Tem Tennell Atkins, Sandy Greyson, and Sheffie Kadane
- SUBJECT Special Called Transportation and Trinity River Project Committee Meeting

On Monday, 18 May, a Special Called Transportation and Trinity River Project Committee meeting will be held. Materials for the meeting are attached for your review.

Please feel free to contact me if you need additional information.

Mark McDaniel

Assistant City Manager

#### Attachment

c: Honorable Mayor and Members of the City Council A.C. Gonzalez, City Manager Warren M.S. Ernst, City Attorney Craig D. Kinton, City Auditor Rosa A. Rios, City Secretary Daniel F. Solis, Administrative Judge Ryan S. Evans, First Assistant City Manager Jill A. Jordan, P.E., Assistant City Manager Eric D. Campbell, Assistant City Manager Joey Zapata, Assistant City Manager Jeanne Chipperfield, Chief Financial Officer Sana Syed, Public Information Officer Elsa Cantu, Assistant to the City Manager – Mayor & Council



## City of Dallas Transportation and Trinity River Project Committee Special Called Meeting

18 May 2015

Gary Thomas President/Executive Director



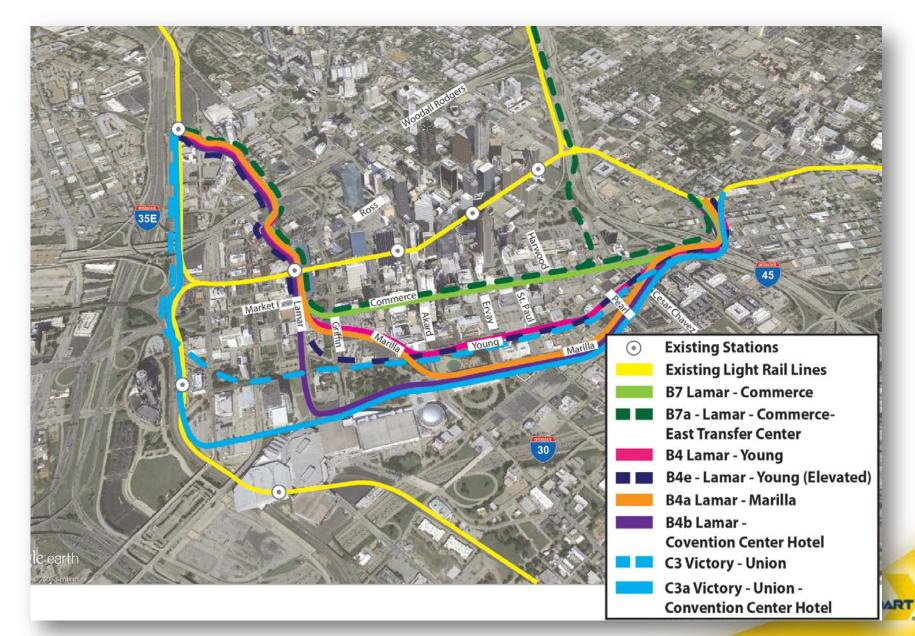
# **Discussion Items**

- D2 Alignment Three (3) Most Feasible Alignments
- DART Interface with Proposed High Speed Rail Station Locations
- Dallas Streetcar
  - Operations and Maintenance
  - Proposed Alignment
- DART 2040 Plan
  - Membership Options for Current Non-Member Cities
  - Rail Service to Addison
  - West Dallas Light Rail Line
  - Underground Station to Knox/Henderson
  - Pedestrian Access to Victory Station from Design District
- Connectivity to Inland Port

### D2 DOWNTOWN DALLAS SECOND ALIGNMENT

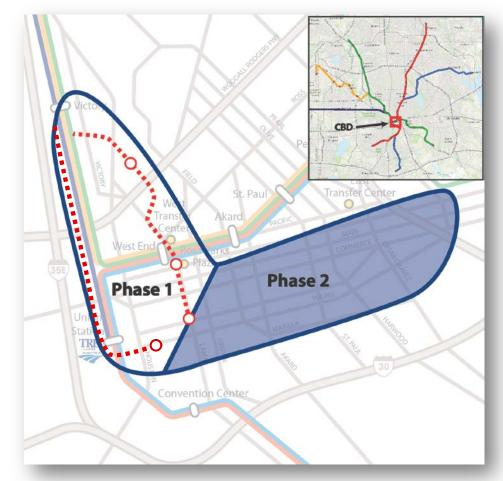


### **D2** Alternatives



## Relationship to D2 Phase 1

• Opportunity to advance D2 Phase 1 under Federal **Transit Authority** ["FTA"] Capital Investment **Program to address** capacity needs

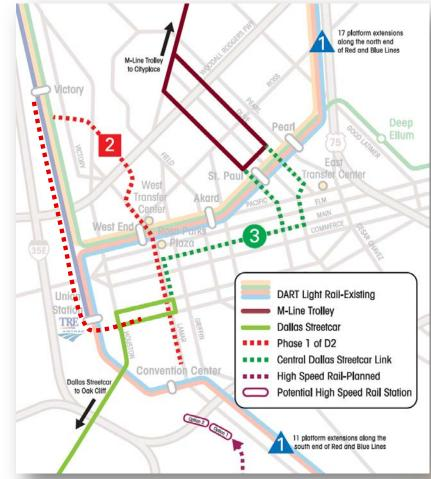


# **Program of Interrelated Projects**



### **Platform Modifications**

- 28 Light Rail Transit ["LRT"] Stations
- 2 Light Rail (Phase 1 of D2)
  - Victory Station to Union Station
- 3
- Streetcar (Central Dallas Streetcar Link):
- Omni Hotel to St. Paul LRT Station

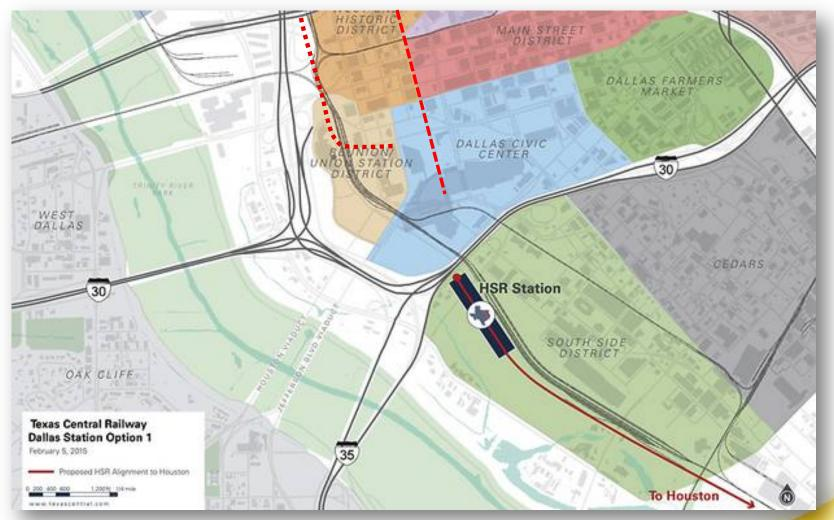


-

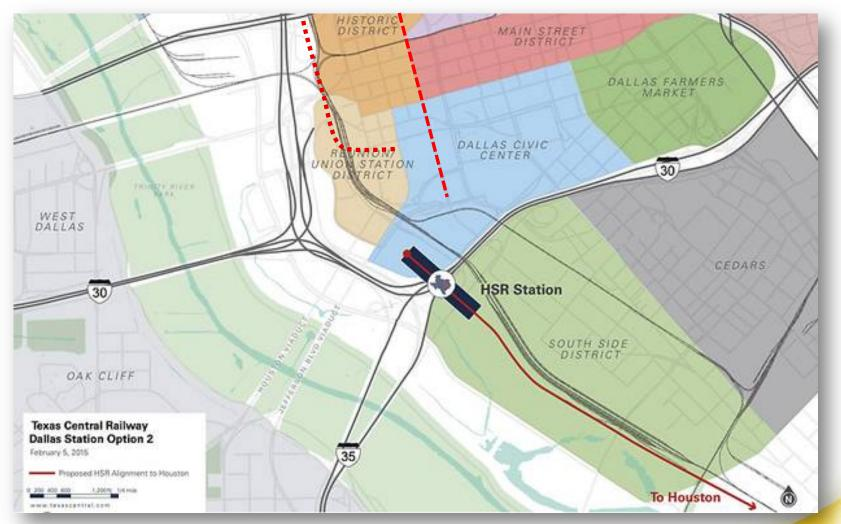
## HIGH SPEED RAIL ["HSR"]



## HSR Proposed Station Location Option 1



## HSR Proposed Station Location Option 2



-

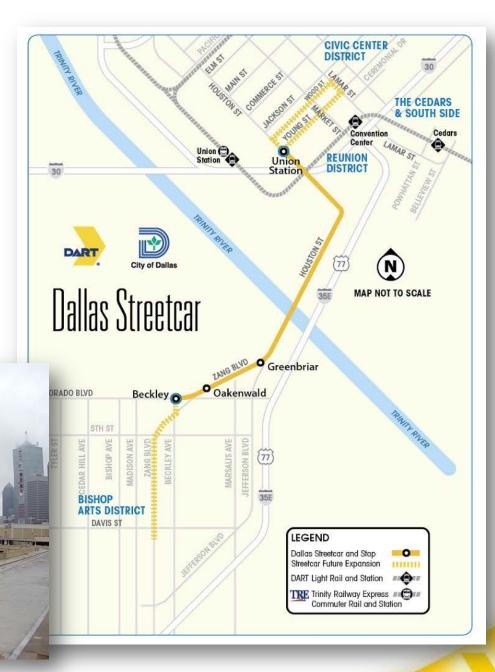
### STREETCAR

## Dallas Streetcar

TTTT

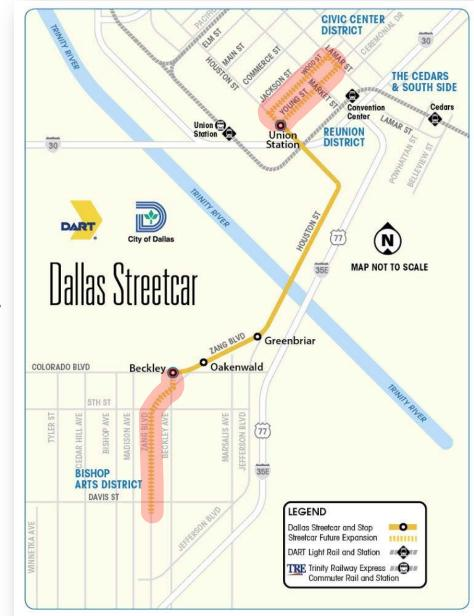
TITT

No.



## Streetcar Extensions

- Bishop Arts
  - TxDOT Categorical
    Exclusion approved
  - Construction Manager
    General Contractor
    ["CMGC"] Awarded
- Convention Center Loop
  - 10% Design
  - Option for CMGC



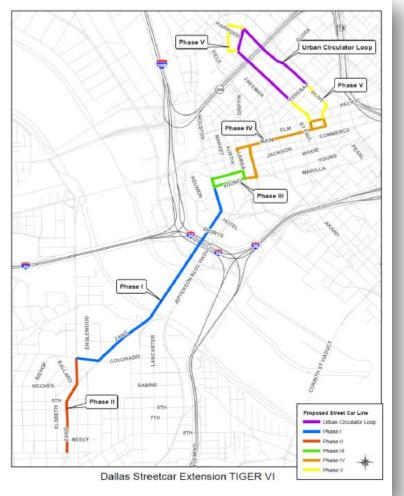
### Streetcar Alternative Analysis ["AA"] Status

- City of Dallas
  - AA Report under revision
  - Main Street Alignment recommended
    - Young Street and San Jacinto Street/Ross Avenue also considered
  - Final Report will incorporate upcoming meeting input and Locally Preferred Alternative ["LPA"] decision
- DART
  - Central Dallas Streetcar Link
    - Pending City of Dallas review and action on AA

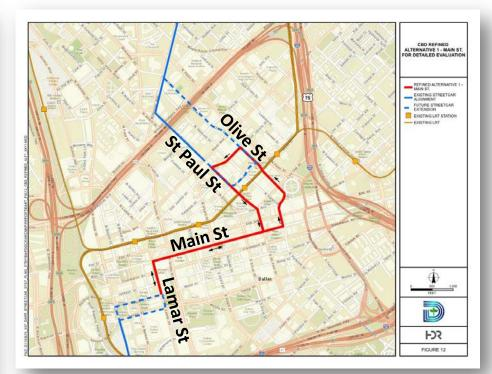


### **City Streetcar Plan**

#### City of Dallas 2014 TIGER VI Grant Application



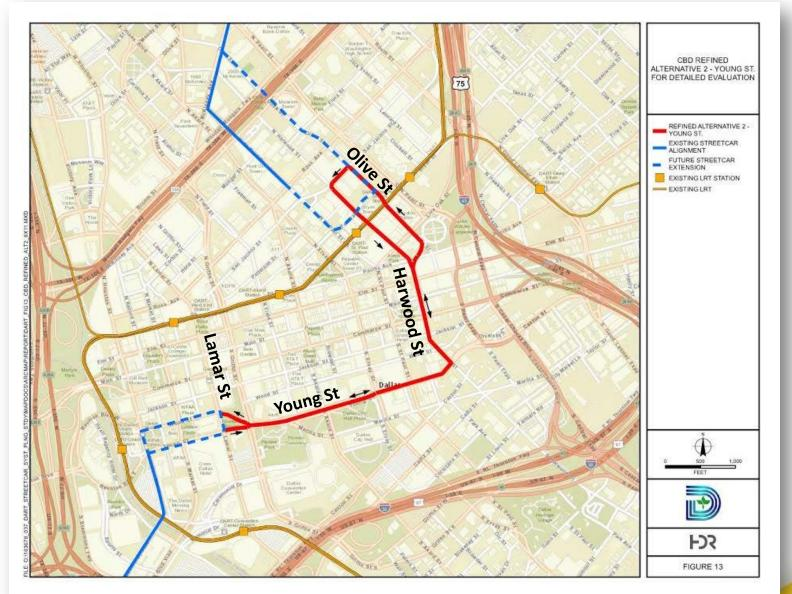
#### Central Link - LPA – Alt 1



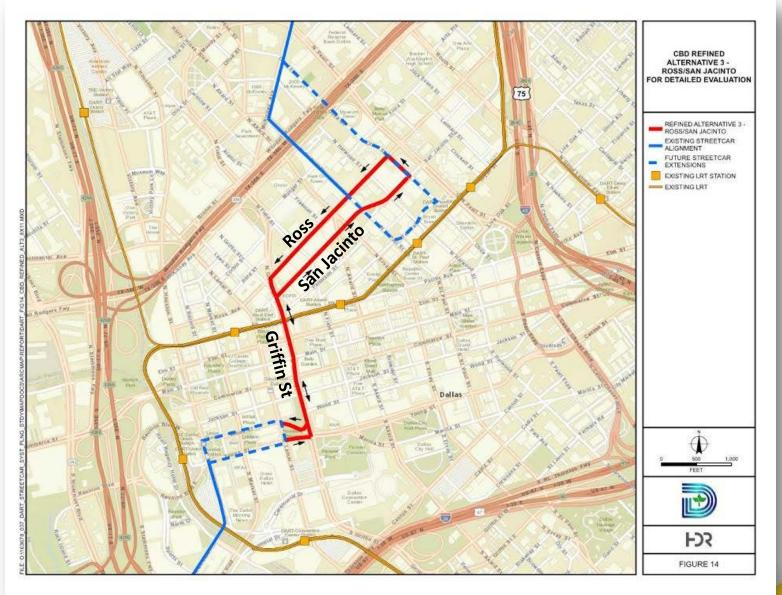
# Consideration during next phase of Project Development:

 Create turnaround on Cedar Springs Road or integrate with M-Line upgrade?

### Alternative 2 – Young Street



### Alternative 3 – San Jacinto Street/Ross Avenue



### **2040 TRANSIT SYSTEM PLAN**

## Non-Member Service Area Options

- DART Board Policy III.07
- Contracted Service
  - currently with Mesquite and Arlington
- Texas House Bill 3485
  - Allows Arlington and Grand Prairie to vote on transit with incremental sales tax support up to 1% to transit authority
- DART System Plan
  - Evaluation of Opportunities
  - Service Plan Development
  - Marketing of Plan

## Rail to Addison

- In DART Financial Plan 2035
- North Central Texas Council of Governments ["NCTCOG"] looking for funding options to move forward

- Recently met with cities

• Include Bus Rapid Transit ["BRT"] alternative that could provide earlier service delivery

### 2030 Transit System Plan







Rail Line & Station (Existing/Committed) Express Rail Rapid Rail



Bus Express Bus occoo Enhanced Bus Rapid Bus



**Managed HOV Lanes** DART Participation No DART Participation

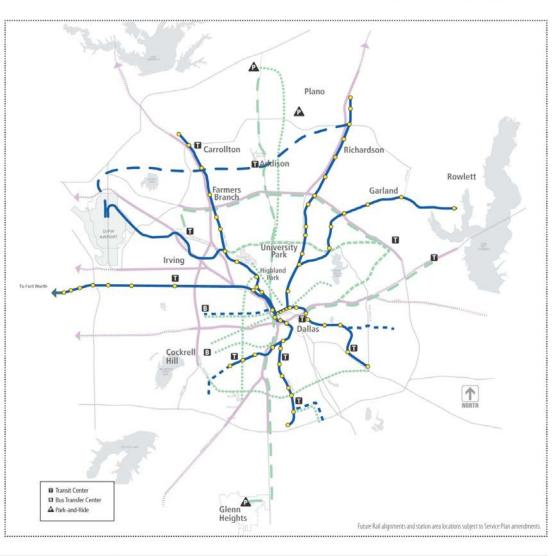


Paratransit ervice provided systemwide)



#### Systemwide Mobility Intelligent Transportation Systems Transportation System Management Travel Demand Management Safety and Security

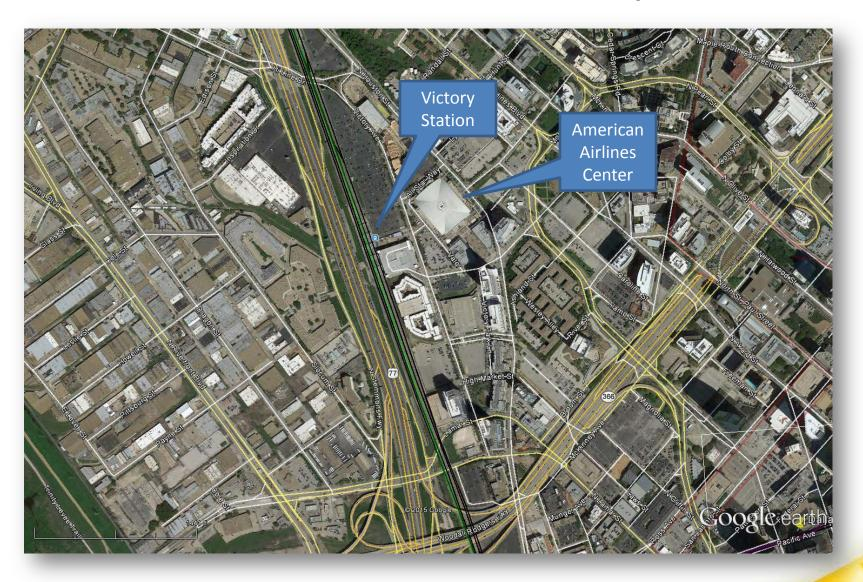
 Passenger Facilities Bicycle/Pedestrian Integration System Accessibility



## **Knox/Henderson Station**



### **Pedestrian Access to Victory Station**

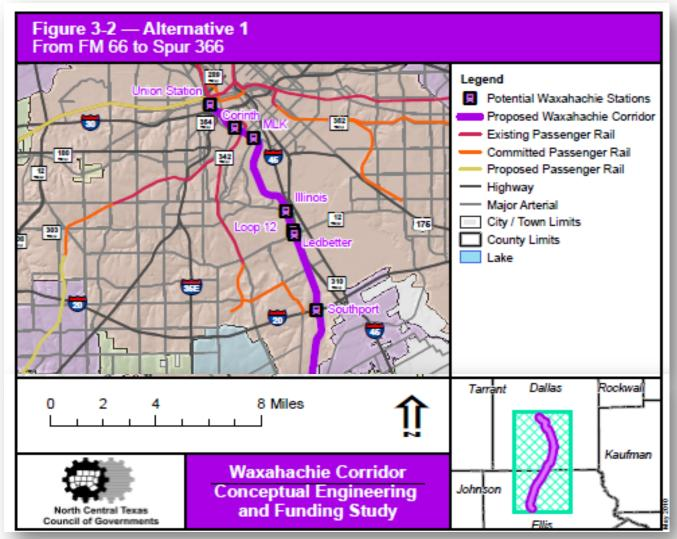


### **INLAND PORT**

## Inland Port Map 1



## Inland Port Map 2





### 214.979.1111 www.DART.org